

## **A Regional Transportation Solution**

# East Lake – NW Orange County Elected Officials Committee July 23, 2015



## **Project Description**

- \$1.6 Billion Completion of Central Florida's Beltway
- 25-mile Toll Road
- Non-Toll Road Improvements:
  - Improving SR 46 in Lake & Seminole Counties
  - Parallel Service Roads in East Lake & Seminole Counties
- **Protecting Nature:** 
  - Conservation: 3,400 Acres
  - Moving CR 46A Out of State Forest
- 10-mile Multi-use Trail (Parts of East Lake & Seminole Counties)
- First in Central Florida: All Electronic Tolling (AET)



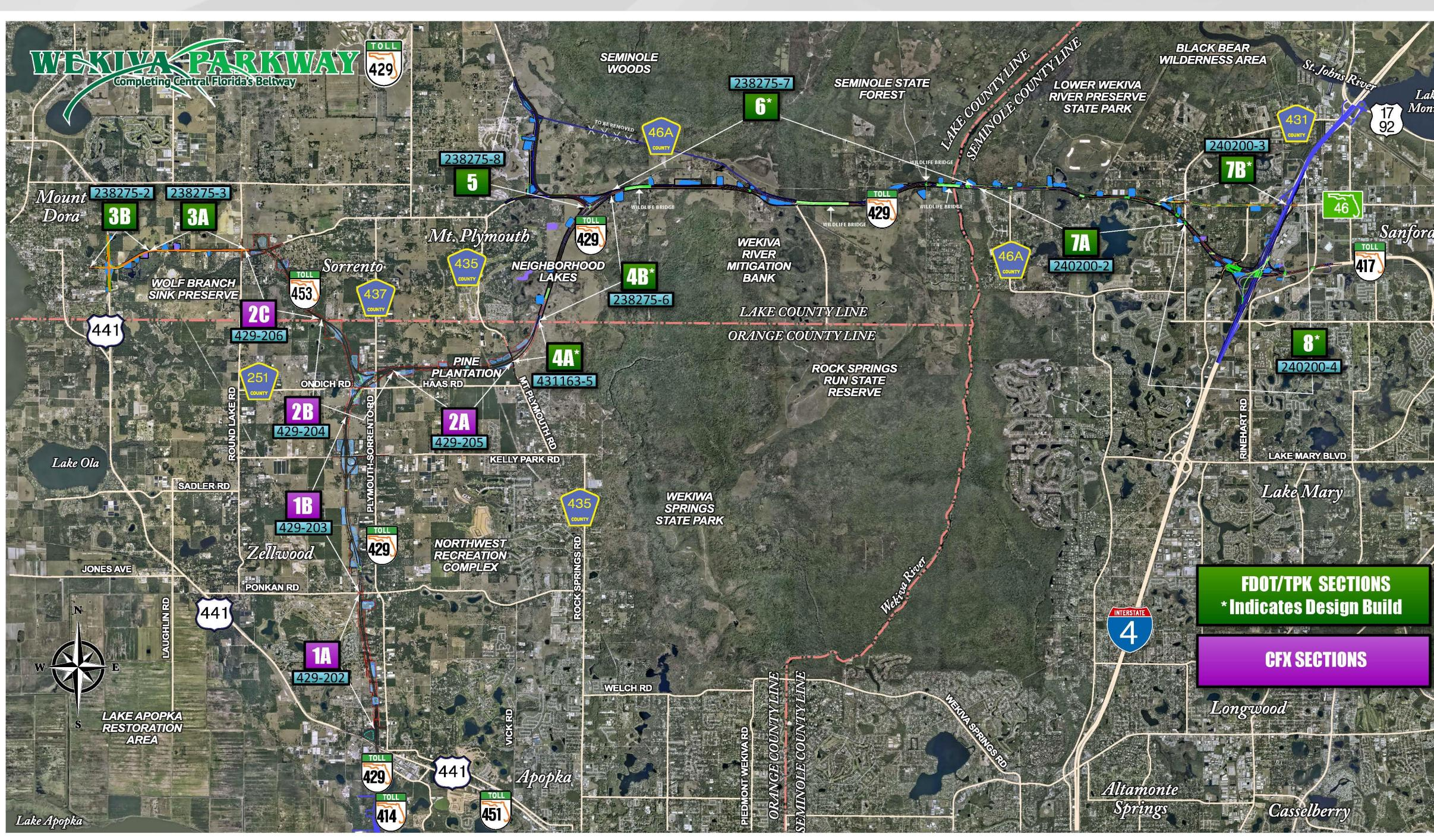
- Wildlife Bridges
- Limited Interchanges

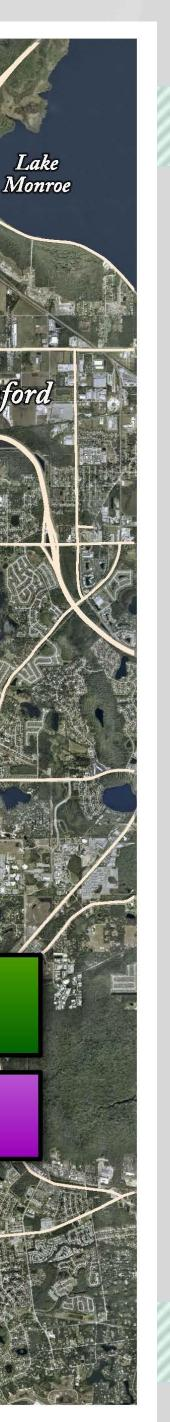
### CENTRAL FLORIDA AUTHORITY











# Central Florida Expressway Authority Sections



## CFX Sections 1A & 1B Update

### **Section 1A**

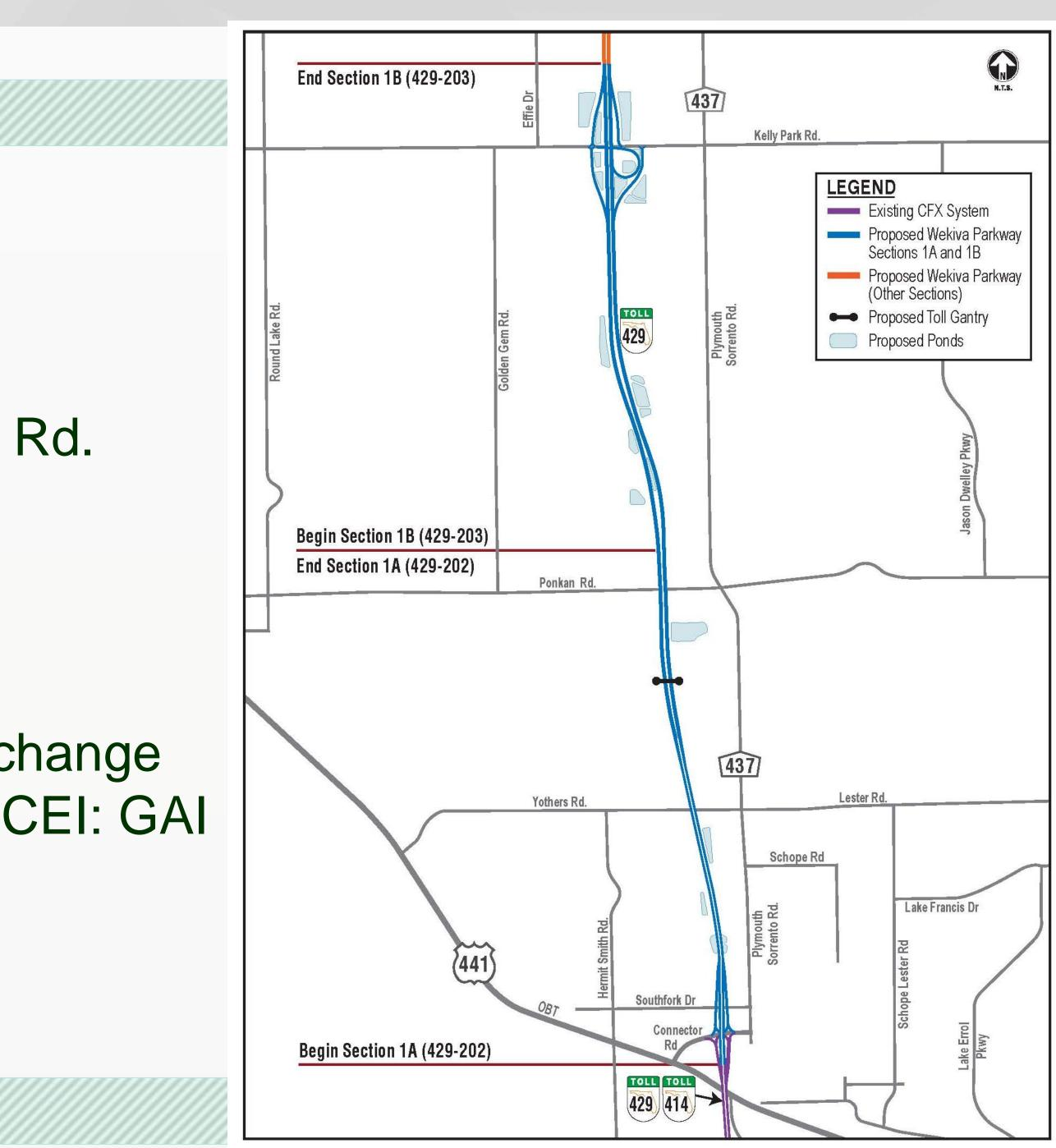
- Construction Start: June 8, 2015
- US 441 / Connector Rd. to Ponkan Rd.
- Contractor: Prince; CEI: RK&K

### **Section 1B**

- Construction Start: Aug. 3, 2015
- Ponkan Rd. to Kelly Park Rd. Interchange
- Contractor: Superior Construction; CEI: GAI

## **Completion:** Spring 2017









Crews carefully excavate and relocate gopher tortoises.

Number Relocated: 191 (July 9, 2015)



**Burrows Excavated:** 380

Completion: Aug 7









## Clearing north of the SR 429/414 Connector Road near US 441







# **Section 1A**









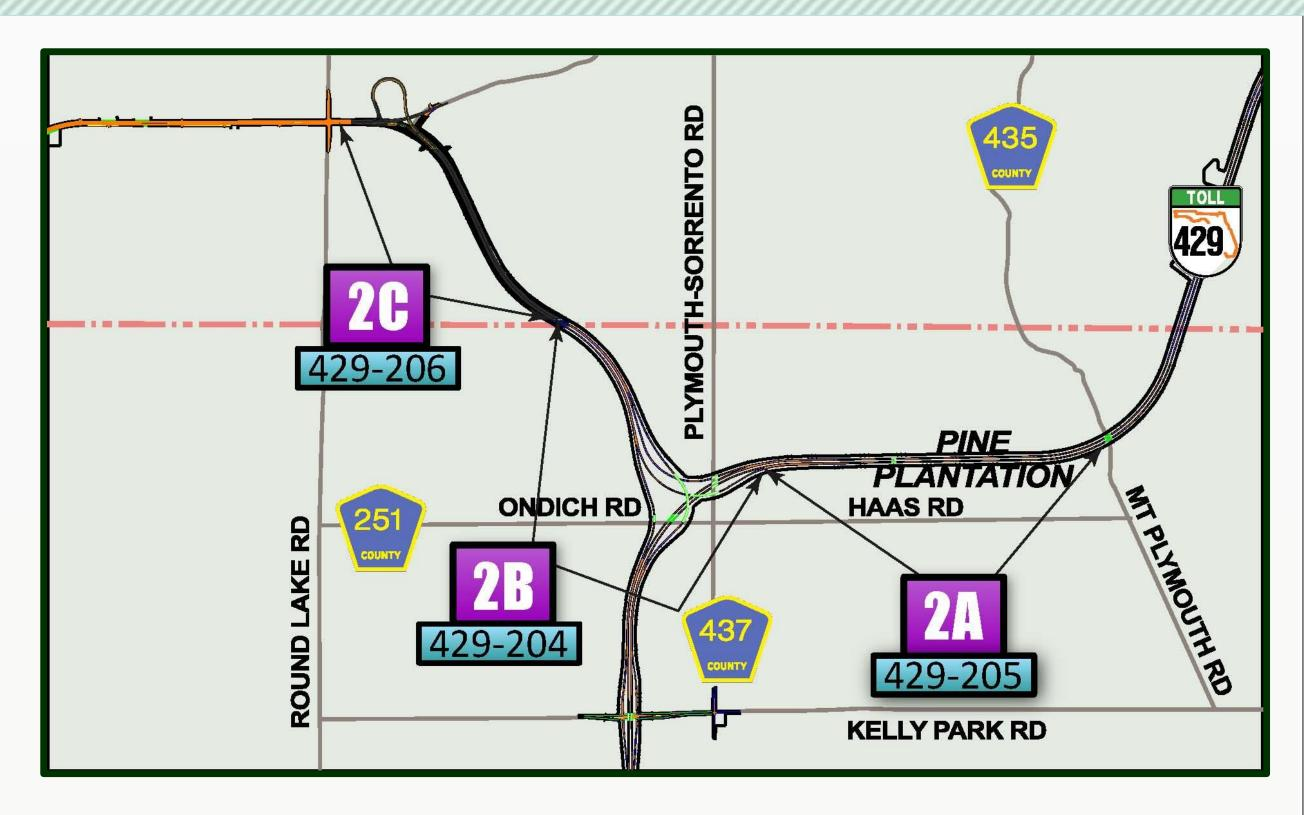
## CFX Sections 2A, 2B & 2C Update



✓ Design Complete: 2015

$\checkmark$	<ul> <li>Section 2B:</li> <li>✓ CEI Selected: A Squared</li> <li>✓ Contractor Ad: Aug. 2015</li> <li>✓ Construction Start: Jan. 1, 2016</li> </ul>
$\checkmark$	<ul> <li>Section 2C</li> <li>✓ CEI Procurement: AugSept. 2015</li> <li>✓ Contractor Ad: Dec. 2015</li> <li>✓ Construction Start: Apr. 1, 2016</li> </ul>
$\checkmark$	<ul> <li>Section 2A</li> <li>✓ CEI Procurement: AugSept. 2015</li> <li>✓ Contractor Ad: Dec. 2015</li> <li>✓ Construction Start: May 1, 2016</li> </ul>

WEKLVA PARKWAY

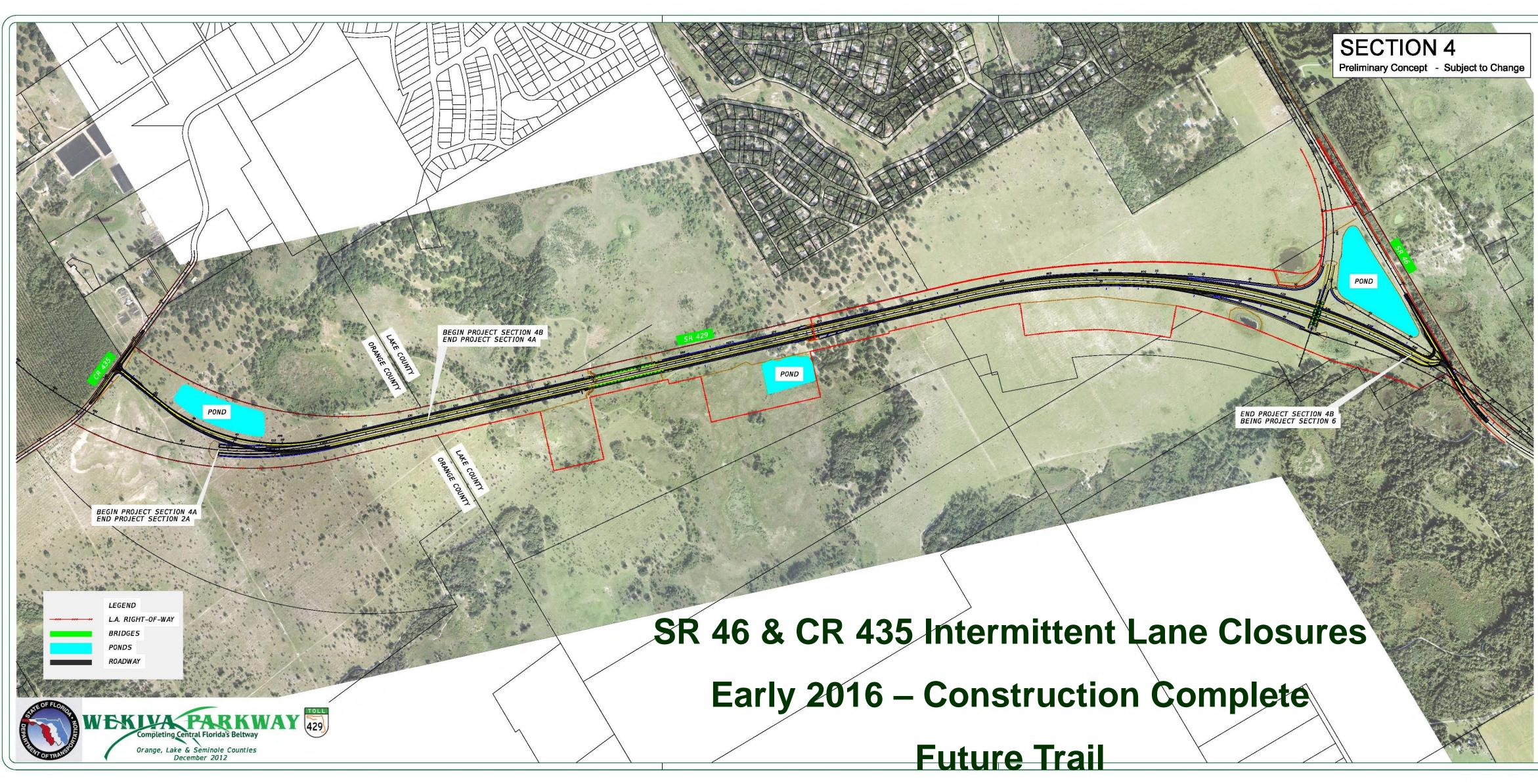



# Pre-Construction Public Meeting: September 2015





# **FDOT Sections**








## Pavement, street lights and wildlife fencing on Section 4A near CR 435 (Mt Plymouth Road)













# Work Near SR 46



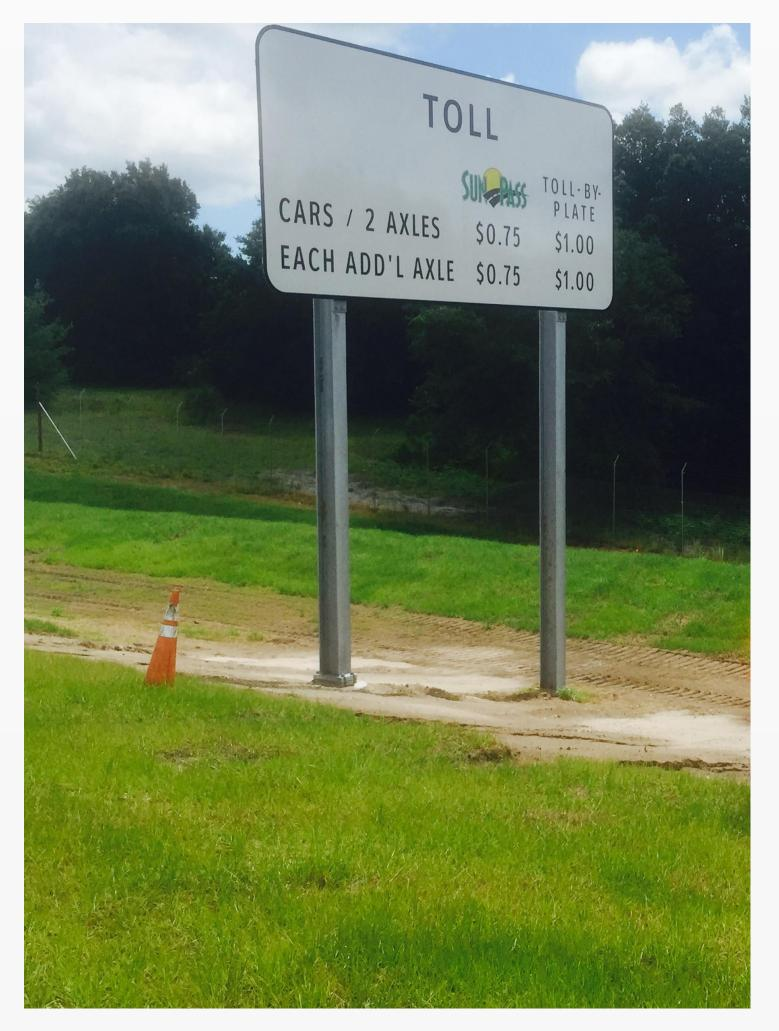






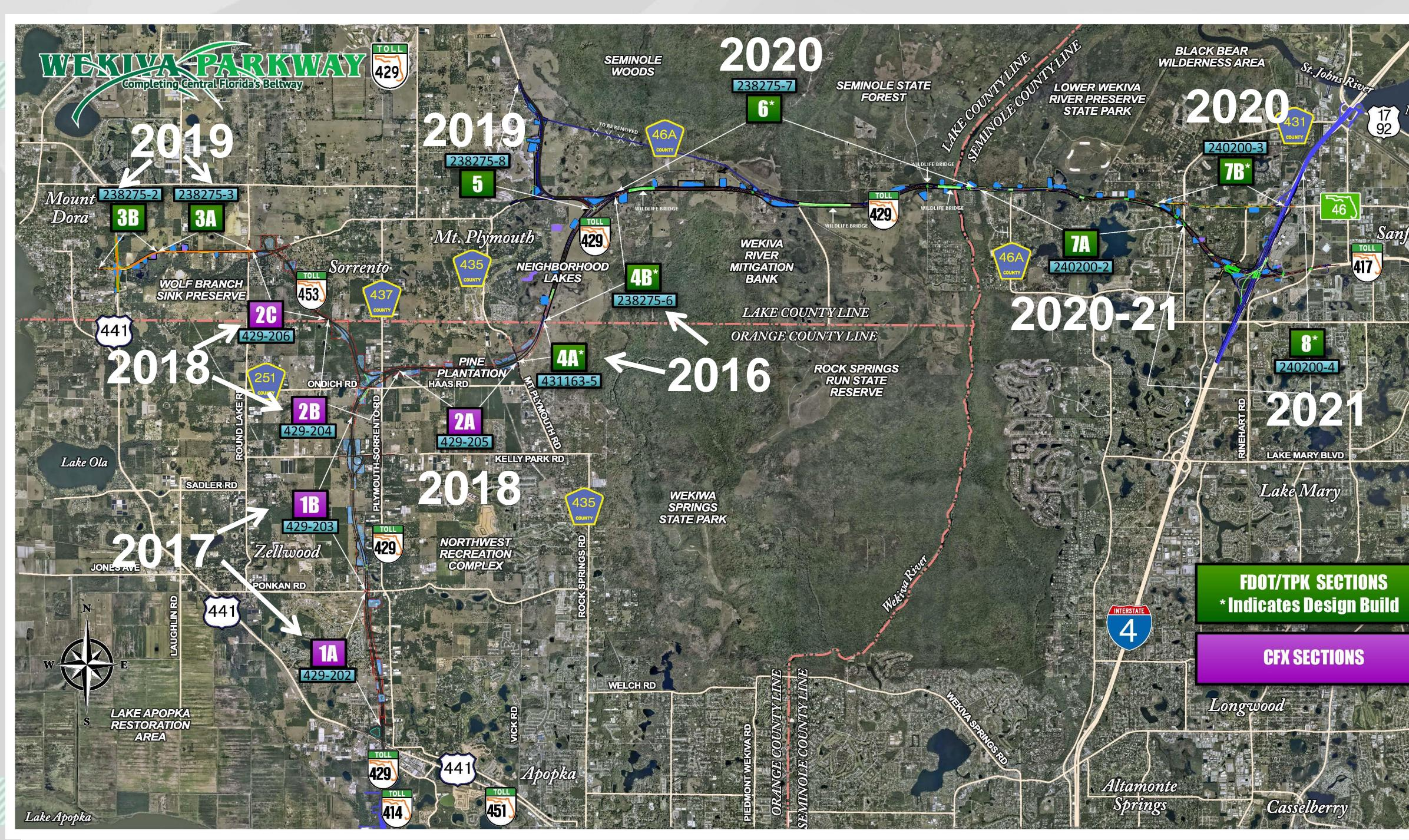


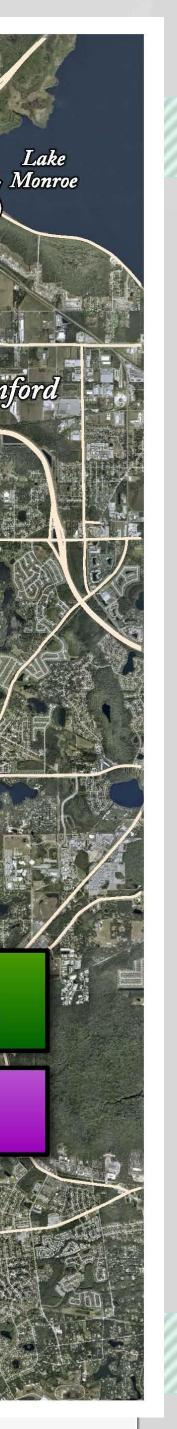












What's Next?

- Public Meetings: Section 2 Pre-Construction Sept. 24, 2015 N.O.C.I.A. Bdg., Ponkan Rd. 5:30 p.m.-7:30 p.m.
- Next CFX Section Begins Construction August 2015
- First Section (4A & 4B) Open to Traffic Early 2016

**Community Presentations** 

Website Updates: www.wekivaparkway.com









# **For More Information: Mary Brooks**

**Public Information Officer** 

C: 407-694-5505

E: Info@wekivaparkway.com

W: www.wekivaparkway.com





### NELCOME

On behalf of the Florida Department of Transportation and the Central Florida Expressivaly Sutherity (CFX), formerly the Orlando-Orange County Expressivaly Suthority, thank you for your Interest in the Weklya Parkway design and construction projects. The Weklya Parkway (State Road (29) is a cooperative effort tenvien these agencies and the Floridals Tumpike Enterprise.

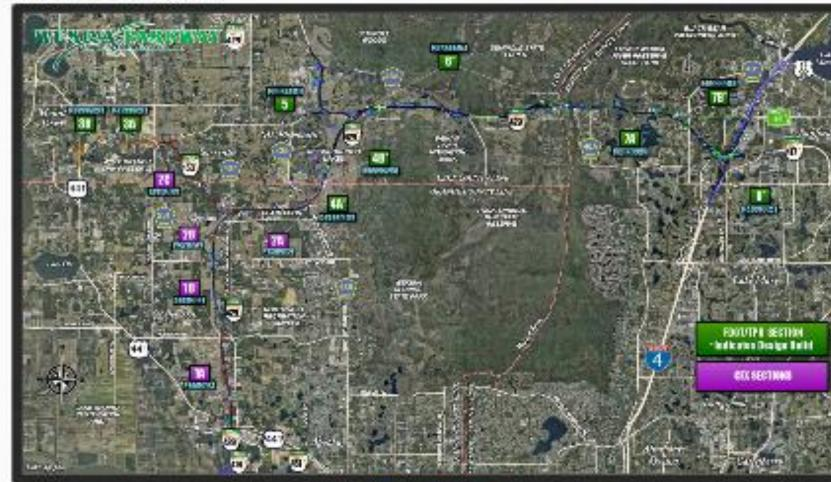
The Weikiva Parkivay (SR 428) would connect to SR 417, completing the behavior around northwest metropoliton Orlando. This estimated \$1.9 billion graject includies \$500 million of non-coll road improvements. Including:

- Widening seven (7) miles of SR 66 in Lake and Seminole Countes
   Rebuilding the US of tiSR 69 interchange in Mount Dors
   Shifting the CR 655 connection to SR 66 so wildlife can intere safely between habitats.

Citick here to view the overall Project Schedule. Please understand achedules are subject to change due to a host of variables.

MERINA PARKWAY PROJECT SECTION MAP

Click on a Section Number for Project Details



Click here to view larger map

The 25-mile tolled expression will provide travel alternatives and relieve US 441, SR 45 and other area roads of traffic congestion resulting from growth and travel between Orange, Lake and Seminole Counties.

Jurhorized in 2004 by the Weldus Parkvay and Protection Jur (Chapter 248, Part III, F.S.), this expressively has been hereided as a shiring example for transportation planning through an environmentally sensitive area. Development of the Weldus Parkvay has included setting acide more than 3,400 acres of land for conservation. The parkway also will include numerous wildlife bridges, and will be largely elevated to reduce accidents between vehicles and wildlife.

HELPFUL UNKS Central Florida Expressivaly Sutharity Florida Department of Transportation Floridate 211 SURE H-Projects FDOT Central Forida Projecto Florida's Tumples Straughts

**FOLLOWUS** 

Copylight 2012. J.F. rights reserved

Home | FDOT Sectors | CFX Sectors | Sectors by County | Project Happy | F3D | Constct Us Public nanicipation is collidied without regard to rece, color, national origin, sign, sex, religion, disability or family assue







FDOT



