

LAKE COUNTY FLORIDA

Wekiva Parkway CR 46A Alignment May 21, 2013

Presentation Prepared By The Florida Department of Transportation and The Lake County Public Works Department





 Present the Board of County Commissioners with alignment alternatives for CR 46A which will be realigned with the construction of the Wekiva Parkway.

Presentation Outline



- Background
- LSMPO Comments
- FDOT Presentation/Recommendation



Background





- In 2004, the Wekiva Parkway was authorized by the Wekiva Parkway and Protection Act (Ch. 369, Part III, F.S.)
- The PD&E study began in 2005 and was approved as a final document in May 2012 by the Federal Highway Administration.
- On March 12, 2012 at a presentation to the BCC, the FDOT agreed to revisit the alignment of CR 46A in association with the design of the Wekiva Parkway.

Previous BCC discussion



2007 Oct 23 - BCC: Approved a letter recommending the final alignment of CR46A 2010 **Oct 26 -** BCC: Agreement with OOCEA on design and construction of the Wekiva Parkway 2010 **Dec 7 - BCC:** Agreement with OOCEA/FDOT on ownership and maintenance of improvements 2012 March 12 - BCC: FDOT agrees to reevaluate the CR 46A alignment. May 21 - BCC: Presentation by FDOT on their 2013 recommended alignment for CR 46A



LSMPO Comments



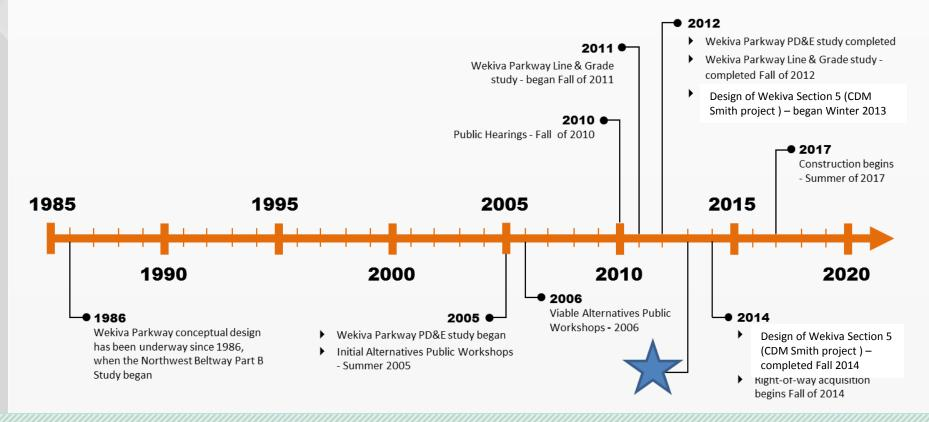
FDOT Presentation & Recommendation



CR 46A Realignment (Section 5) From North of Arundel Way to Wekiva Parkway

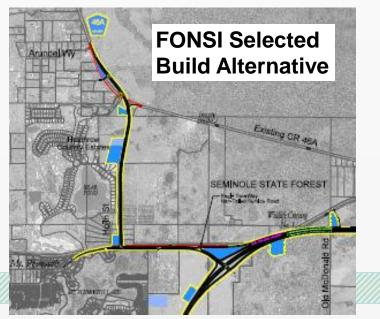
Lake County Board of County Commissioners May 21, 2013

Project History



Project History

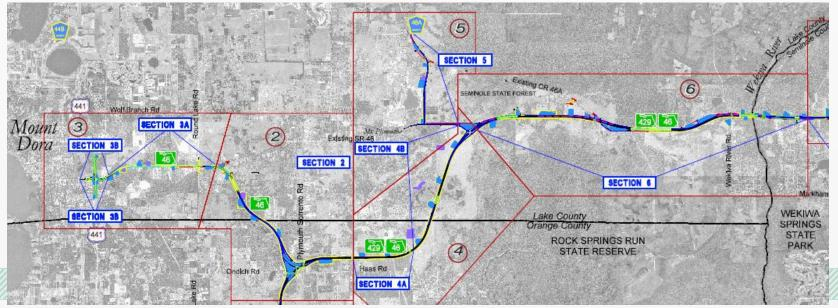
- October 2007 Lake County BOCC Approved PD&E Preferred Alternative
- January 2012 FDOT Agreed to Consider Alternative Alignments
- May 11, 2012 Approved FONSI received from FHWA
- December 2012 Design Traffic Technical Memorandum Completed
- February 4, 2013 Notice-to-Proceed for Design





Project Status – Lake County Sections

- FDOT Section 3A Design began in May 2013
- FDOT Section 3B Design to reach 30% plans in May 2013
- FDOT Section 5 Design began February 4, 2013
- FDOT Section 6 Design began April 30, 2013
- FDOT Section 4A & 4B Clearing & grubbing started in February



2-Lane Divided Typical Section Future Inside Lanes with 40-ft Median

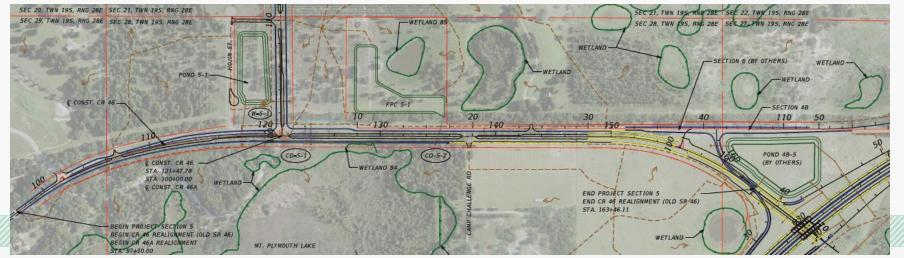


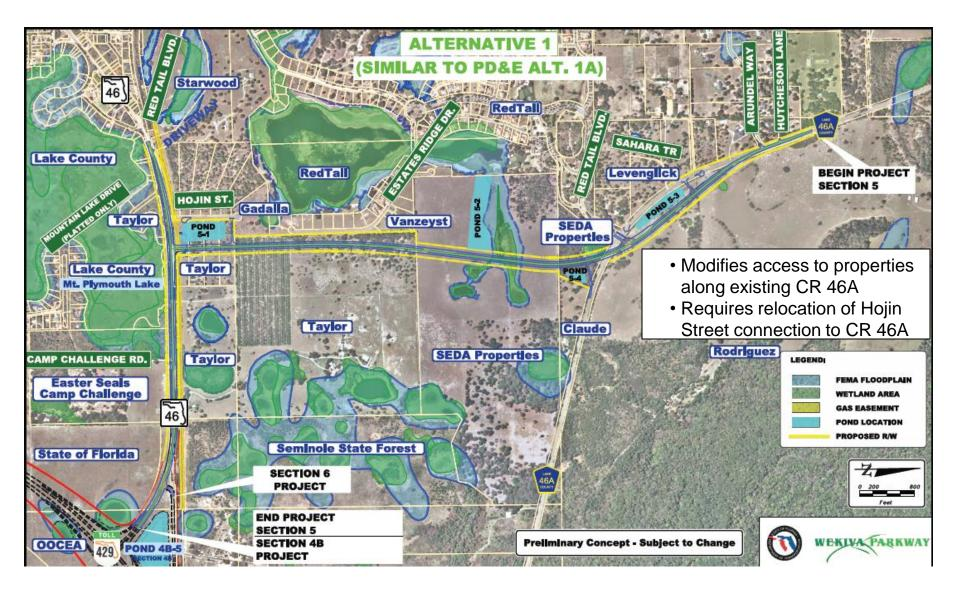
2-Lane Undivided Typical Section Future Northbound Lanes

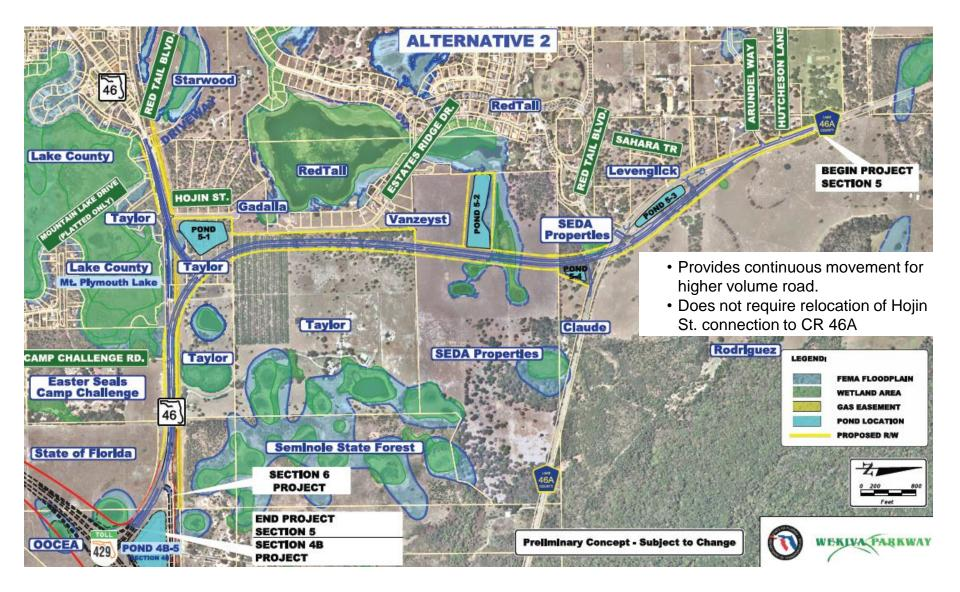


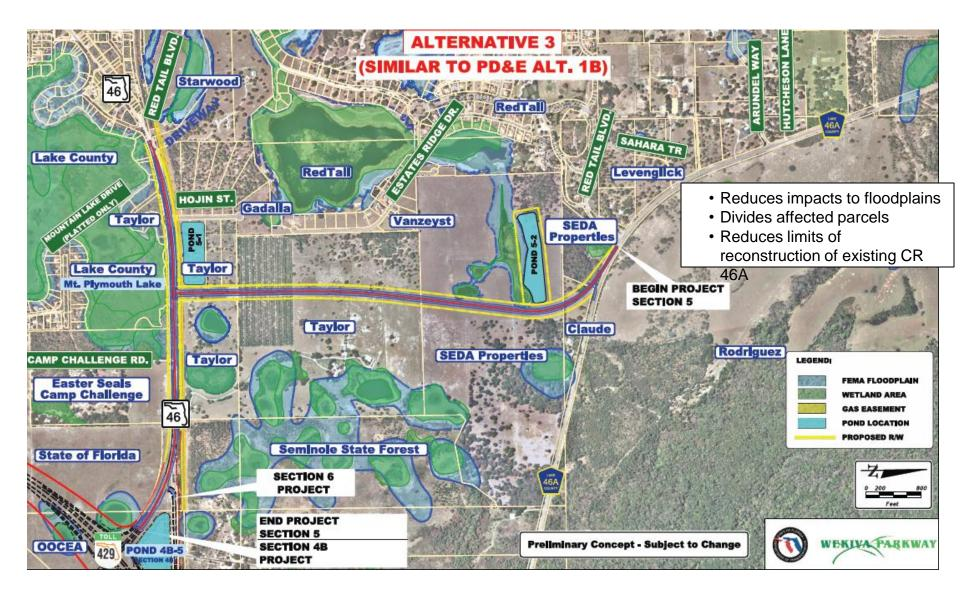
Project Description

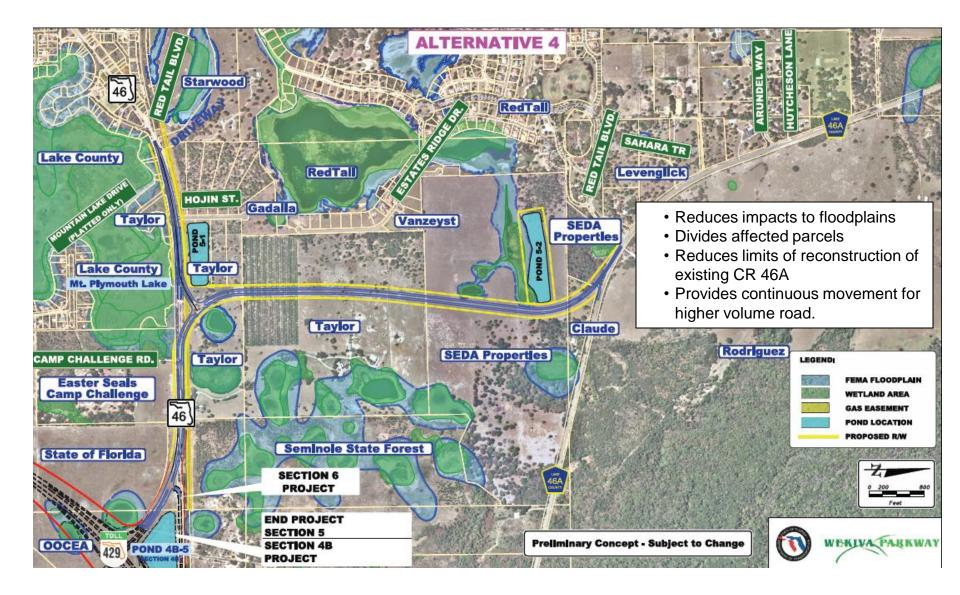
- SR 46 Widening to Wekiva Parkway
 - Four-lane, divided roadway along existing SR 46
 - Accommodates bike lane
 - •Terminates at Wekiva Parkway interchange
 - Typical section to be developed once design alternative is selected
 - Access to adjacent properties to be evaluated during design

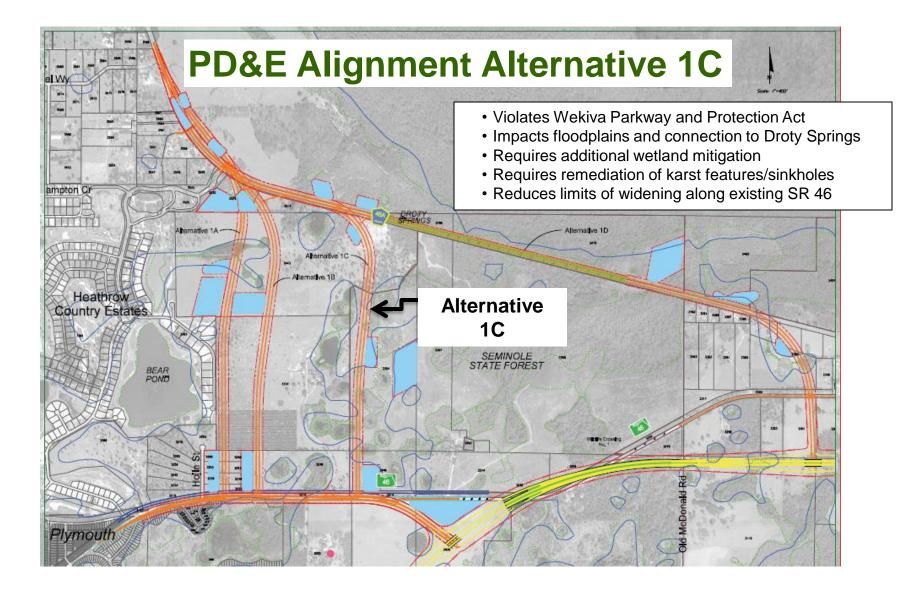












Evaluation Matrix

	Alternatives				
	1 (Similar to PD&E Alternative 1A)	2	3 (Similar to PD&E Alternative 1B)	4	PD&E 1C
Estimated Total Cost (\$ Million)	20.2	20.6	18.2	17.8	24.7
Wetland Impacts (Acres)	2	2	2	2	4
Floodplain Impacts (Acres)	13	13	5	5	15
Affected Parcels	18	16	16	16	21
Traffic Level of Service (2032)	F	D	F	D	F
Acquisition Risk	Low	Low	High	High	High
Schedule Risk	Low	Low	High	High	High

FDOT Recommendation

The Florida Department of Transportation recommends that the Lake County Board of County Commissioners adopts Alternative 2 of the CR 46A Realignment (Wekiva Parkway – Section 5), which includes the following elements:

- Westerly Alignment
- Additional Buffer Along West Right of Way Line
- Depressed Profile
- Continuous Movement for CR 46A with existing SR 46 terminating at a "T" intersection with CR 46A

WEKLYA PARKWAY

For More Information:

Mary Brooks

Public Involvement Coordinator

C: 407-694-5505

E: Info@wekivaparkway.com

W: www.wekivaparkway.com

