

A Regional Transportation Solution



Funding Partners
























1990

Wekiva Parkway conceptual

design gets underway via

Northwest Beltway Part B

2011 Line & Grade Began (Fall)

2010 •

Public Hearings (Fall)

2004

Wekiva Parkway & **Protection Act**

2005

2012

2015

FHWA Approved PD&E Study (May) FDOT Line & Grade Completed (Fall) OOCEA Sections Start Design

2016

Section 1A & 1B Open to Traffic



1985

1995

2006

Viable Alternatives Public Workshops

2010

Wekiva Parkway **Fully Open to Traffic**

2021

2020

2020

Section 6 & 7A Open to Traffic

2019

Sections 2A, 2B, 2C, 3A, 3B, 5 & 7B Open to Traffic

2015

Section 4A & 4B Open

to Traffic

Section 4A & 4B Construction Begins (Feb.)

15% Line & Grade Design (June)

Section 3A & 3B Preliminary Design **Public Meeting**



• 1986

Study

2000

2002

Wekiva Basin Area Task Force Created

2003

Wekiva River Basin Coordinating

Committee Created 2005 ●

PD&E Study Began **Initial Alternatives Public** Workshops (Summer) 2013 •


Section 1A & 1B 60% Design Public Meeting (March)


Section 8 Public Meeting -



Protecting Nature

- Wekiva River: Outstanding Florida Water & National Wild & Scenic River
- Authorized by the 2004 Wekiva Parkway and Protection
 Act
 - Setting Aside More than 3,400 Acres for Conservation
 - Largely Elevated to Reduce Accidents Between Vehicles & Wildlife
 - > Several Wildlife Bridges
 - Few Interchanges (Reduce Development)









PROJECT ECONOMIC IMPACT

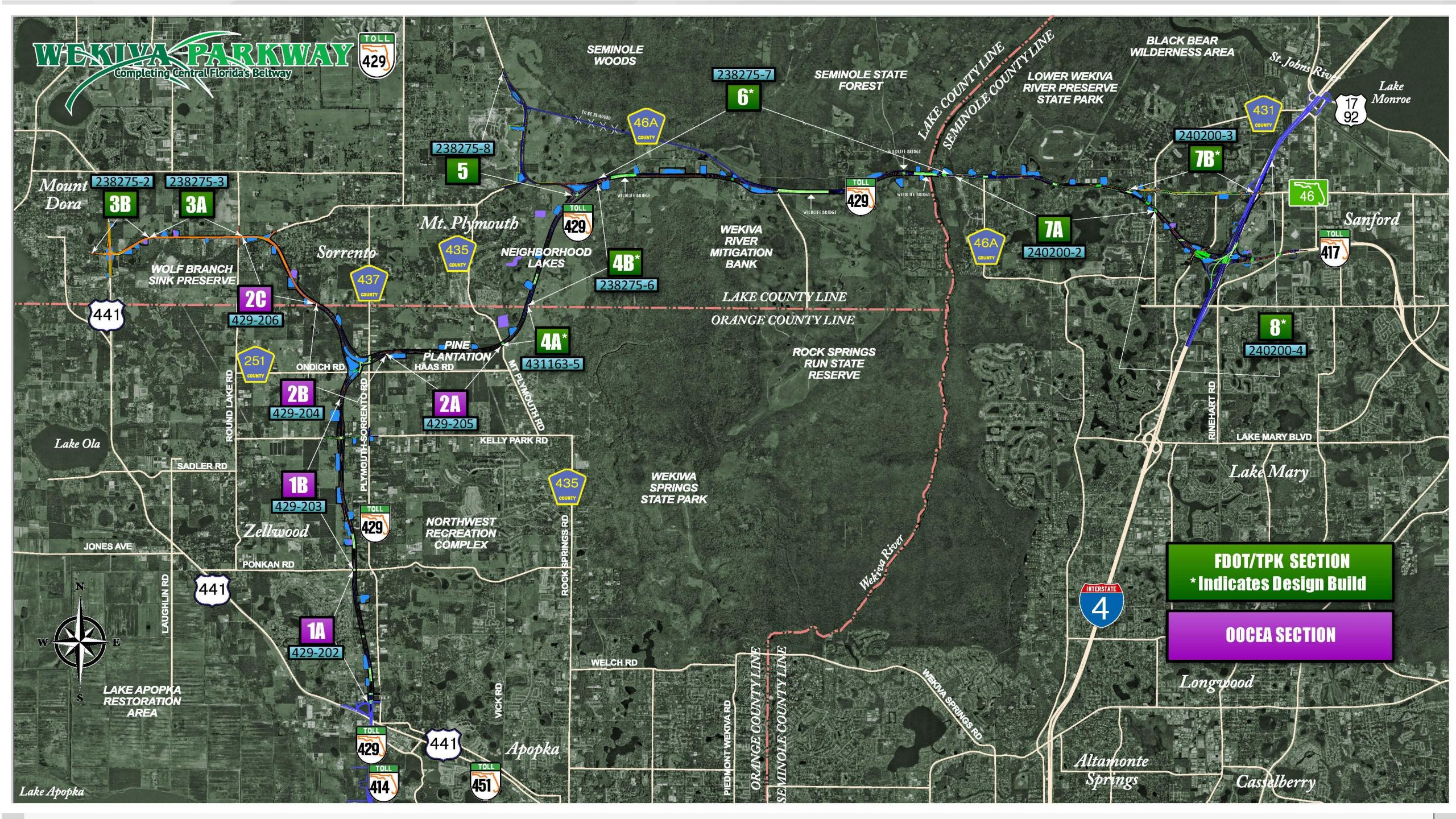
At an estimated cost of \$1.6 Billion for Engineering & Construction, the Wekiva Parkway is Projected to Provide:

Construction Related Jobs	12,272
Supporting Industries Jobs	5,570
Induced Employment Jobs	17,983

*Estimated Total Jobs

35,825





Design Status

SECTION	MILESTONE	SUBMITTAL SCHEDULE
1A & 1B	100%	March - May 2014
2A	90%	March 2014
2B	90%	Feb. 2014
2C	60%	March 2014
3A	60%	April 2014
3B	60%	April 2014
5	60%	April 2014
6	30%	April 2014
7A	30%	May 2014
7B & 8	Design-Build	



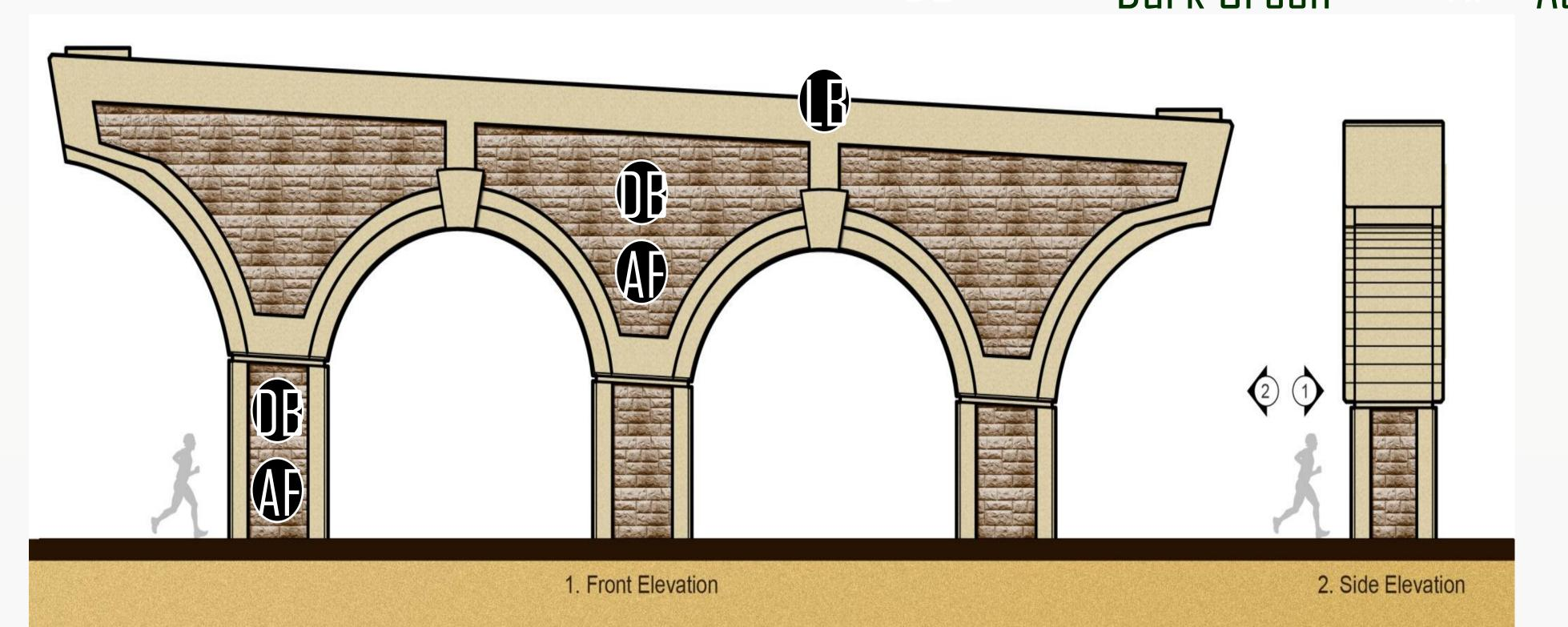
Pier Option



Light Brown
Dark Green



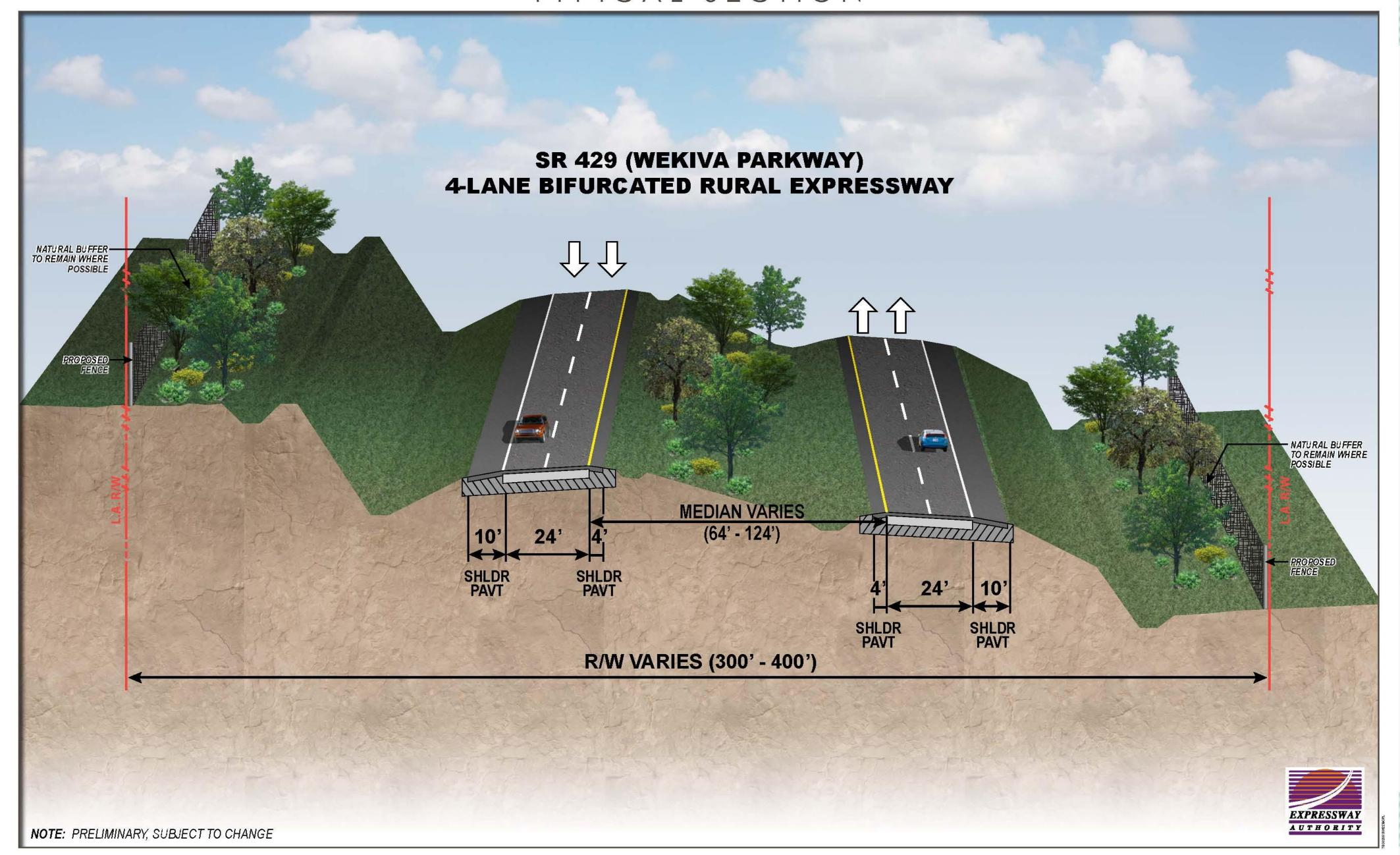
Standard Colors
John Dark Brown
John Ashlar Form Ashlar Formline



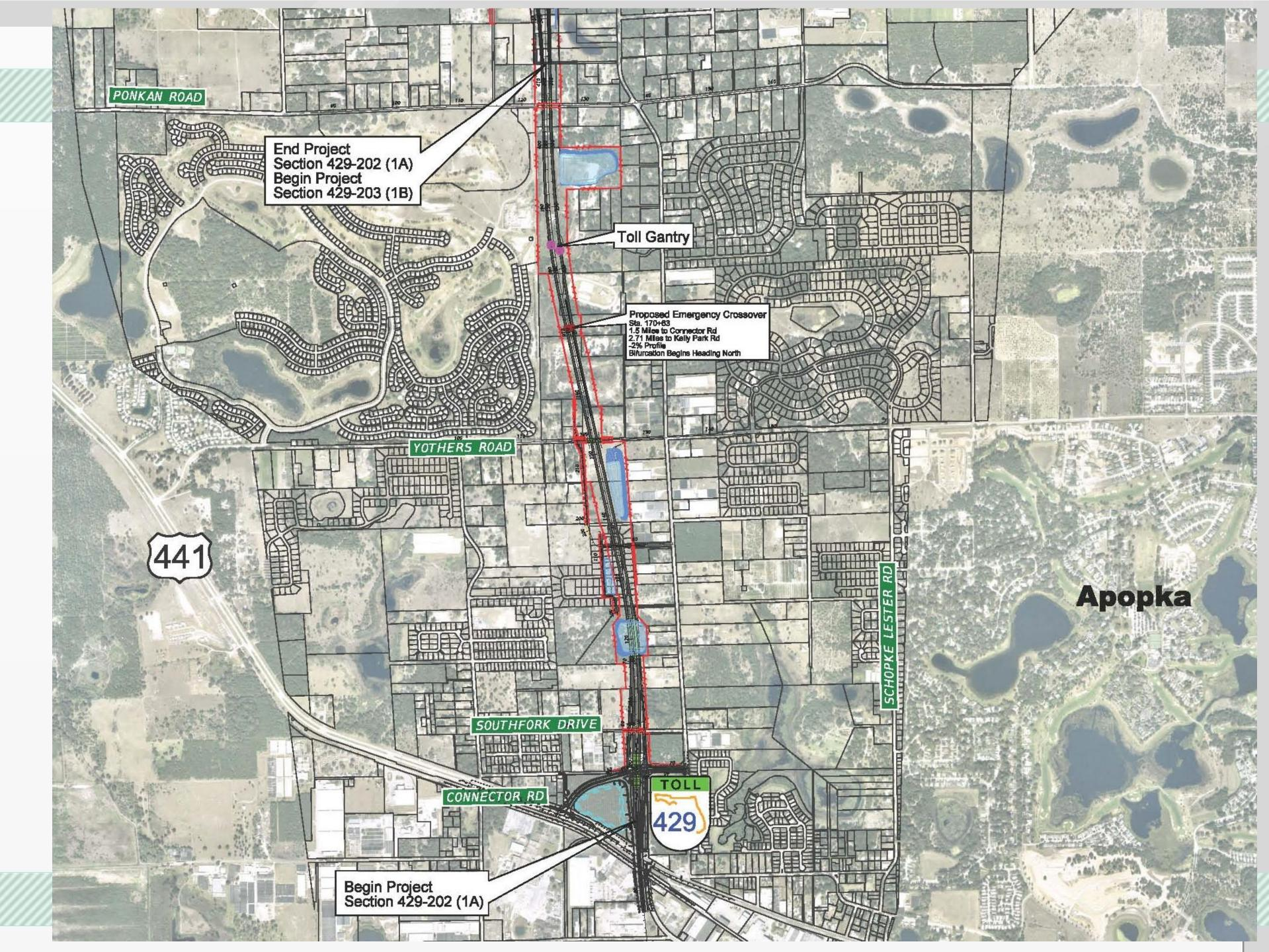




WEKIVA PARKWAY TYPICAL SECTION

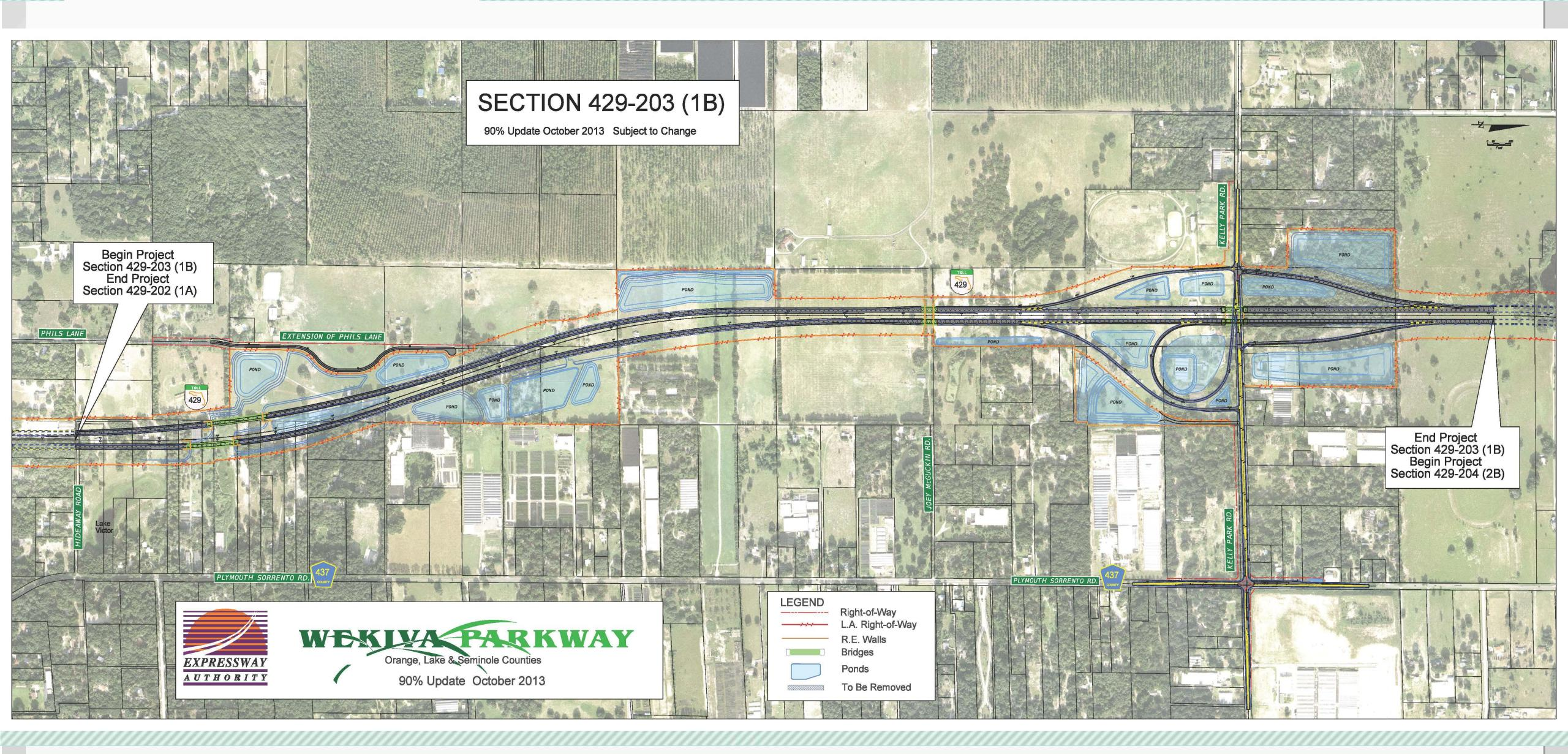


OOCEA Section 1A

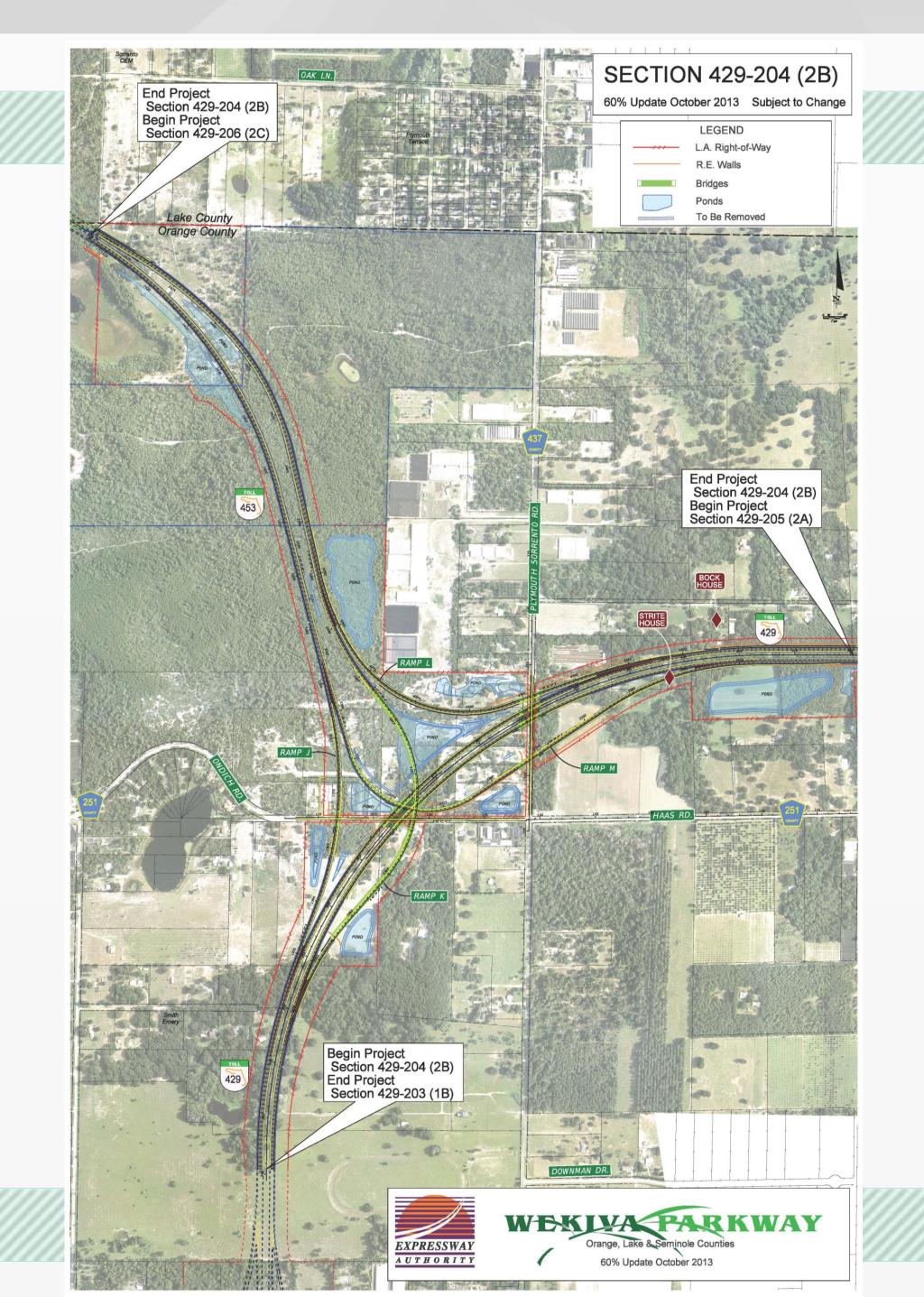




Section 1B

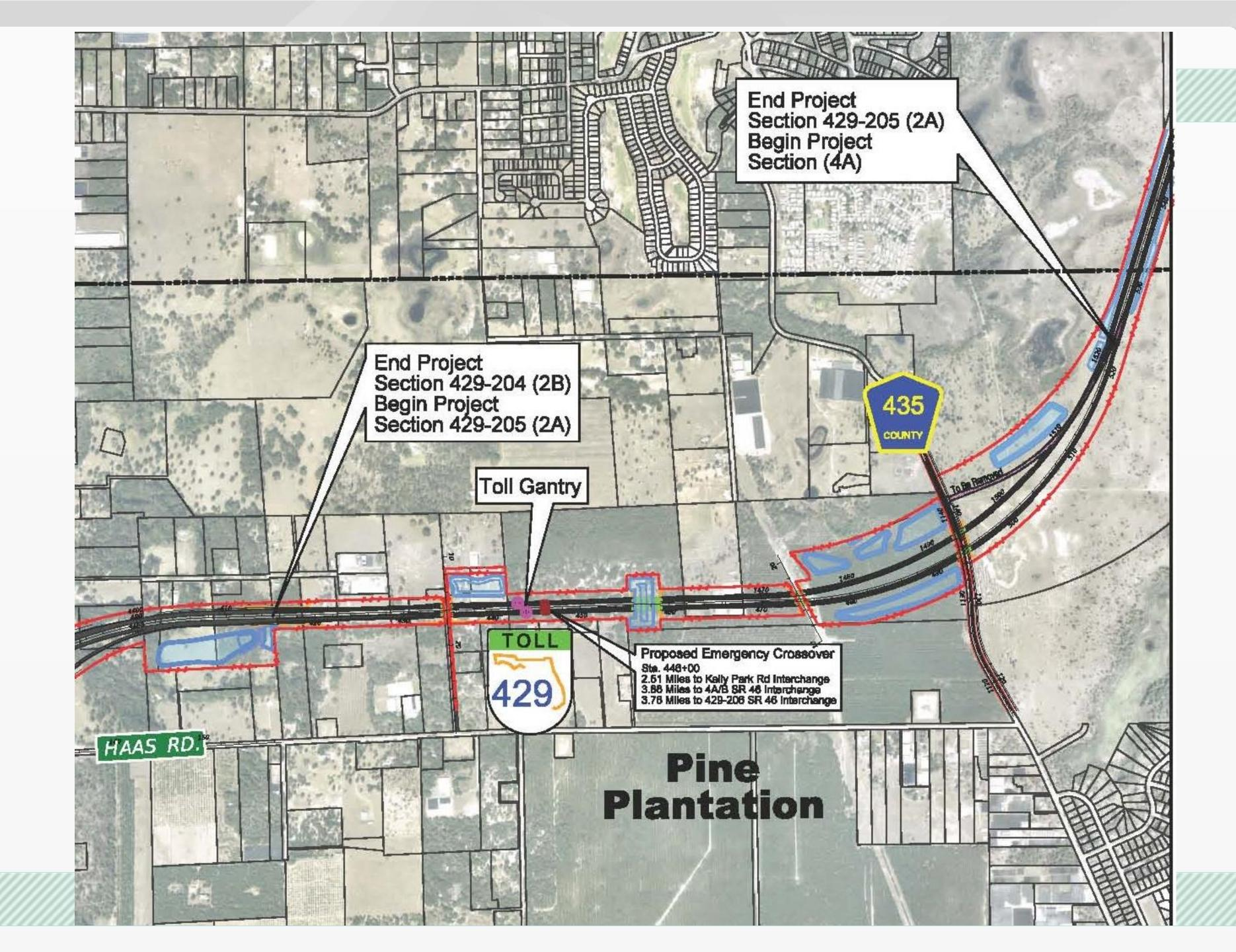


Section 2B

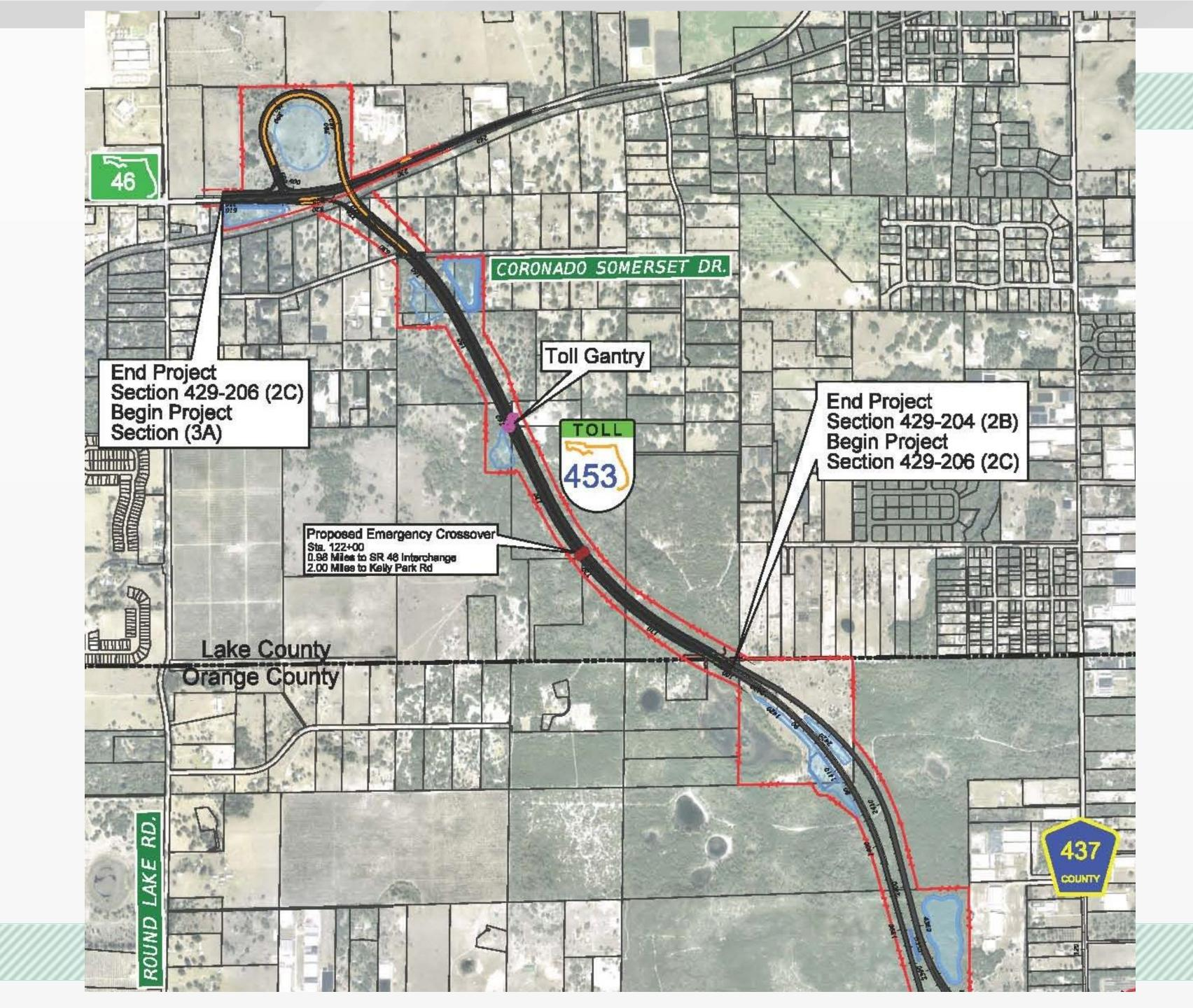




Section 2A

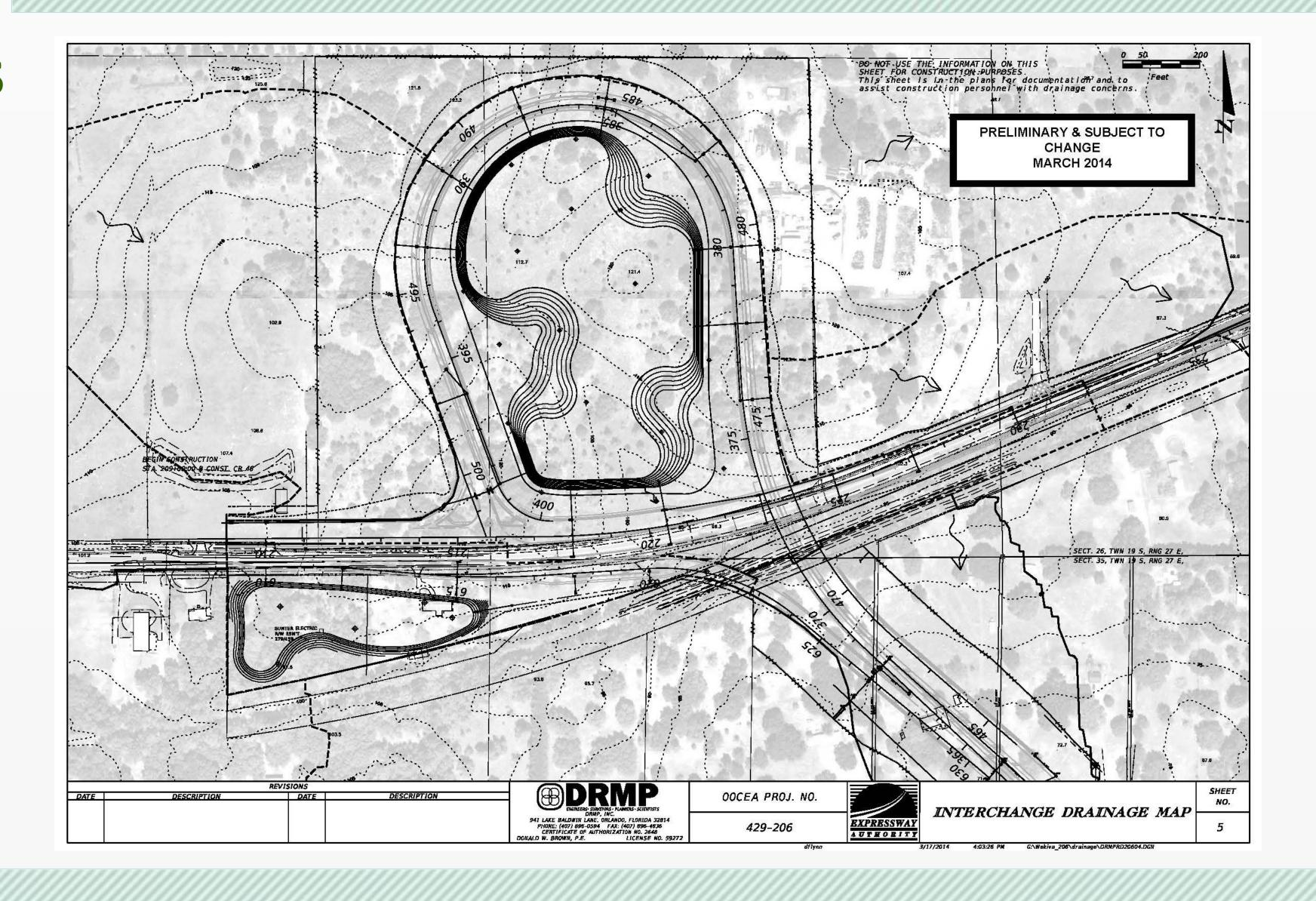


Section 2C



Section 2C

- Pond Contours





Section 2C

- Pond Aesthetics

PRELIMINARY & SUBJECT TO CHANGE MARCH 2014





Section 3A



Section 3B EXISTING LIMITED ACCESS R/W EXISTING R/W SUBDIVISION LINE EXISTING EASEMENT LINE PROPERTY LINE GOVERNMENT SECTION LINE GOVERNMENT CITY LIMIT LINE PROPOSED R/W SOD

Section 4A & 4B




Section 4A & 4B







Section 4A & 4B

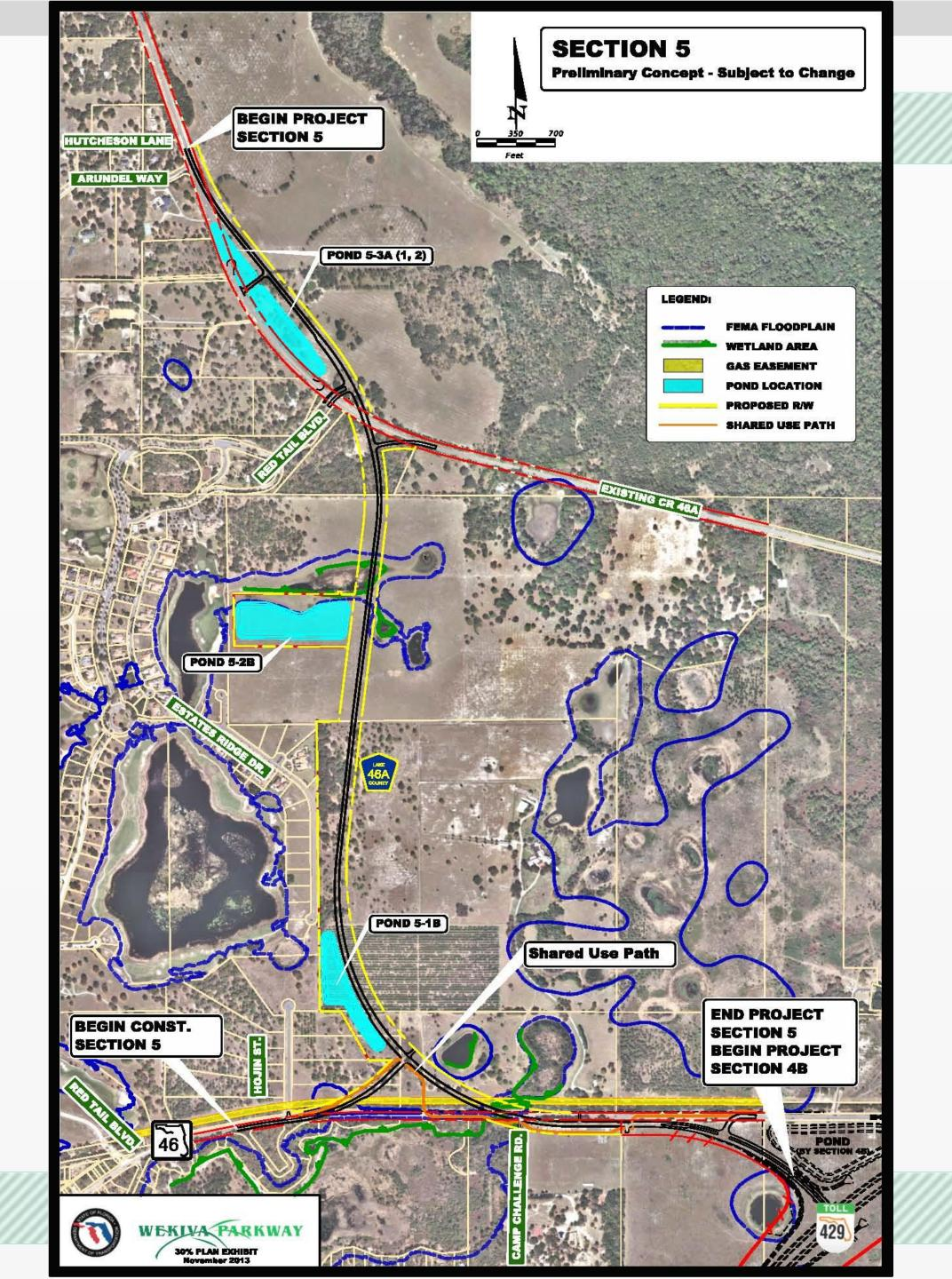




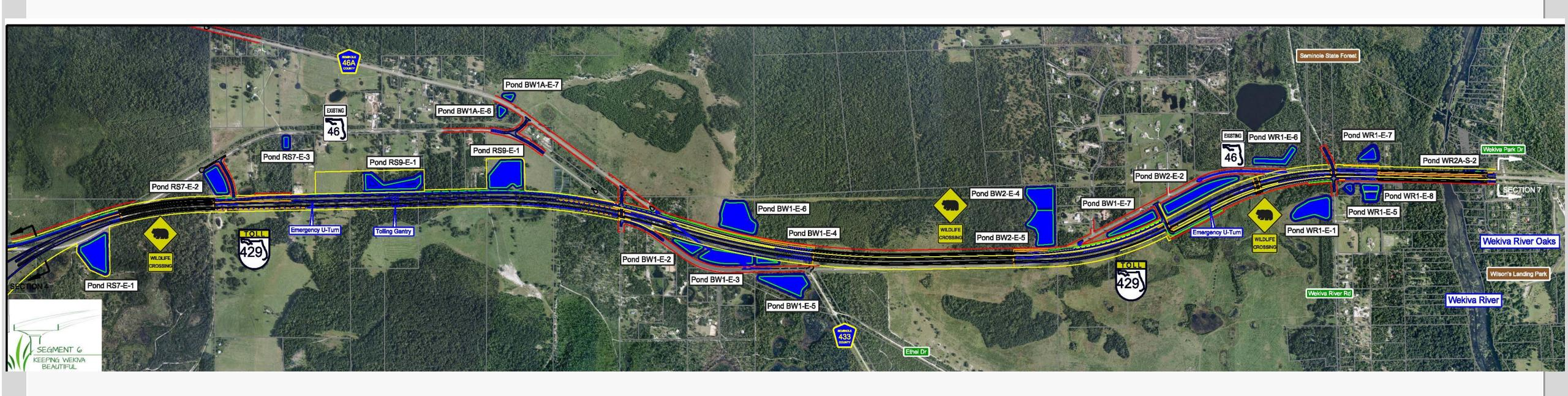




Section 5



Section 6





Wekiva River Bridge - Profile

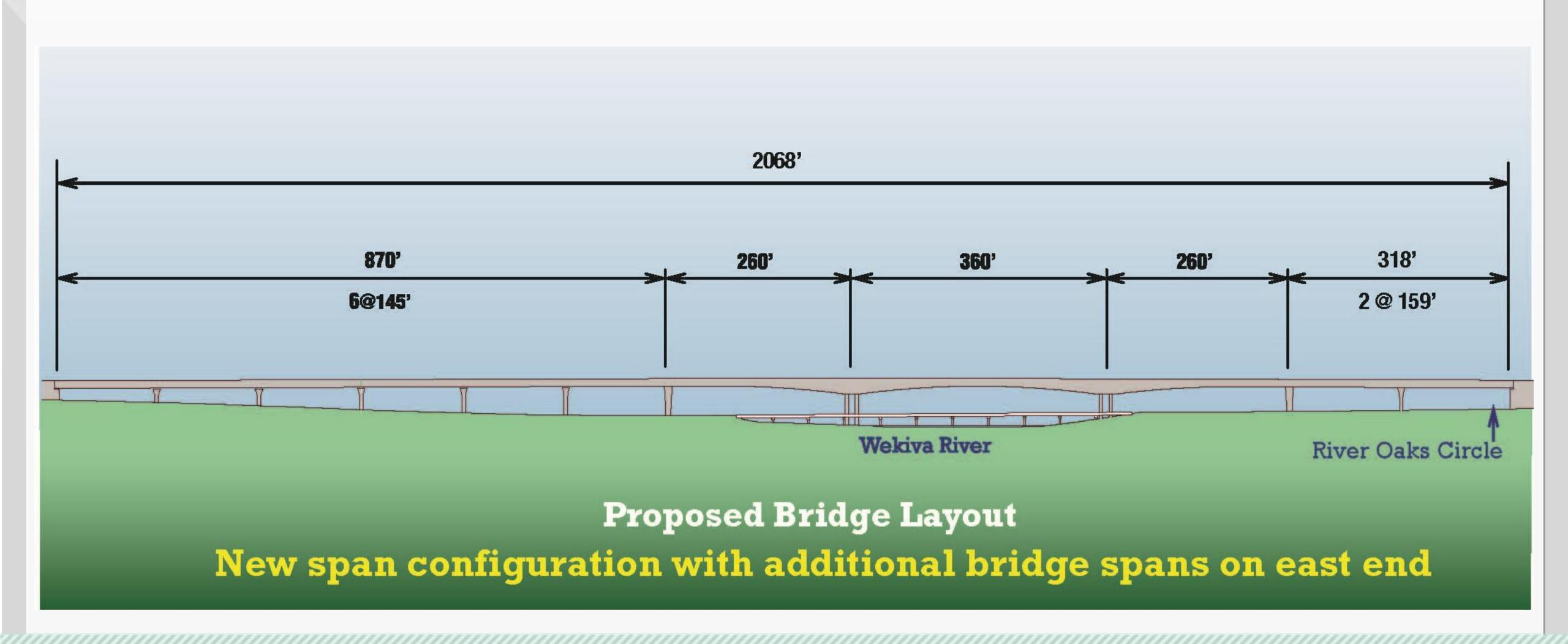


Wekiva River Bridges – River User's View

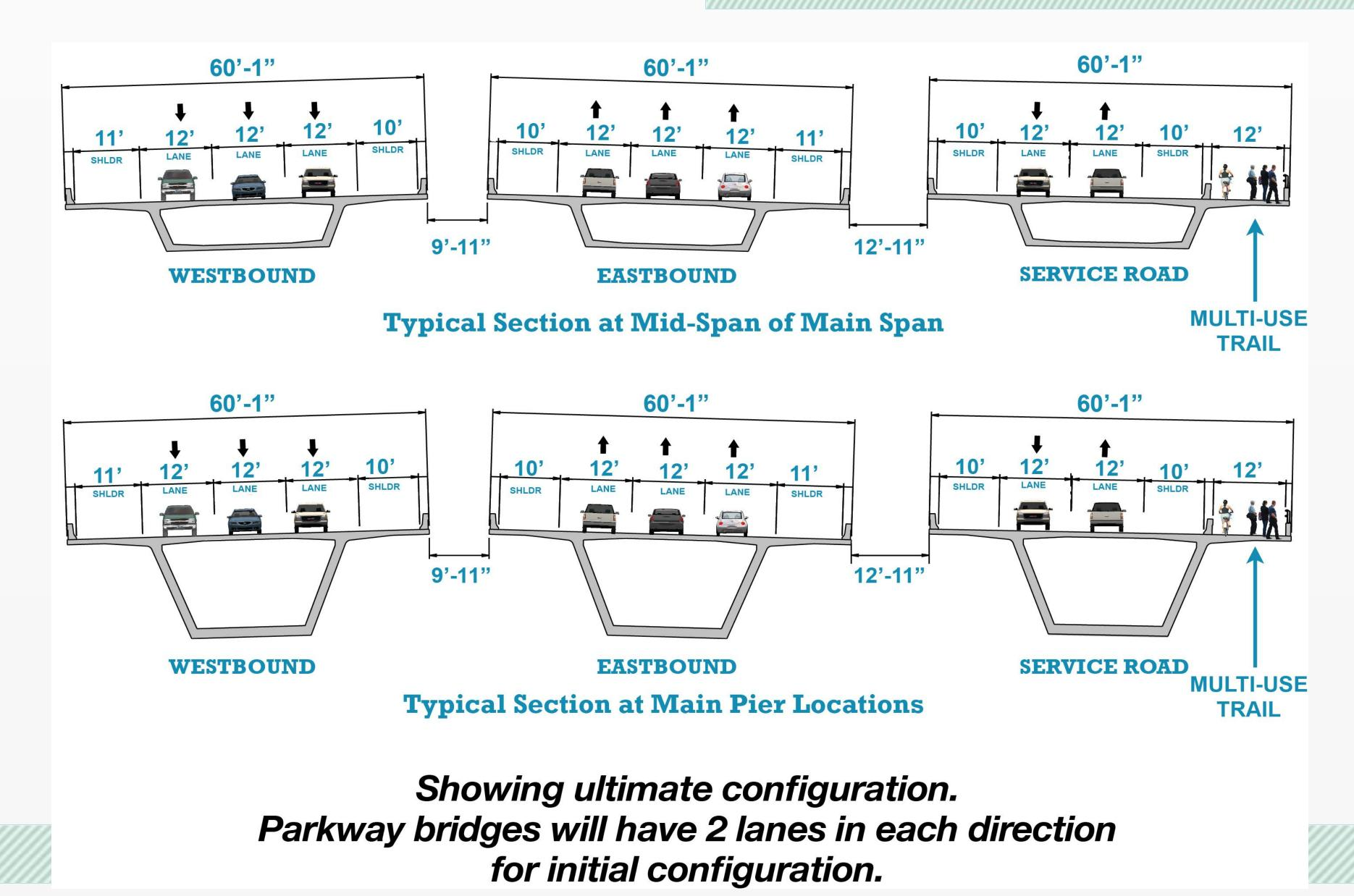




Wekiva River Bridge - Layout



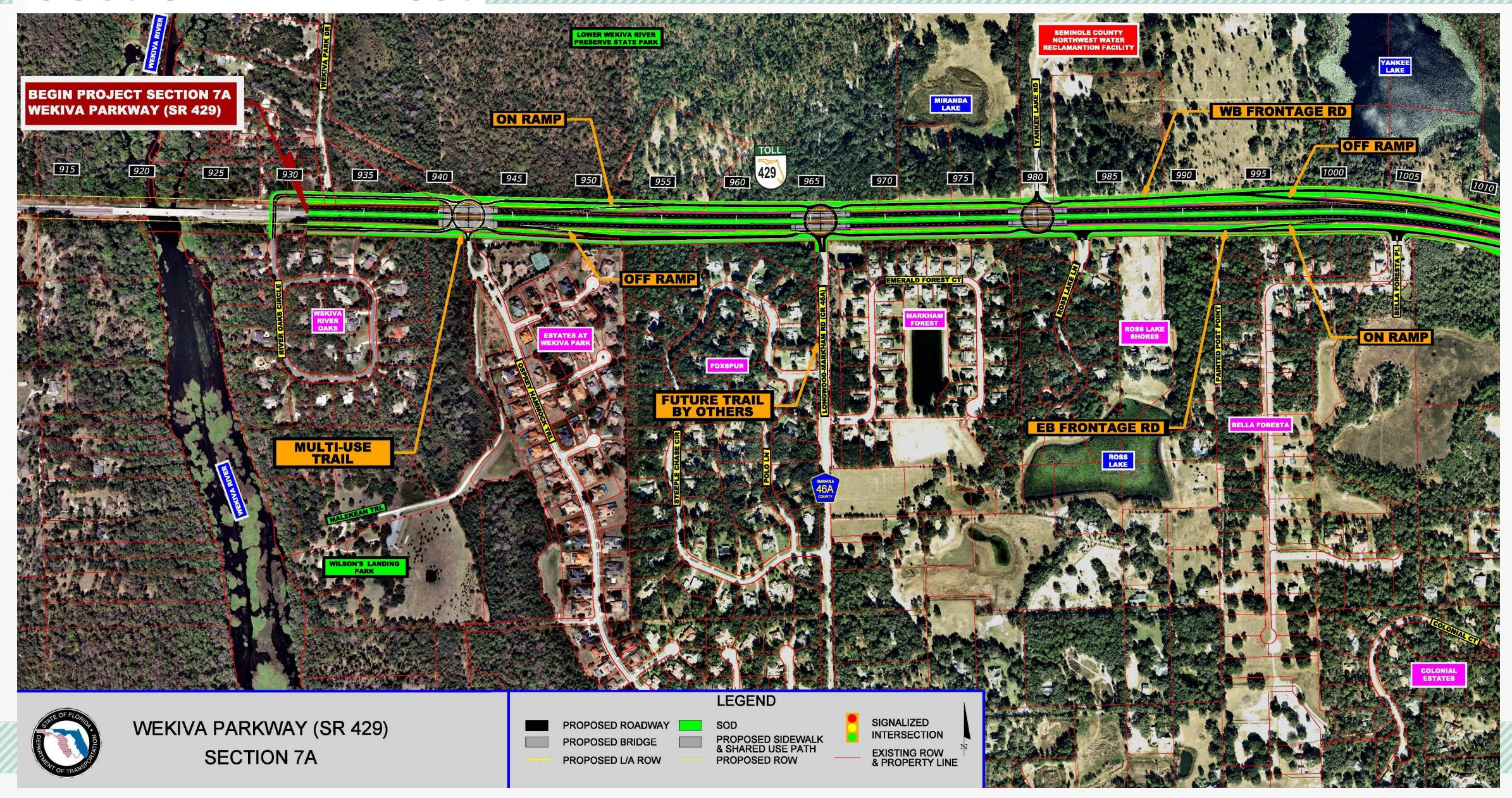
Wekiva River Bridge - Cross Sections



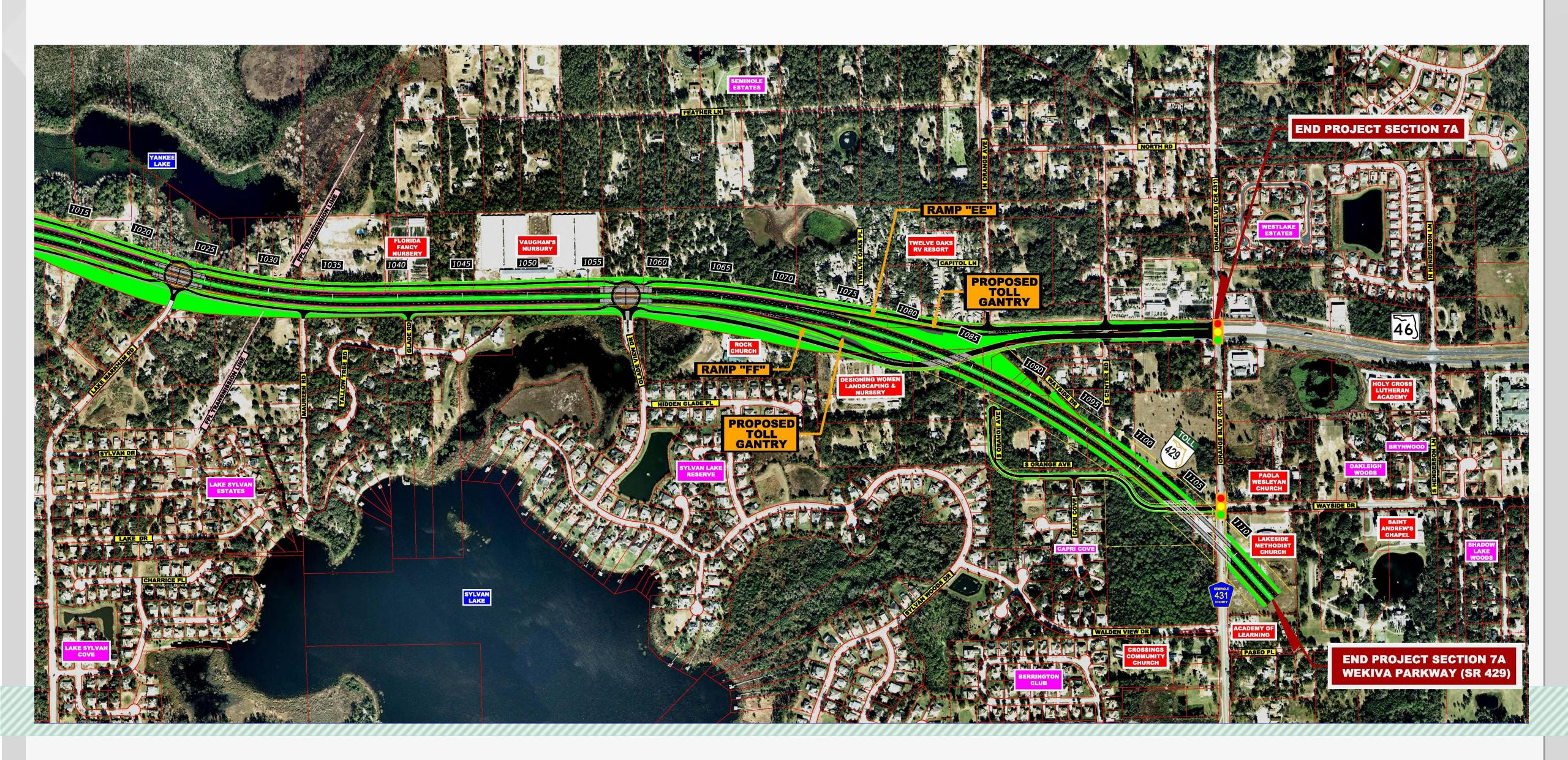
Wekiva River – Ped Rail



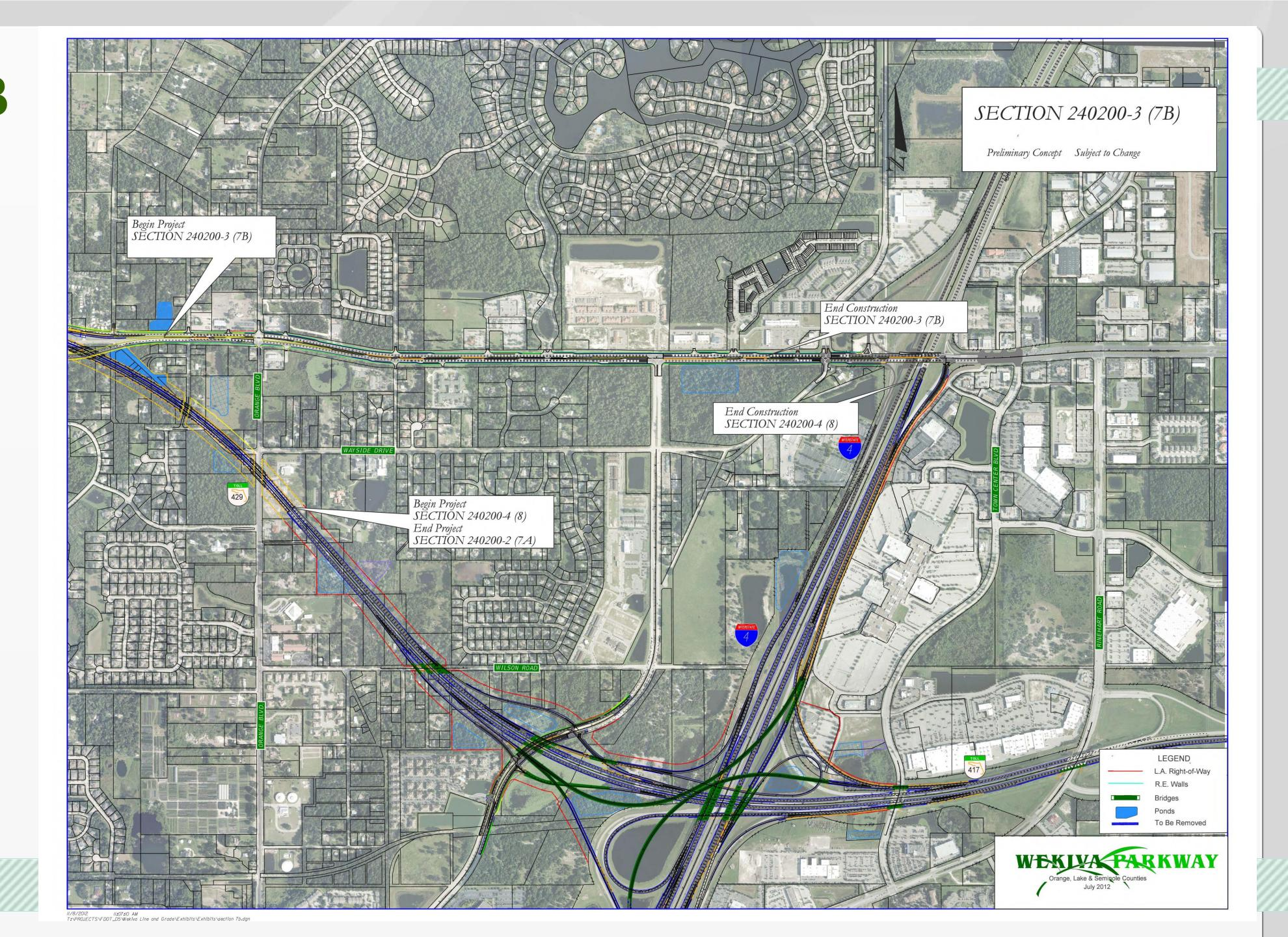
Section 7A - West



Section 7A - East



Sections 7B & 8



Schedule Recap


The Wekiva Parkway will be completed and open to traffic* as follows:

Orlando-Orange County Expressway Authority Sections:

- 1A & 1B Late 2016
- 2A, 2B & 2C 2019

Florida Department of Transportation Sections

- 3A, 3B, 5 & 7B 2019
- 4A & 4B Early 2015 (Under Construction)
- 6 2020
- 7A 2020 2021
- 8 2021



What's Next?

- Final Design: Completion 2015
- Opportunities for Community Input
 - ✓ Public Meetings: Section 5 & 6 April 29, 2014 Section 1A & 1B Fall 2014
 - ✓ Community Presentations
 - ✓ Updates & Comments via Website: www.wekivaparkway.com
- First Section (4A & 4B) Open to Traffic Early 2015
- First OOCEA Sections Begin Construction Early 2015









For More Information:

Mary Brooks

Public Involvement Coordinator

C: 407-694-5505

E: Info@wekivaparkway.com

W: www.wekivaparkway.com

