

A Regional Transportation Solution



Funding Partners




















Project Description

- \$1.6 Billion Completion of Central Florida's Beltway
- 25-mile Toll Road

WEKLYA PARKWAY


- Non-Toll Road Improvements:
 - Widening SR 46 in Lake & Seminole Counties
 - Rebuilding the US 441/SR 46 Interchange in Mount Dora
 - Relocating CR 46A to Improve Wildlife Connectivity
 - Parallel Service Roads in East Lake & Seminole Counties
- Multi-use Trail (Portions of East Lake & Seminole Counties)



Protecting Nature

- Wekiva River: Outstanding Florida Water & National Wild & Scenic River
- Authorized by the 2004 Wekiva Parkway and Protection
 Act
 - Setting Aside More than 3,400 Acres for Conservation
 - Largely Elevated to Reduce Accidents Between Vehicles & Wildlife
 - > Several Wildlife Bridges
 - Few Interchanges (Reduce Development)









All Electronic Tolling (AET)

- First in Central Florida
- No Toll Plazas (SUNPass or E-Pass)
- Improved Traffic Flow Efficiency
- Enhanced Safety
- Reduced Noise
- Toll Costs Pending



PROJECT ECONOMIC IMPACT

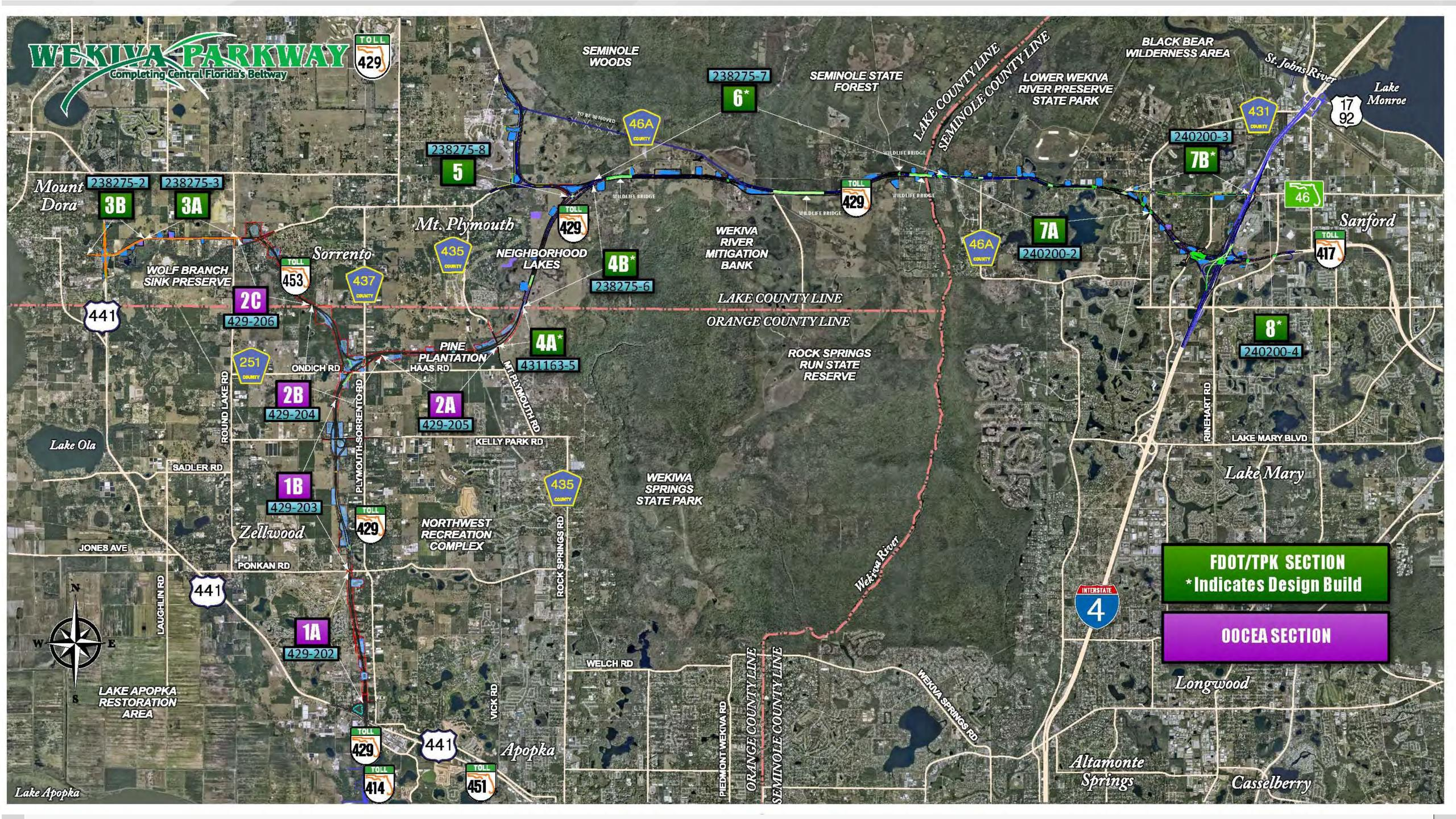
At an estimated cost of \$1.6 Billion for Engineering & Construction, the Wekiva Parkway is Projected to Provide:

Construction Related Jobs	12,272
Supporting Industries Jobs	5,570
Induced Employment Jobs	17,983

*Estimated Total Jobs

35,825





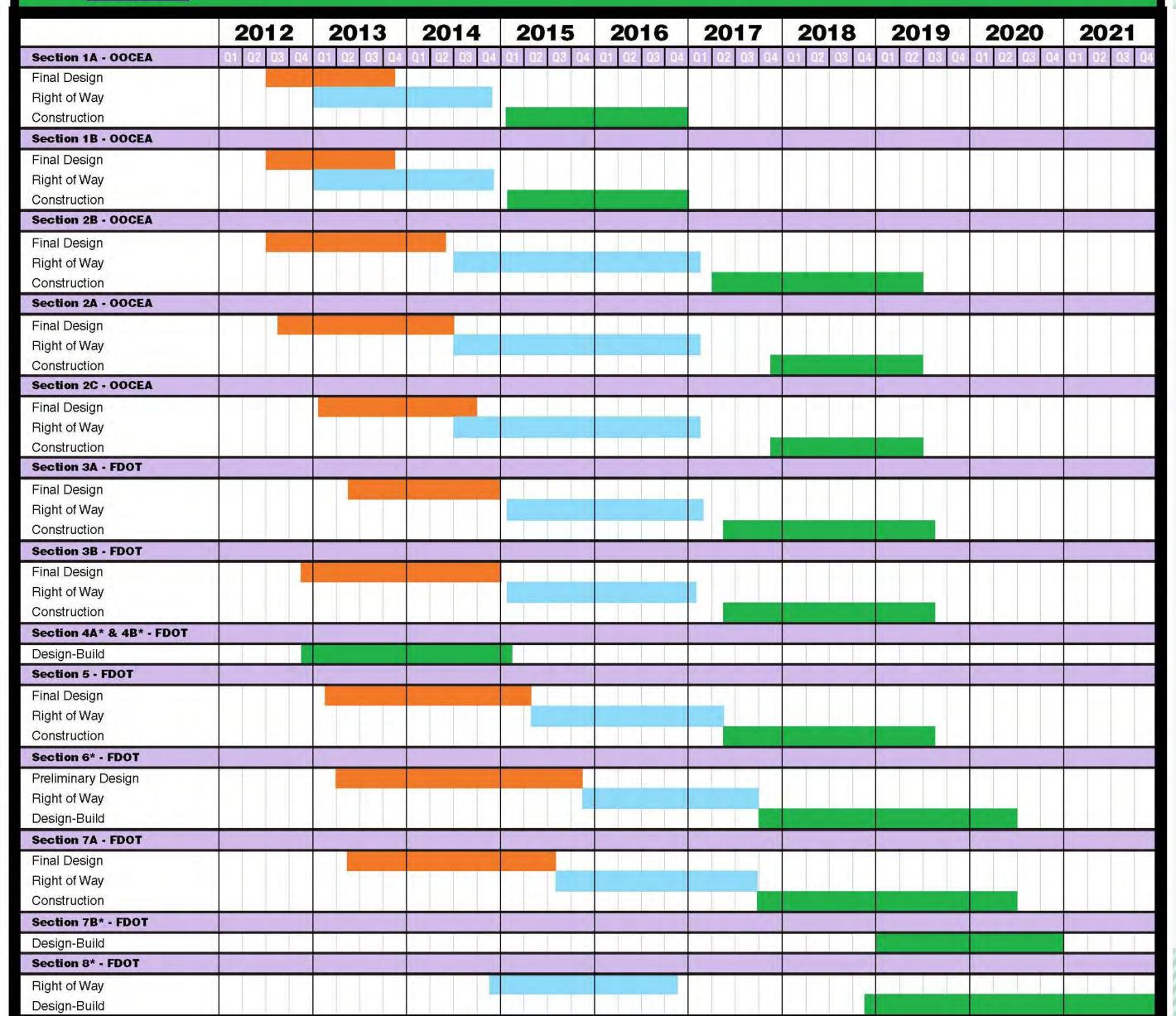
Design Status

SECTION	MILESTONE	SUBMITTAL SCHEDULE
1A	100%	July 2014
1B	100%	June 2014
2A	100%	June 2014
2B	100%	June/July 2014
2C	90%	July 2014
3A	90%	August 2014
3B	90%	August 2014
5	90%	November 2014
6	90%	November 2014
7A	90%	November 2014
7B & 8	Design-Build	



Wekiva Parkway (SR 429) Schedule*







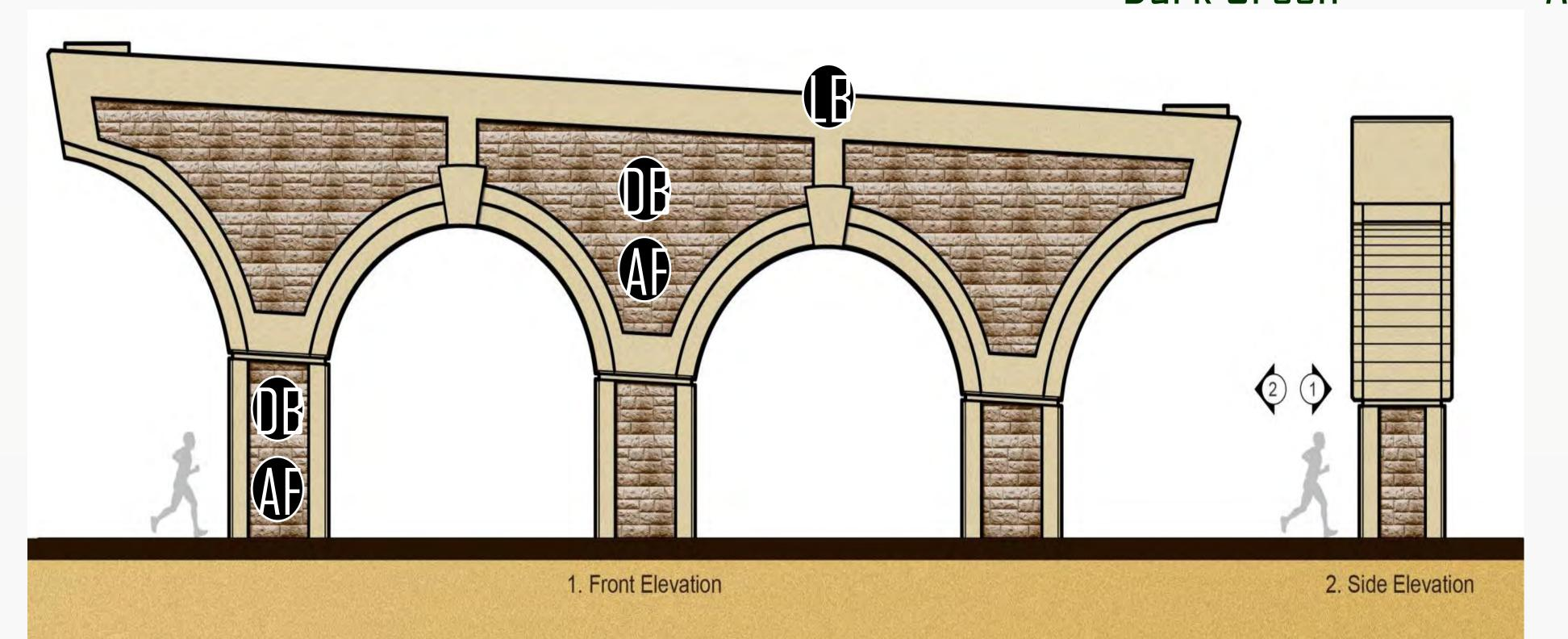
Pier Option



Light Brown
Dark Green



Standard Colors
John Dark Brown
John Ashlar Form Ashlar Formline

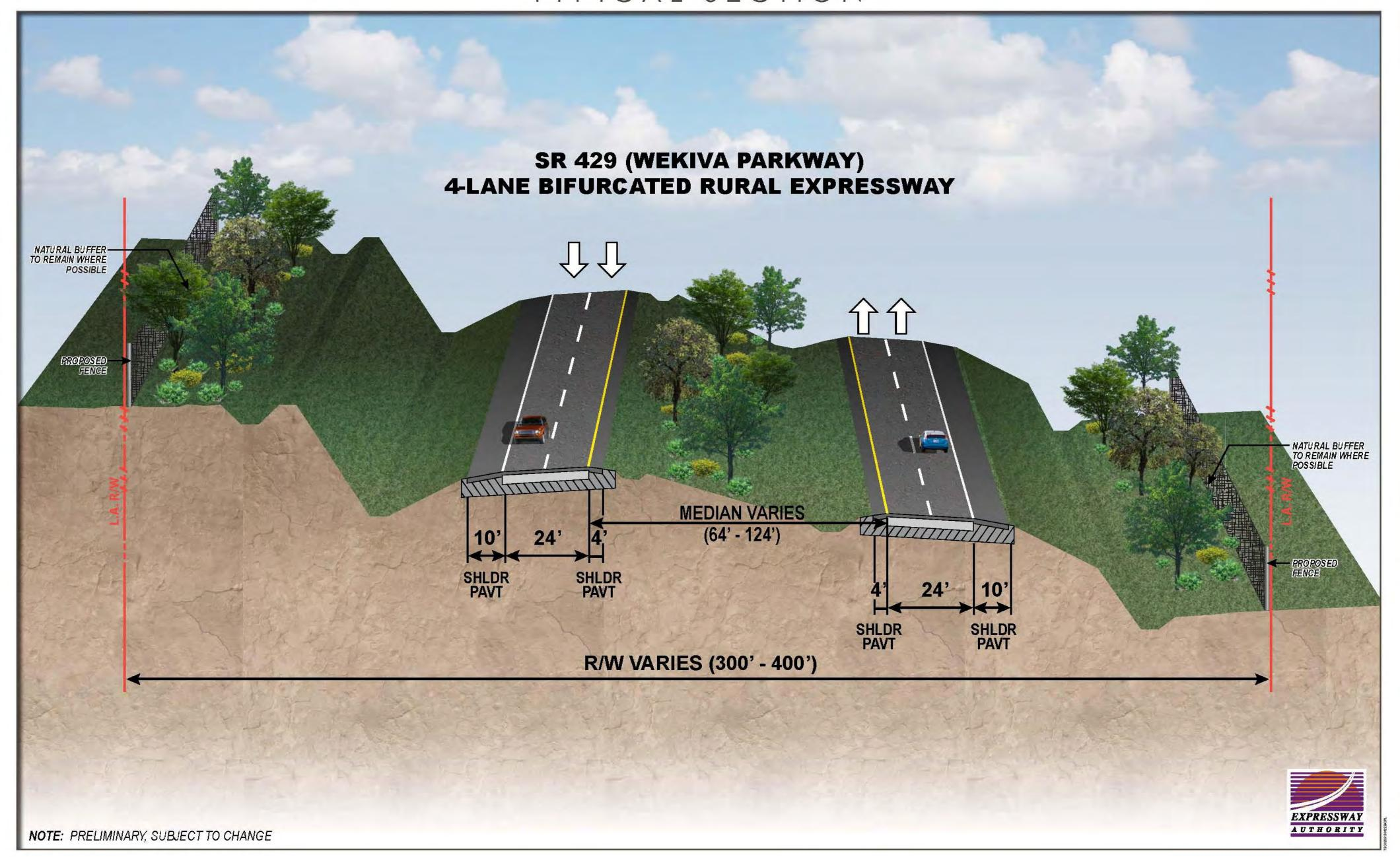




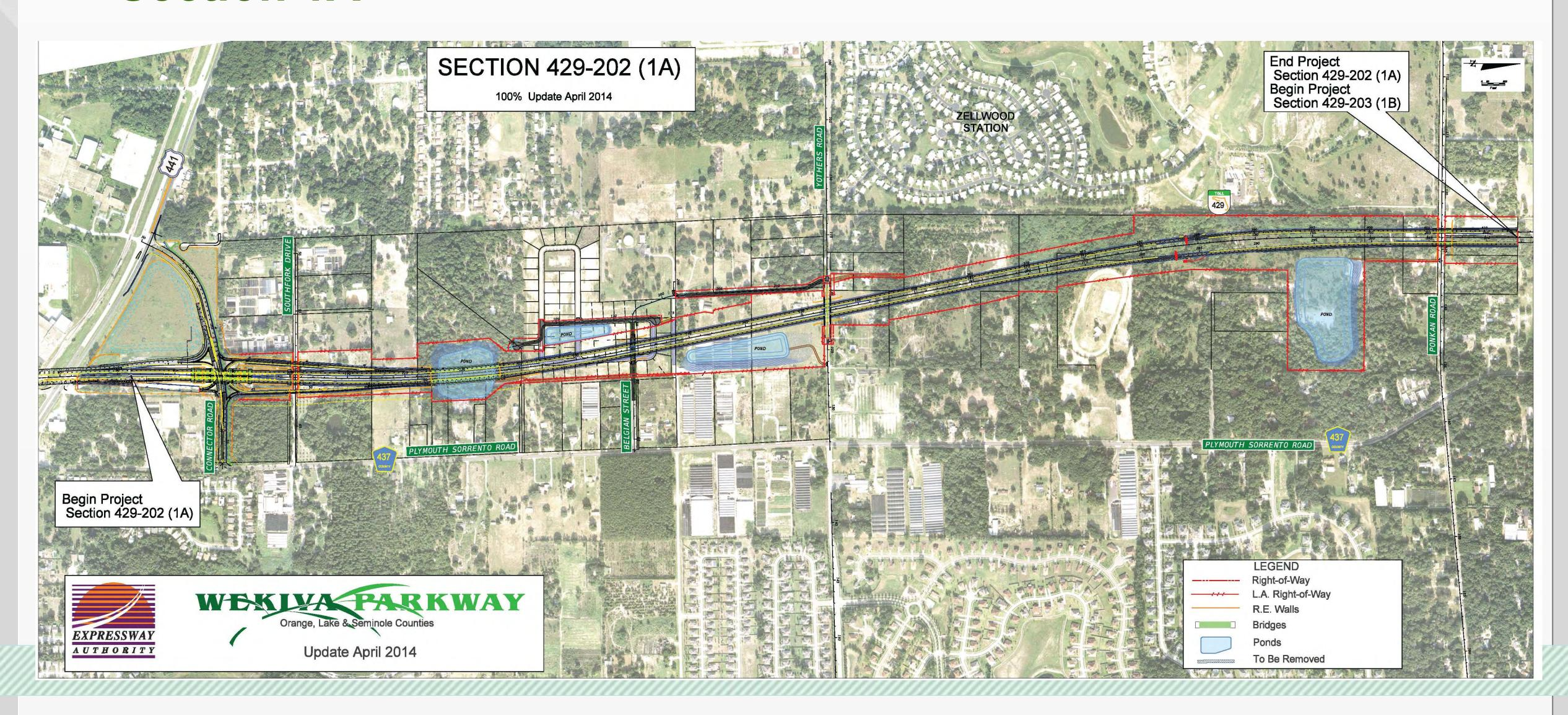
EXPRESSWAY AUTHORITY



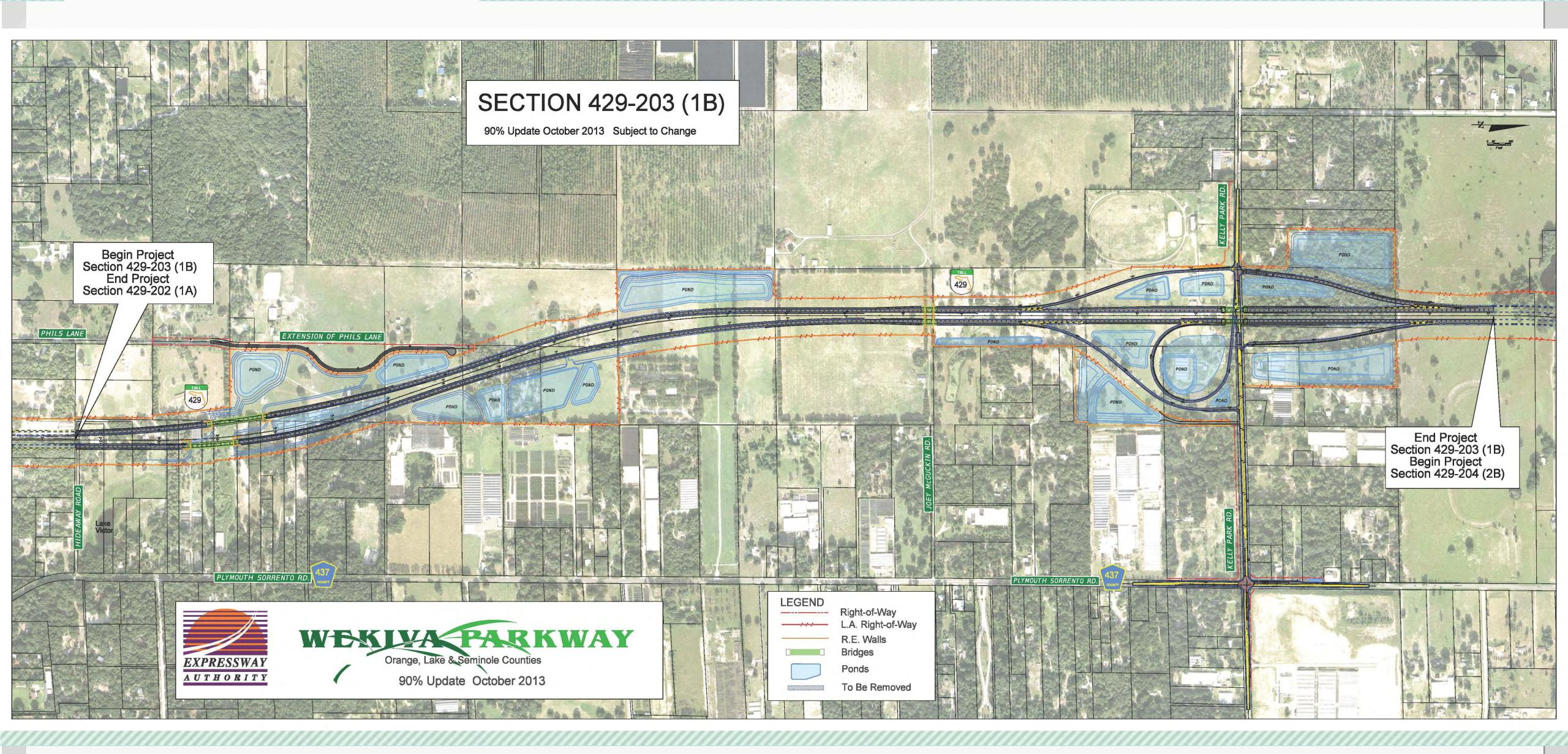
WEKIVA PARKWAY TYPICAL SECTION



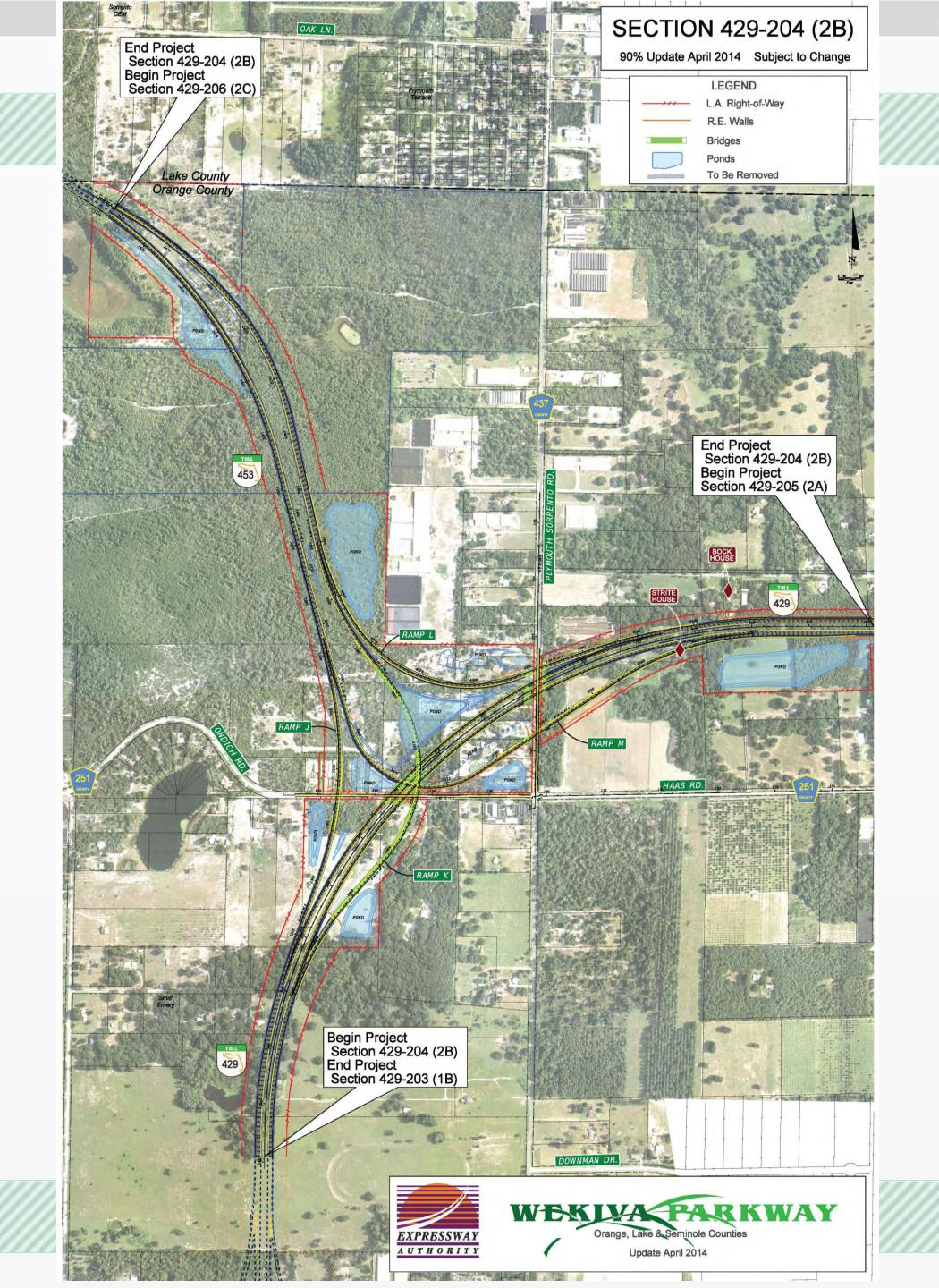
Section 1A



Section 1B

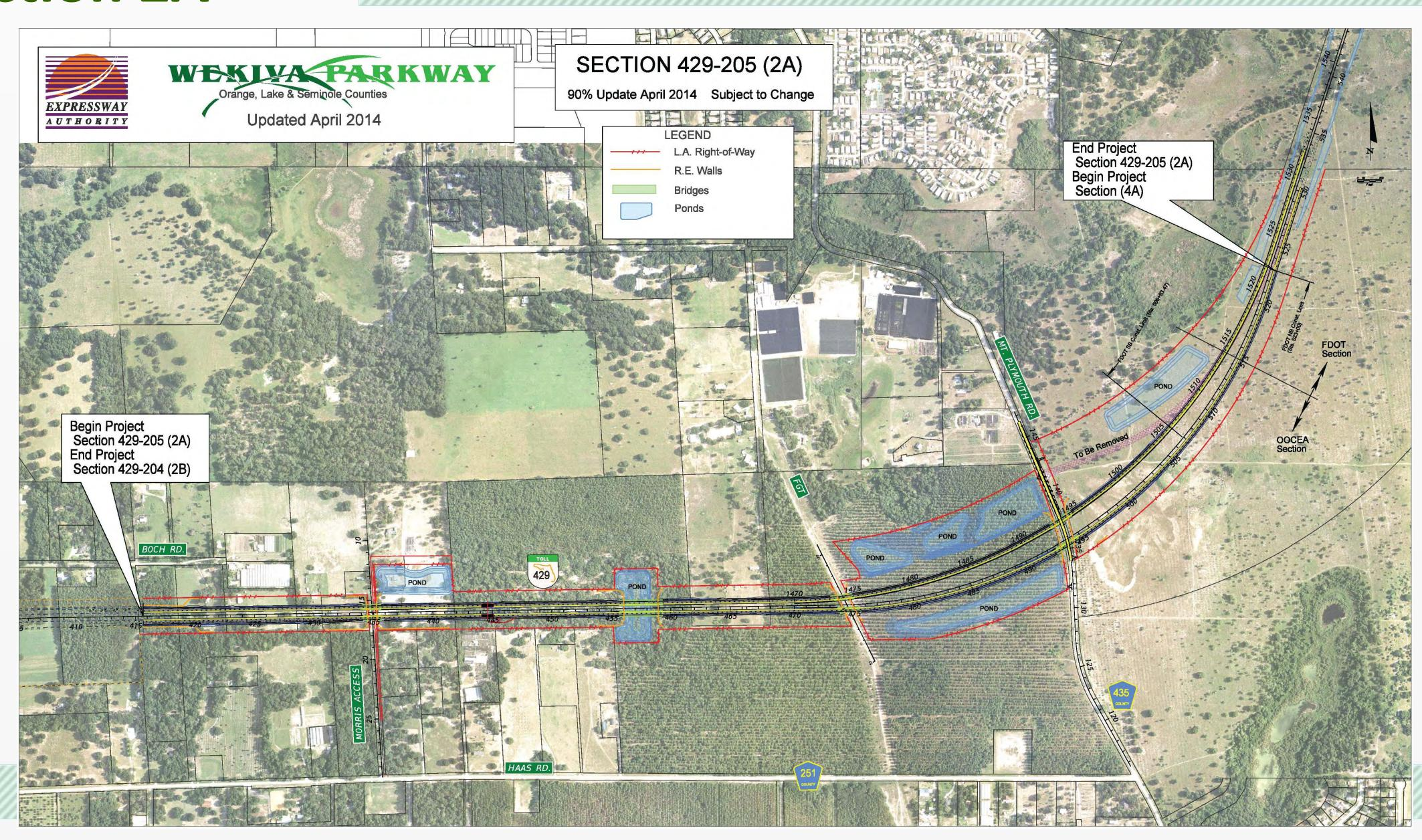


Section 2B

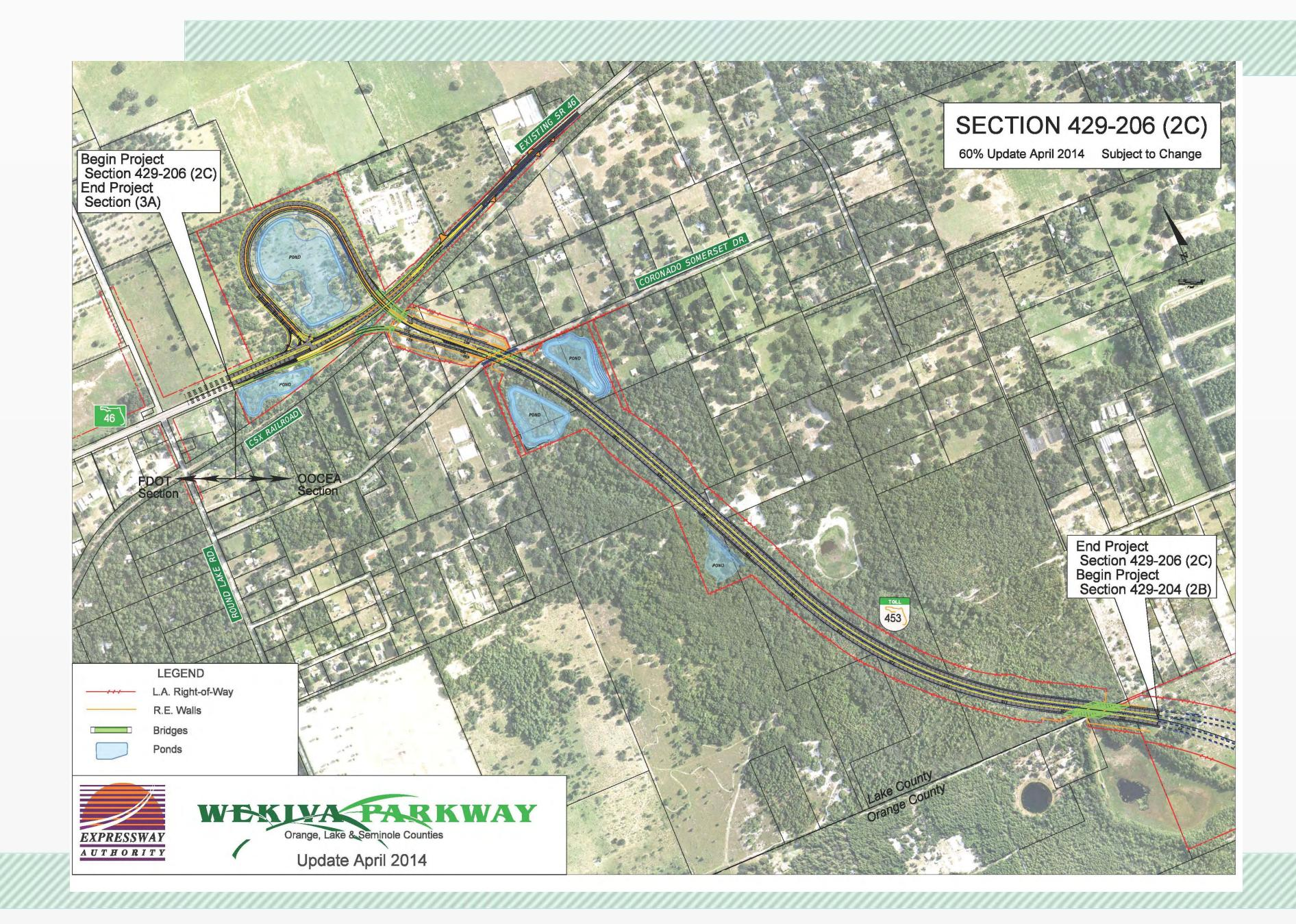




Section 2A

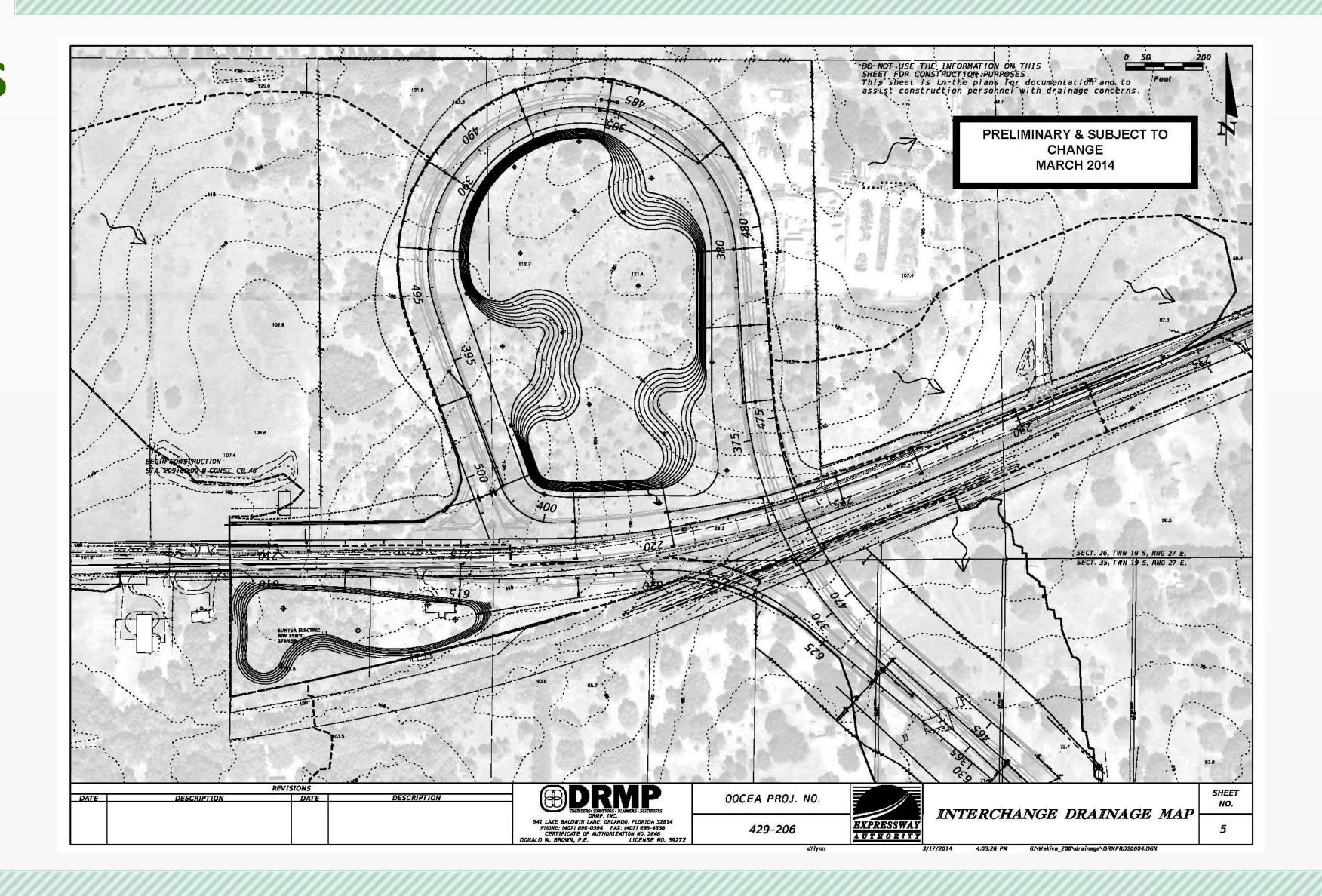


Section 2C



Section 2C

- Pond Contours

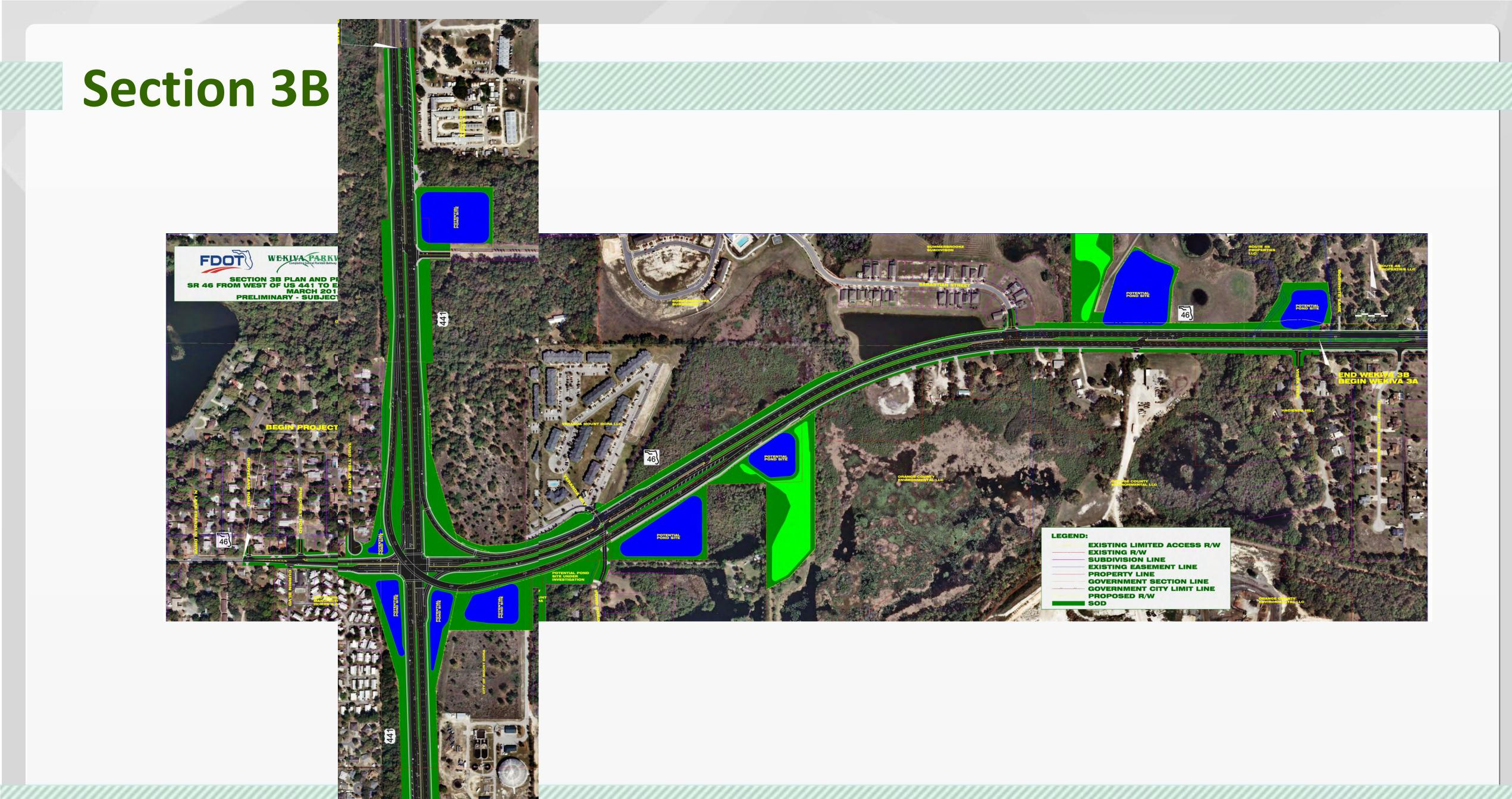






Section 3A











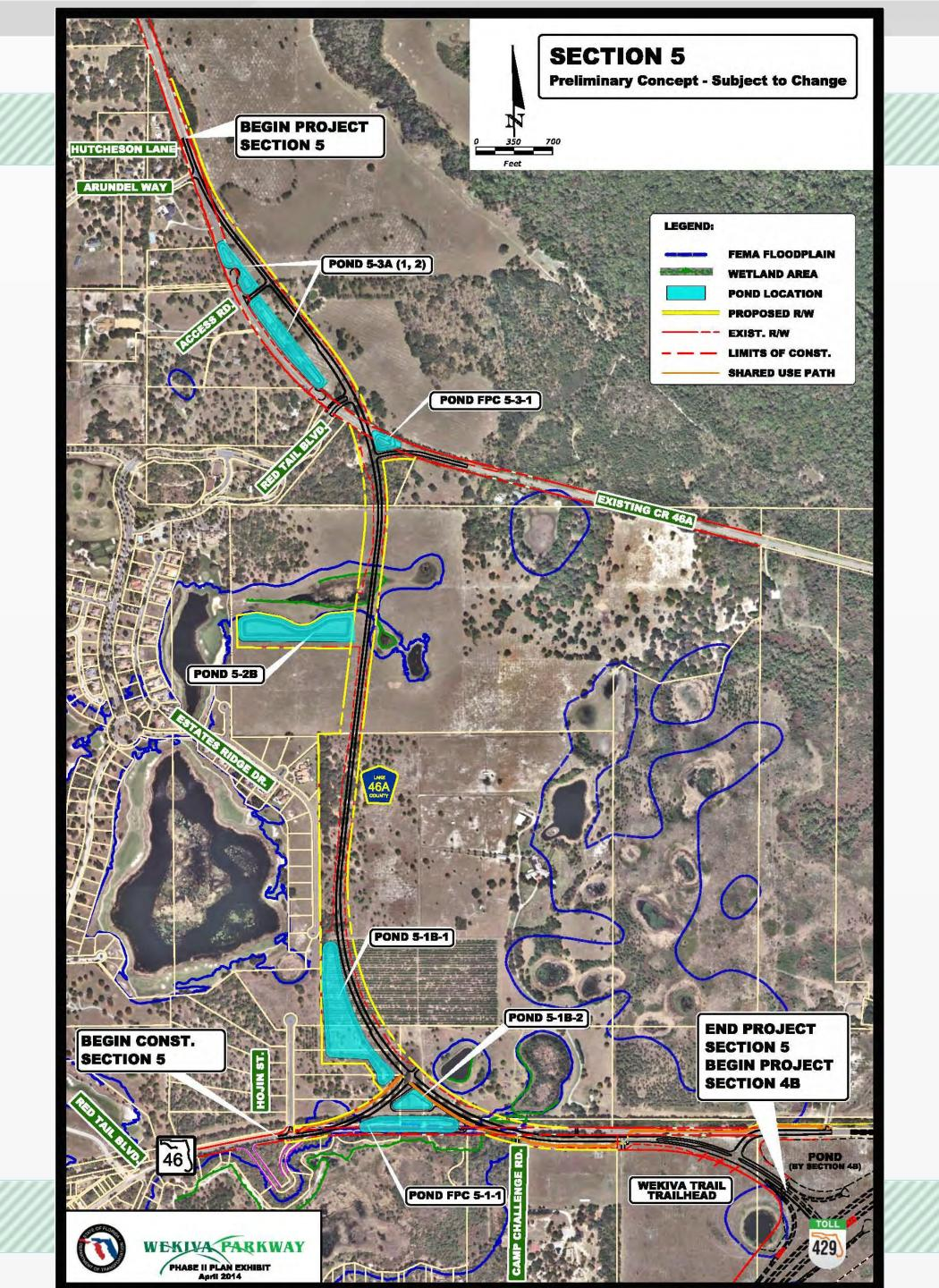




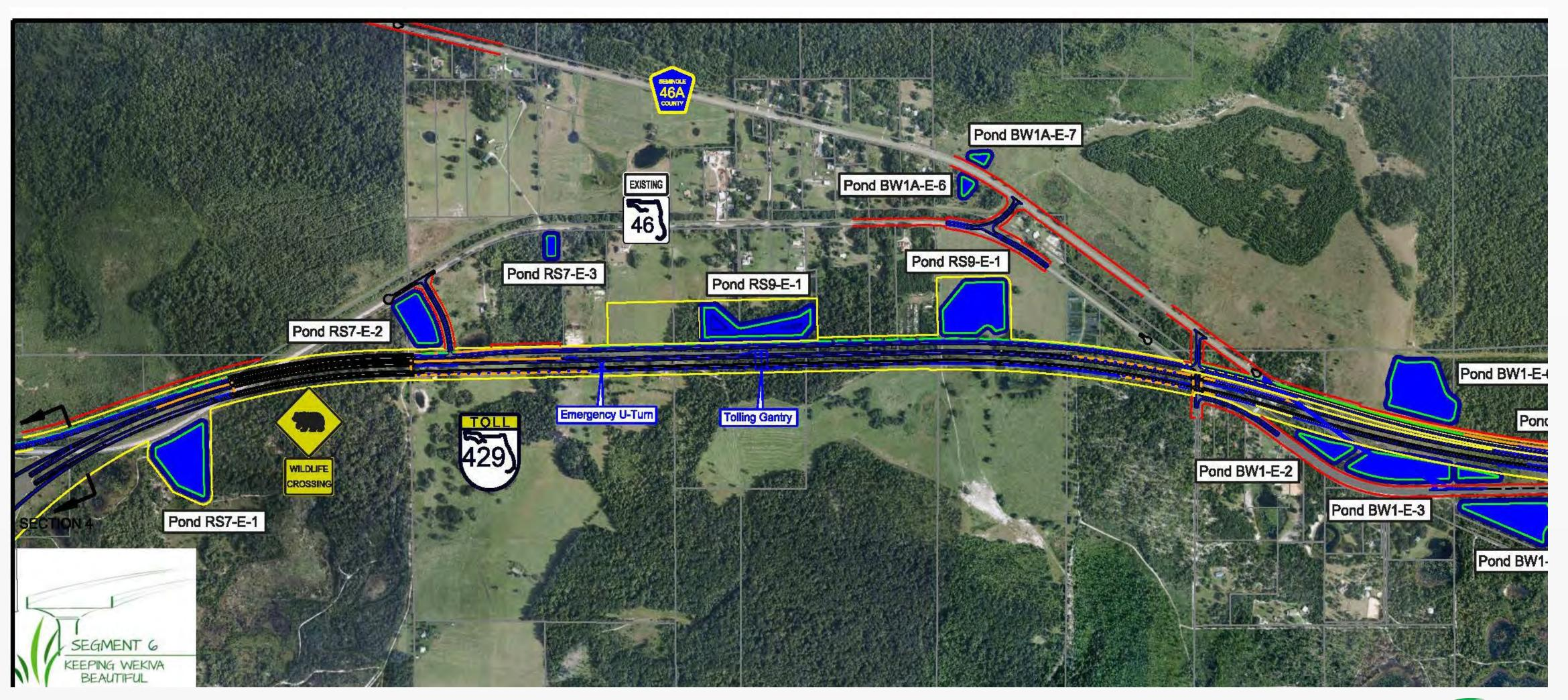




Section 5

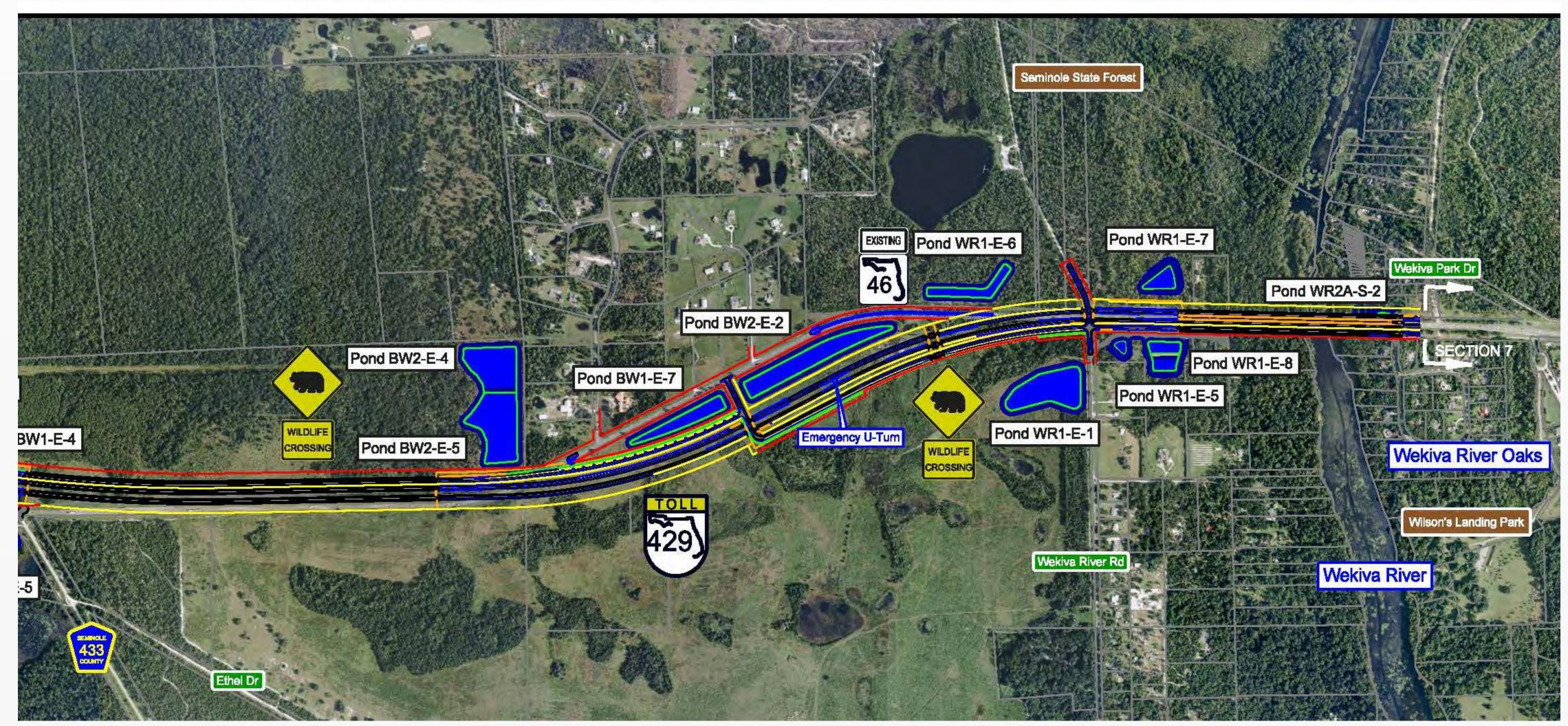


Section 6 - West





Section 6 - East





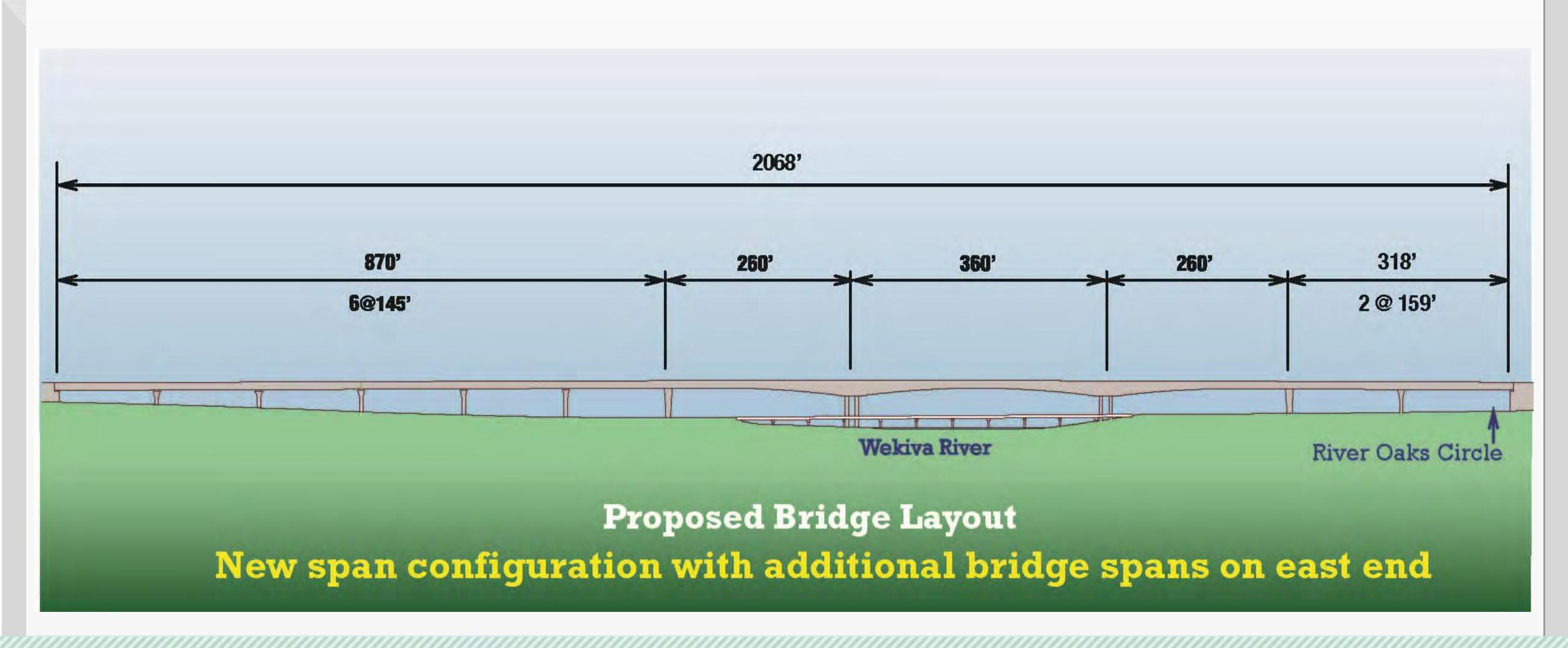
Wekiva River Bridge - Profile



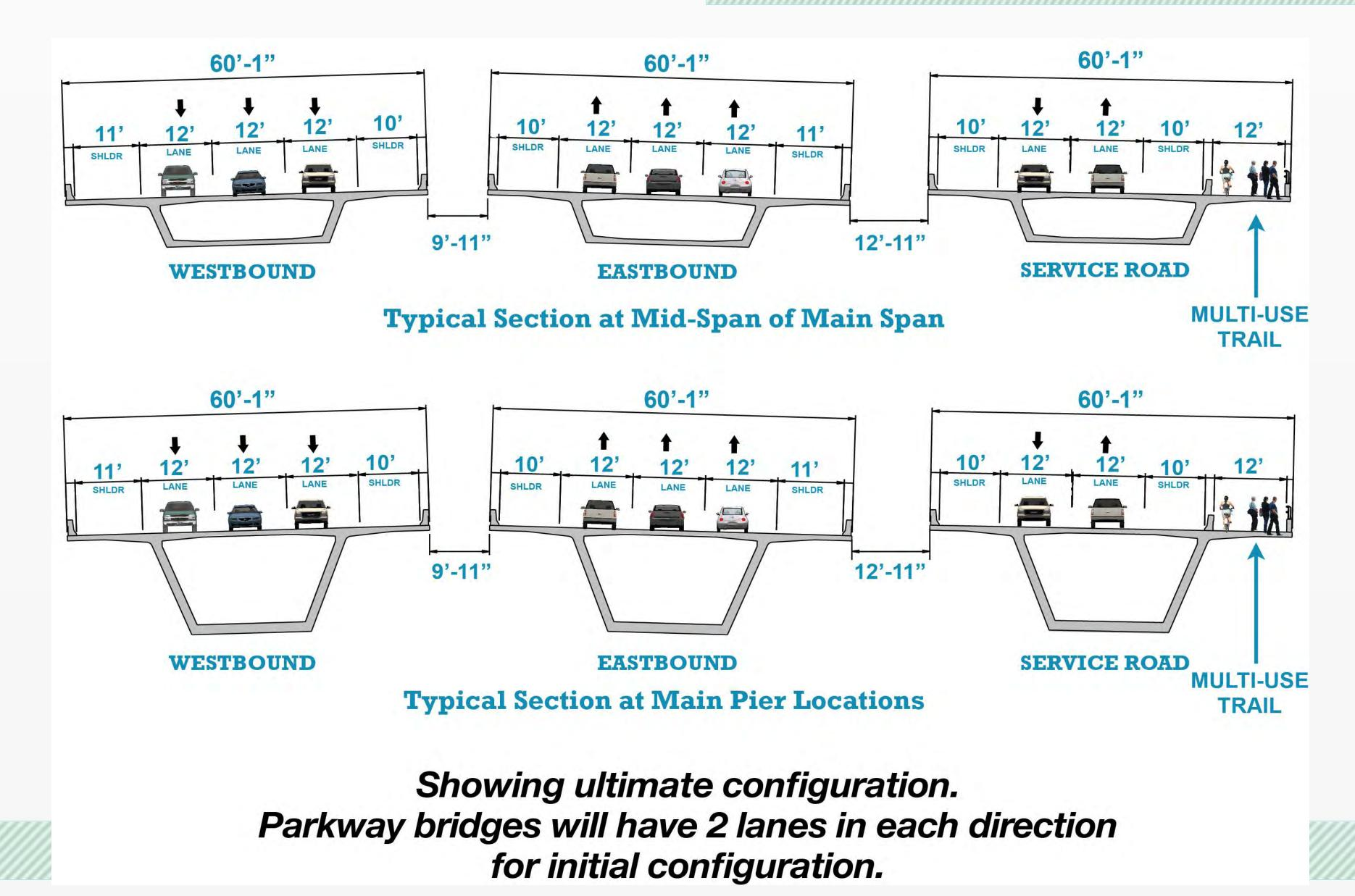
Wekiva River
Bridges –
River User's
View



Wekiva River Bridge - Layout



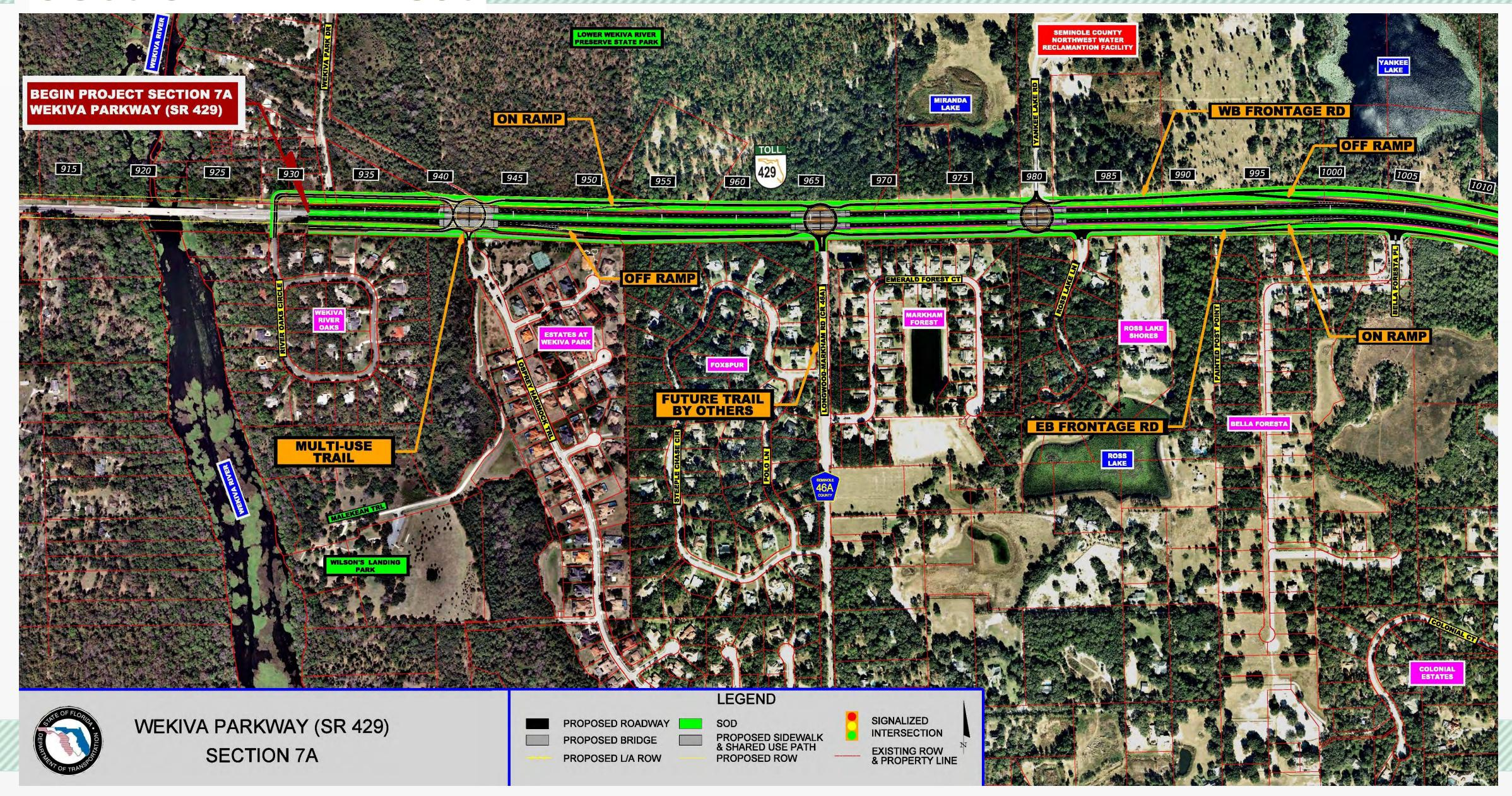
Wekiva River Bridge - Cross Sections



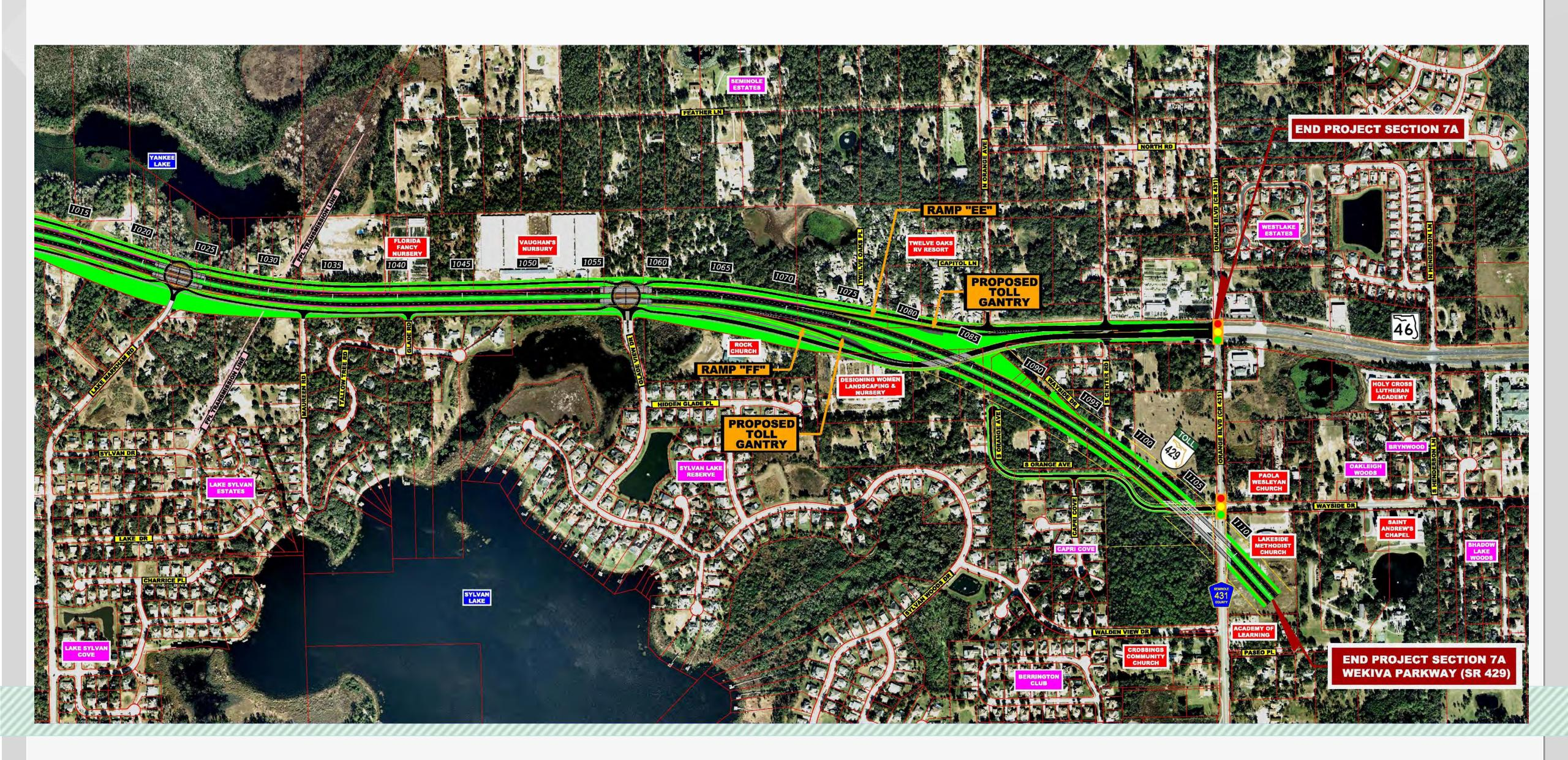
Wekiva River – Ped Rail



Section 7A - West



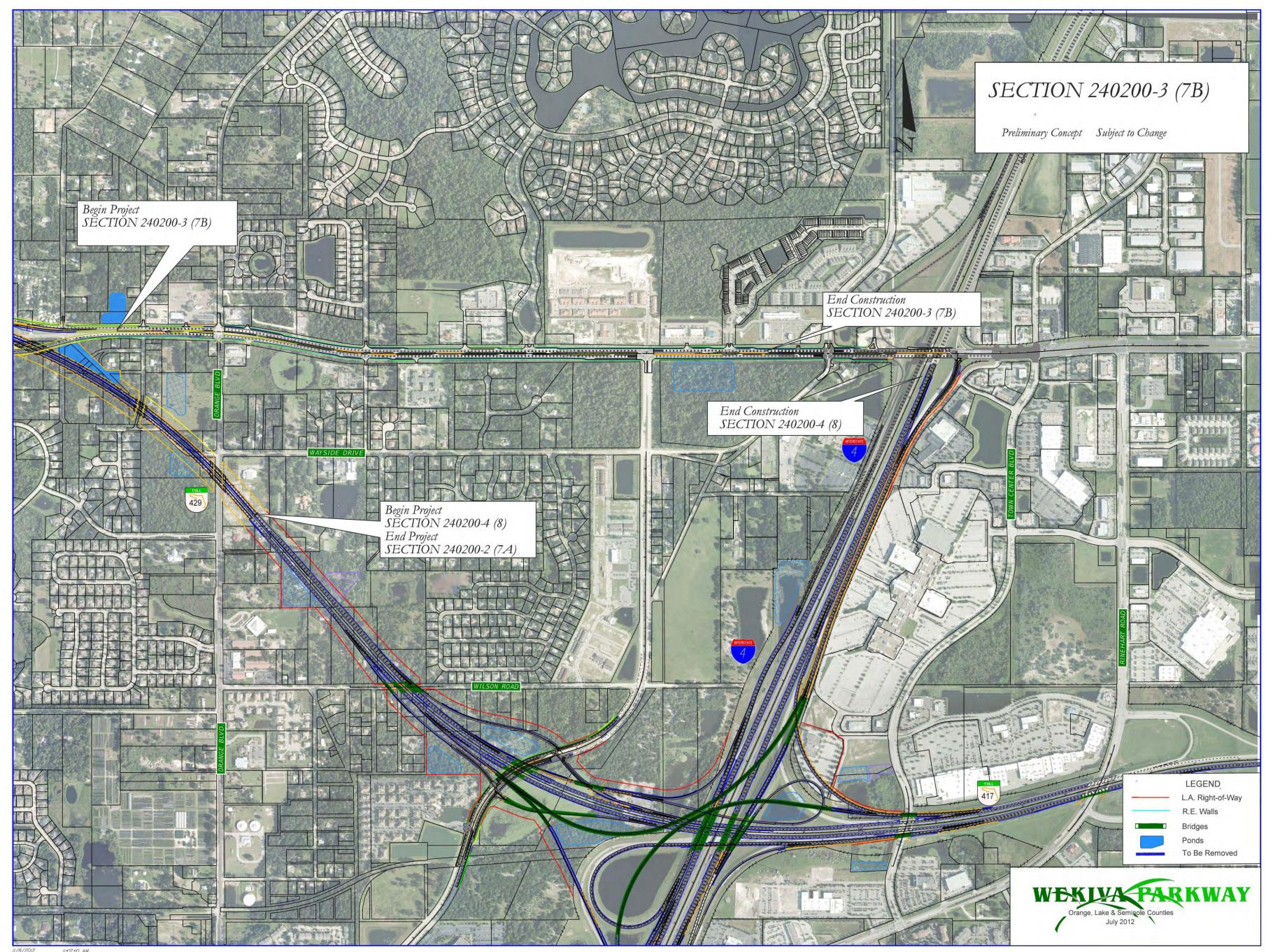
Section 7A - East



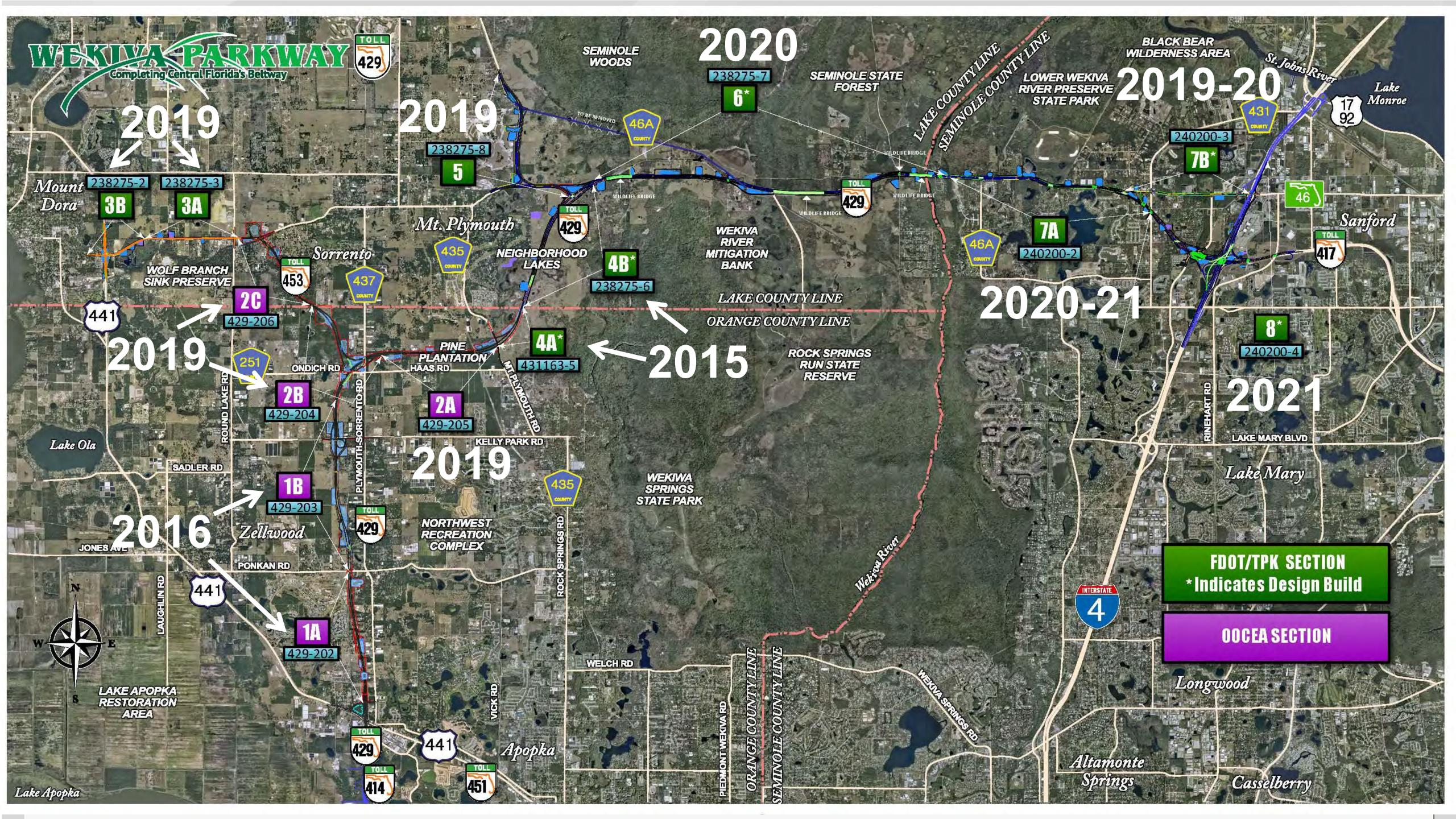
Section 7A – Roundabout Concept



Sections 7B & 8



11/8/2012 11:07:10 AM
T->PROJECTS\FDOT D5\Wekkya Line and Grade\Fxhibits\Fxhibits\section 7



What's Next?

- Final Design: Completion 2015
- Opportunities for Community Input

Public Meetings: Section 3A & 3B – June 24, 2014

Mount Dora Comm. Ctr., 6 p.m. - 8 p.m.

Section 7A - Fall 2014

Community Presentations

Updates & Comments via Website: www.wekivaparkway.com

- First Section (4A & 4B) Open to Traffic Early 2015
- First OOCEA Sections Begin Construction Early 2015









For More Information:

Mary Brooks

Public Involvement Coordinator

C: 407-694-5505

E: Info@wekivaparkway.com

W: www.wekivaparkway.com

