


A Regional Transportation Solution

Sylvan Lake Reserve HOA Board Jan. 20, 2015



CENTRAL FLORIDA AUTHORITY















Project Description

- \$1.6 Billion Completion of Central Florida's Beltway
- 25-mile Toll Road
- Non-Toll Road Improvements:
 - Improving SR 46 in Lake & Seminole Counties
 - Rebuilding the US 441/SR 46 Interchange in Mount Dora
 - Relocating CR 46A to Improve Wildlife Connectivity Parallel Service Roads in East Lake & Seminole Counties
- Multi-use Trail (Parts of East Lake & Seminole Counties)







All Electronic Tolling (AET)

- First in Central Florida
- No Toll Plazas No Cash
- Enhances Safety
- Maximizes Convenience
- AET Info on Website







- Reduces Noise
 & Pollution
- Improves Mobility
- Saves Money










Protecting Nature

- Wekiva River: Outstanding Florida Water & **National Wild & Scenic River**
- Authorized by the 2004 Wekiva Parkway and Protection Act
 - Setting Aside More than 3,400 Acres for Conservation
 - Largely Elevated to Reduce Accidents Between **Vehicles & Wildlife**
 - Several Wildlife Bridges
 - Few Interchanges (Reduce Development)

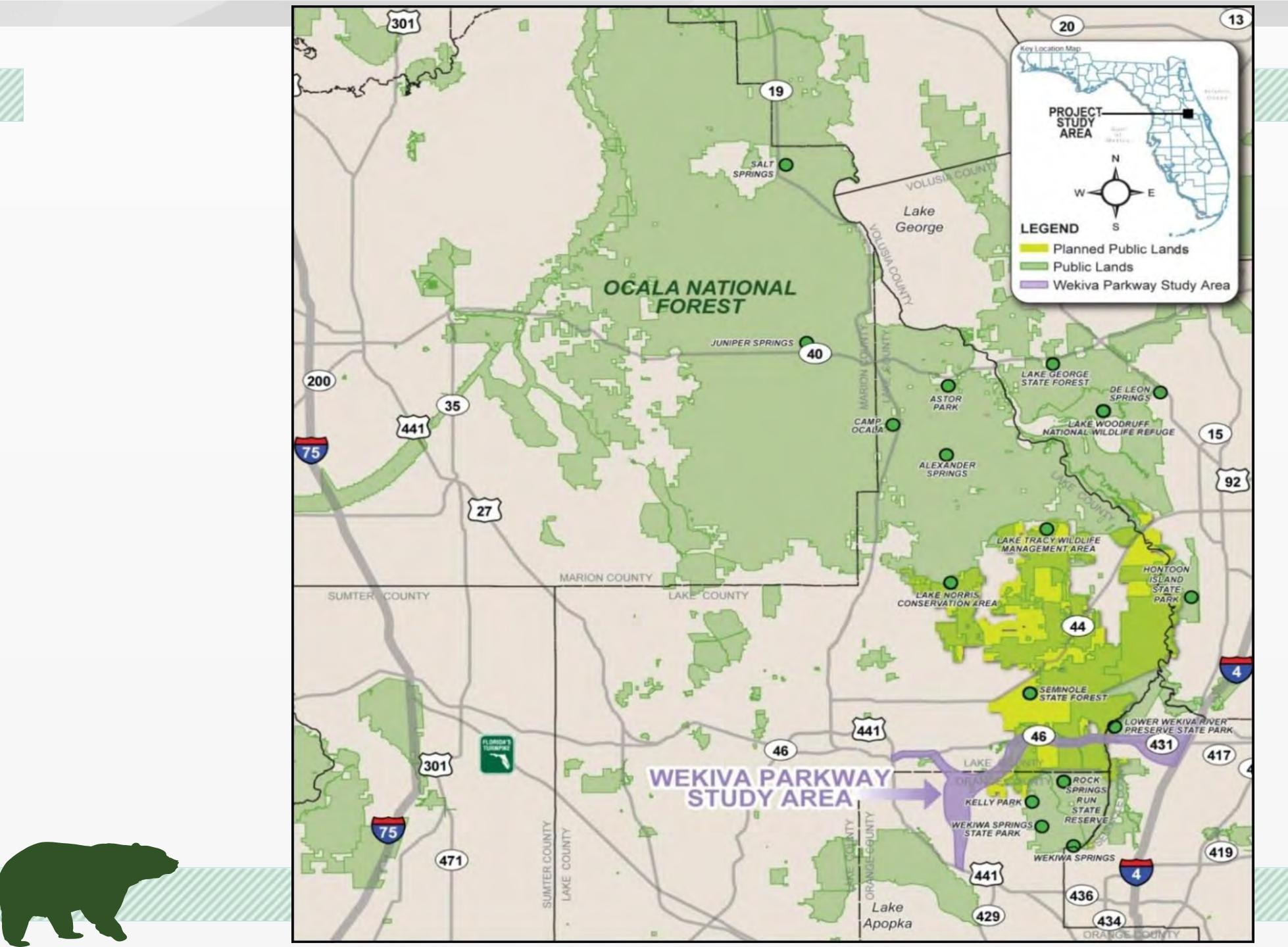
















Wekiva Parkway Trail

10 Miles

Concurrent: Sections 5, 6 & 7A ✓ 2017-2021

Separate: Sections 4A & 4B ✓ 2017-2018

Connections:

✓ West Orange Trail Extension

- ✓ Lake-Wekiva Trail (Planned)
 - **Seminole-Wekiva Trail Extension**



WEKLVA PARKWAY



PROJECT ECONOMIC IMPACT

Construction Related Jobs Supporting Industries Jobs Induced Employment Jobs

*Estimated Total Jobs

*Job Multiplier Source: Federal Highway Administration (FHWA) Employment Impacts of Highway Infrastructure Investment; Updated March 2010

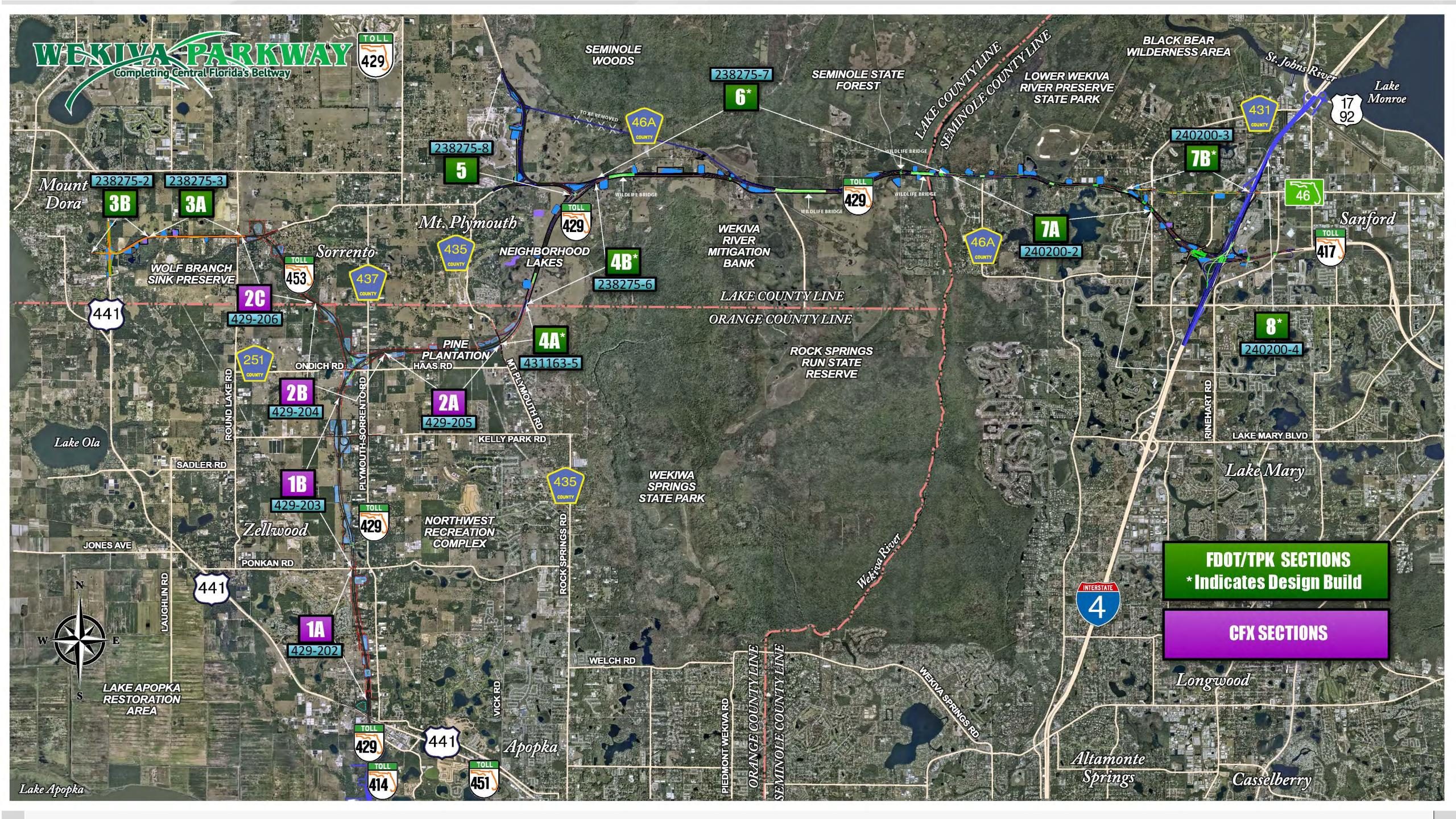
At an estimated cost of \$1.6 Billion for Engineering & Construction, the Wekiva Parkway is Projected to Provide:

12,272 5,570 17,983

35,825







Design
Status

SECTION

1A	
1B	
2A	
2B	
2C	
3A	
3B	
5	
6	
7A	
7 B	
8	

MILESTONE	SUBMITTAL SCHEDULE
100%	July 2014
100%	June 2014
100%	June 2014
100%	March-April 2014
100%	January 2015
100%	December 2014
90%	January 2015
90%	December 2014
60%	February-March 2015
60%	February 2015
Design Starts 2016	Construction 2018
Design-Build	Construction 2018





Wekiva Parkway (SR 429) Schedule*

	2012	2013	2014	2015	2016	2017	2018	2019	2020	2021
Section 1A - OOCEA	01 02 08 04	01 02 03 04	Q1 Q2 Q3 Q4	01 02 03 04	01 02 03 04	Q1 Q2 Q3 Q4	01 02 03			
Final Design										
Right of Way										
Construction										
Section 1B - OOCEA										
Final Design										
Right of Way										
Construction										
Section 2B - OOCEA										
Final Design		1								
Right of Way										
Construction										
Section 2A - OOCEA										
Final Design		P								
Right of Way				P T F						
Construction										
Section 2C - OOCEA								TTT	TT	
Final Design										
Right of Way										
Construction										
Section 3A - FDOT										
Final Design										
Right of Way										
Construction										
Section 3B - FDOT										
Final Design		9 E	F							
Right of Way										
Construction										
Section 4A* & 4B* - FDOT										
Design-Build										
Section 5 - FDOT										
Final Design		-								
Right of Way										
Construction										
Section 6* - FDOT										
Preliminary Design										
Right of Way										
Design-Build										
Section 7A - FDOT										
Final Design										
Right of Way										
Construction										
Section 7B - FDOT									TT	
Design										
Construction										
Section 8* - FDOT										
Right of Way										
Design-Build										



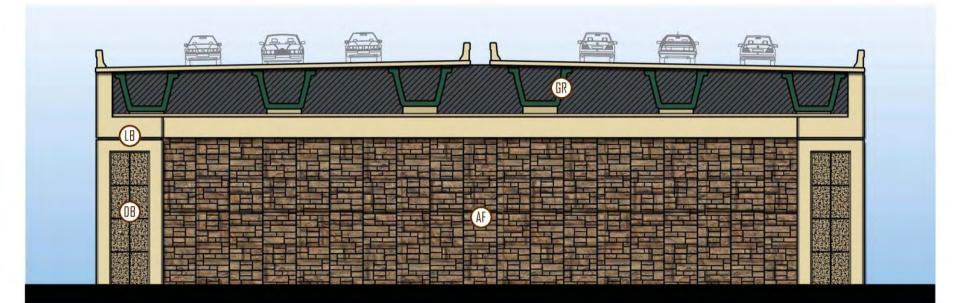


Central Florida Expressway Authority Sections



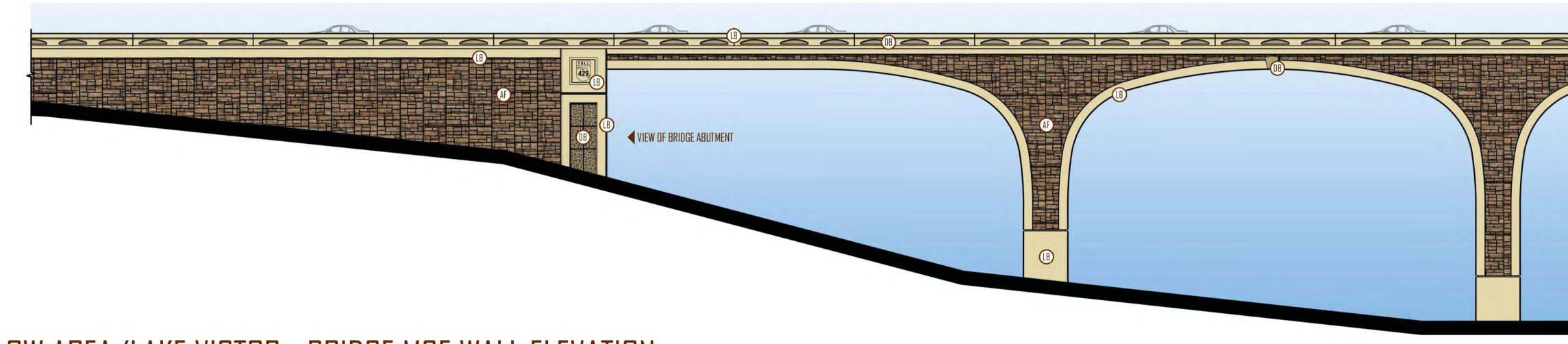


LOW AREA/LAKE VICTOR BRIDGE MSE WALL ABUTMENT ELEVATION NOT TO SCALE

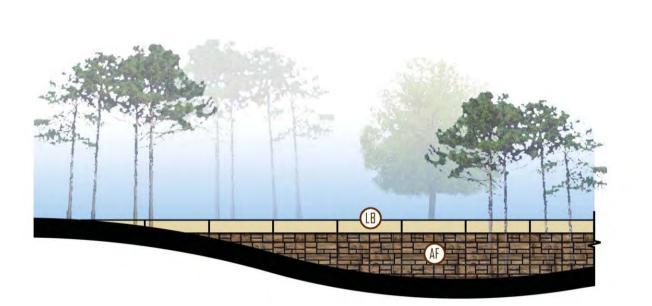


LOW AREA/LAKE VICTOR - BRIDGE MSE WALL ELEVATION NOT TO SCALE

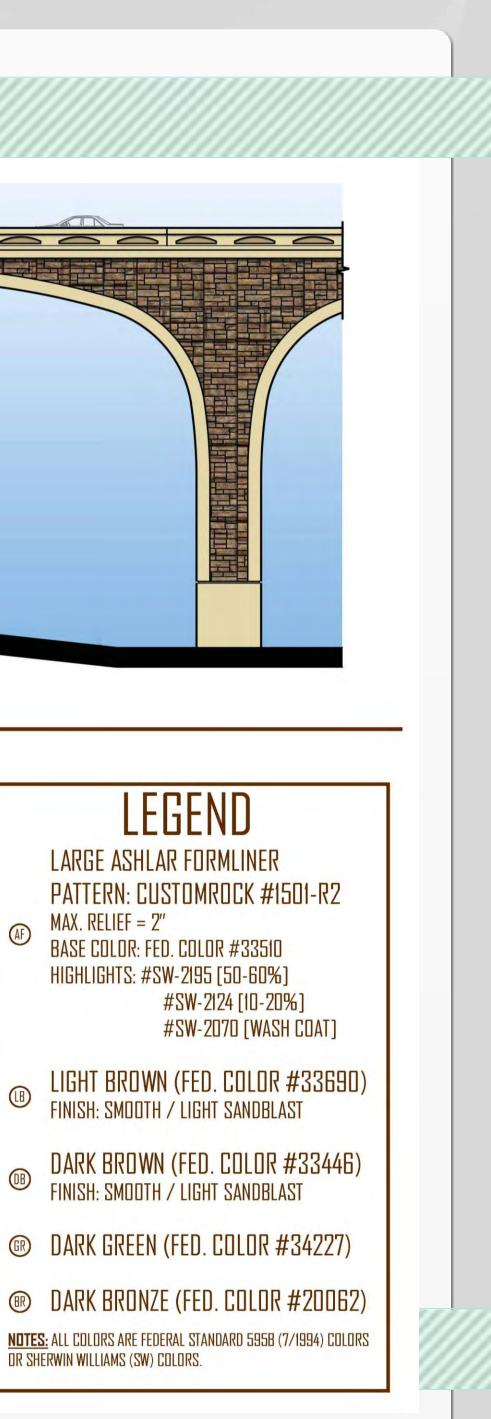
Aesthetics Plans







TIERED / LANDSCAPE WALL NOT TO SCALE

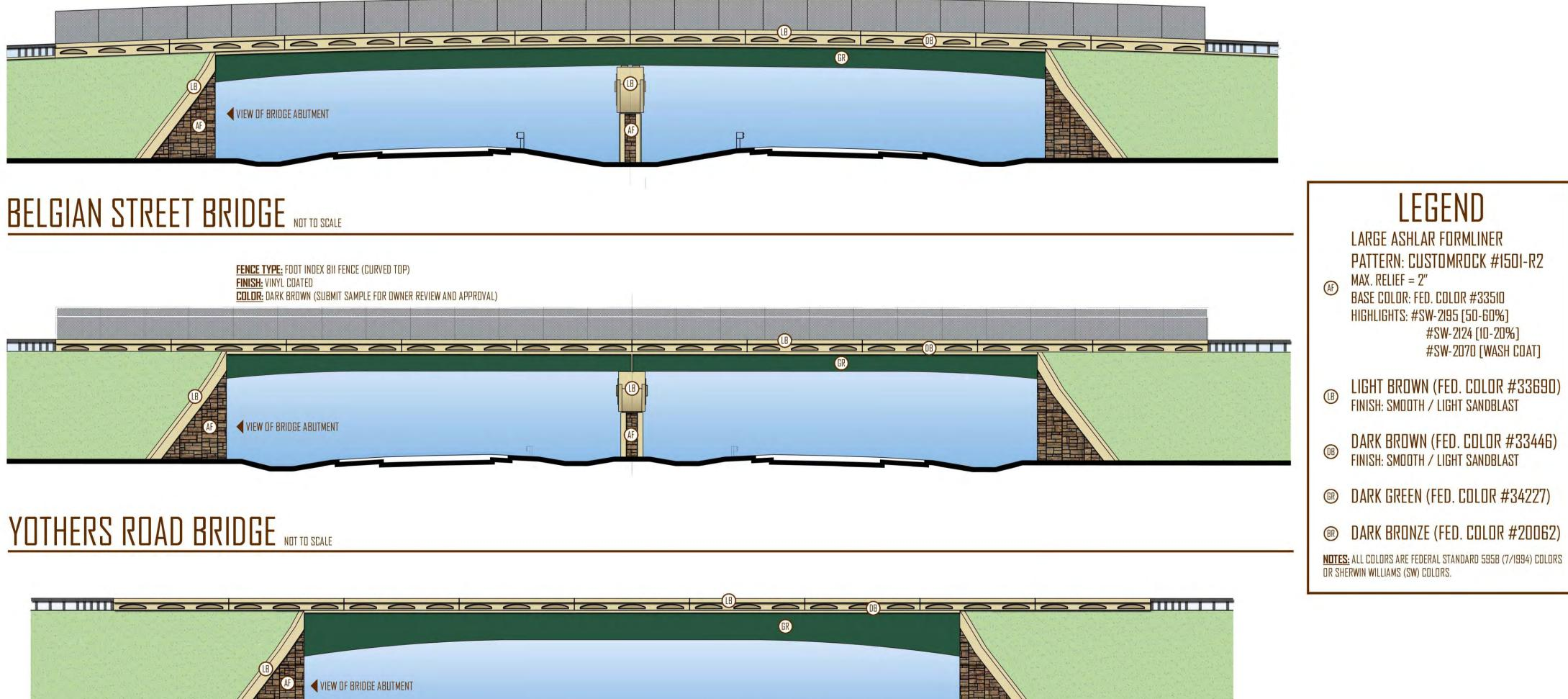


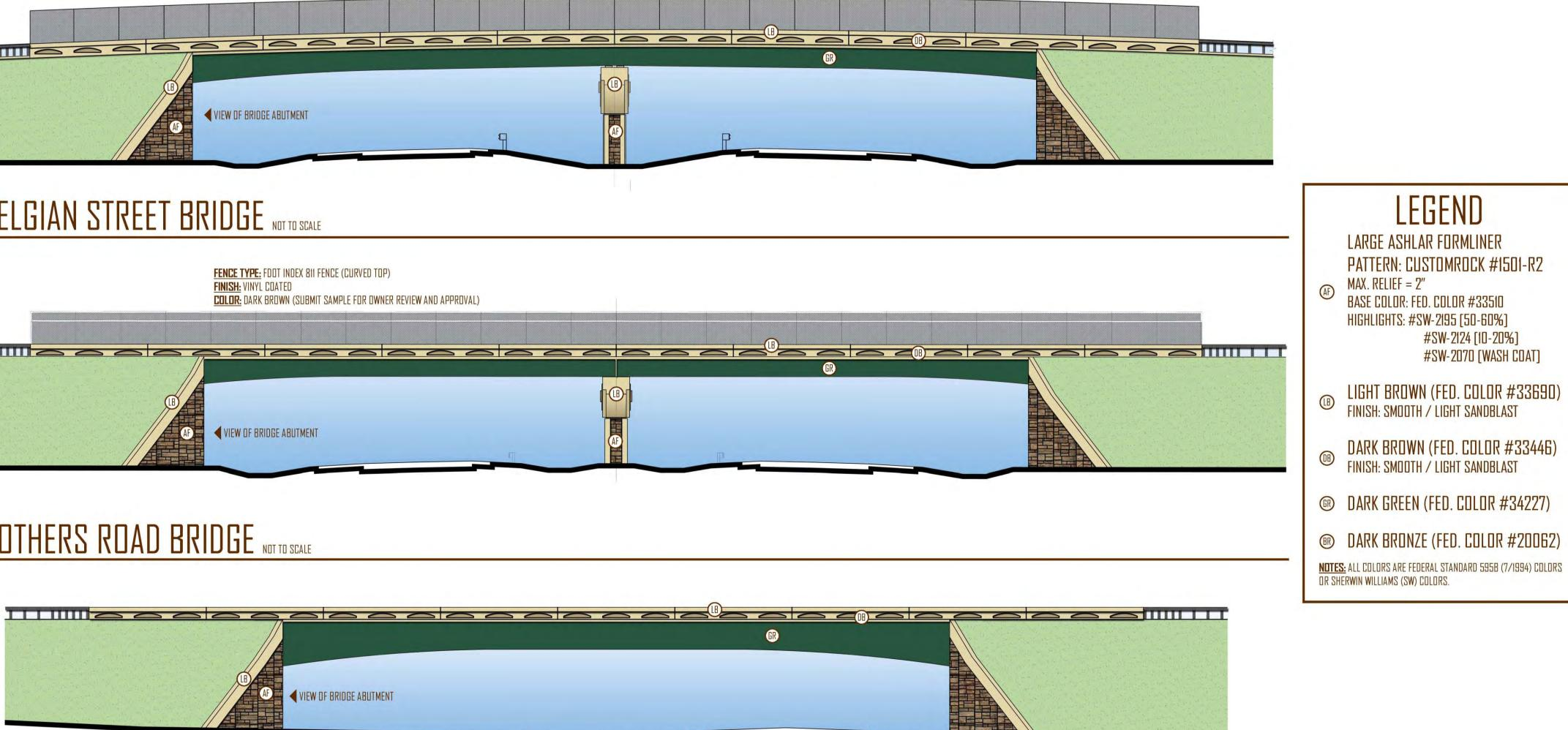


Aesthetics Plans

FENCE TYPE: FOOT INDEX 810 FENCE (VERTICAL) FINISH: VINYL COATED


COLOR: DARK BROWN (SUBMIT SAMPLE FOR OWNER REVIEW AND APPROVAL)





KELLY PARK ROAD BRIDGE NOT TO SCALE





CFX Sections 1A & 1B Update



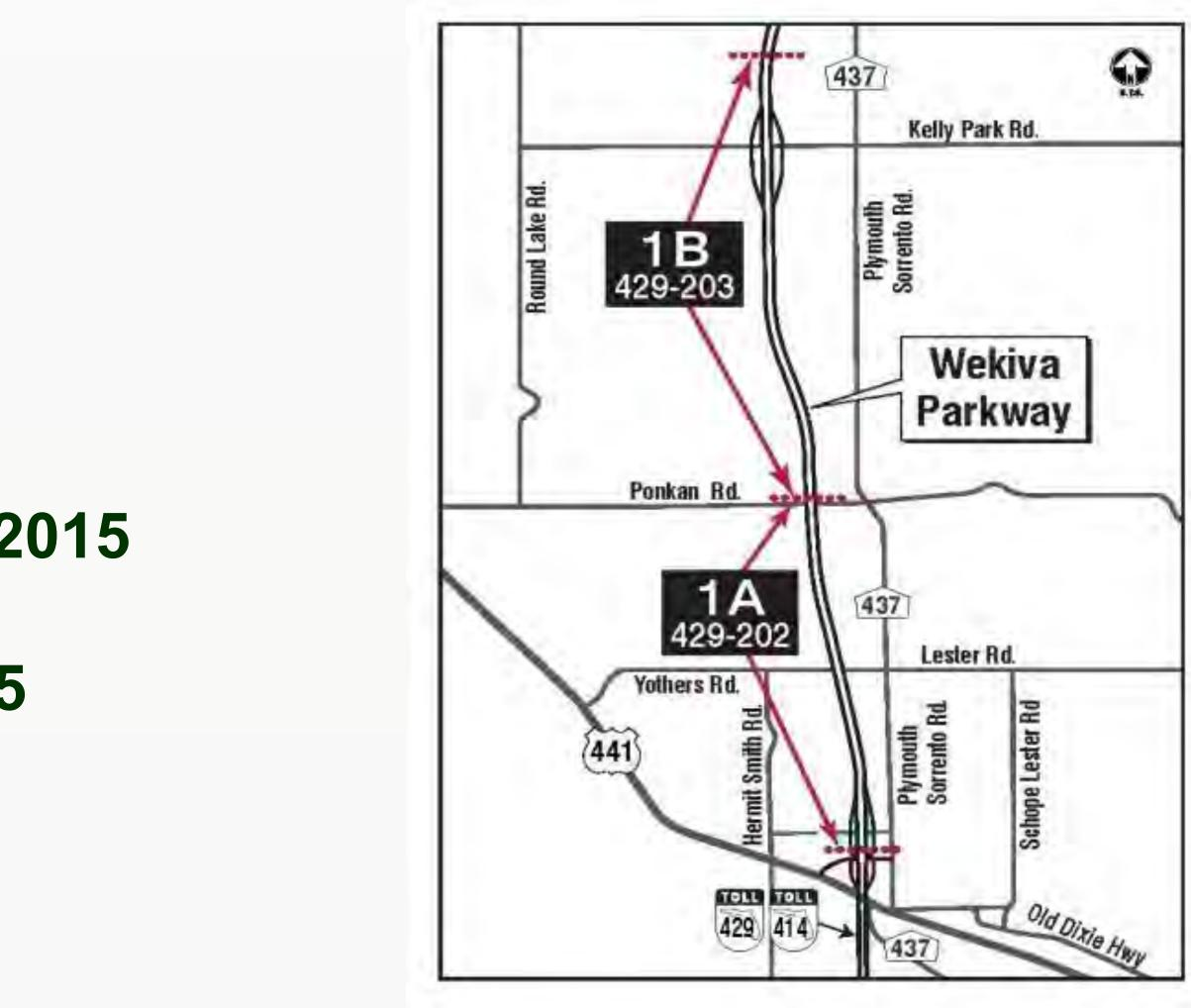
✓ Design Complete

✓ CEI Procurement Underway

✓ Ad for Contractor Bids – Spring 2015

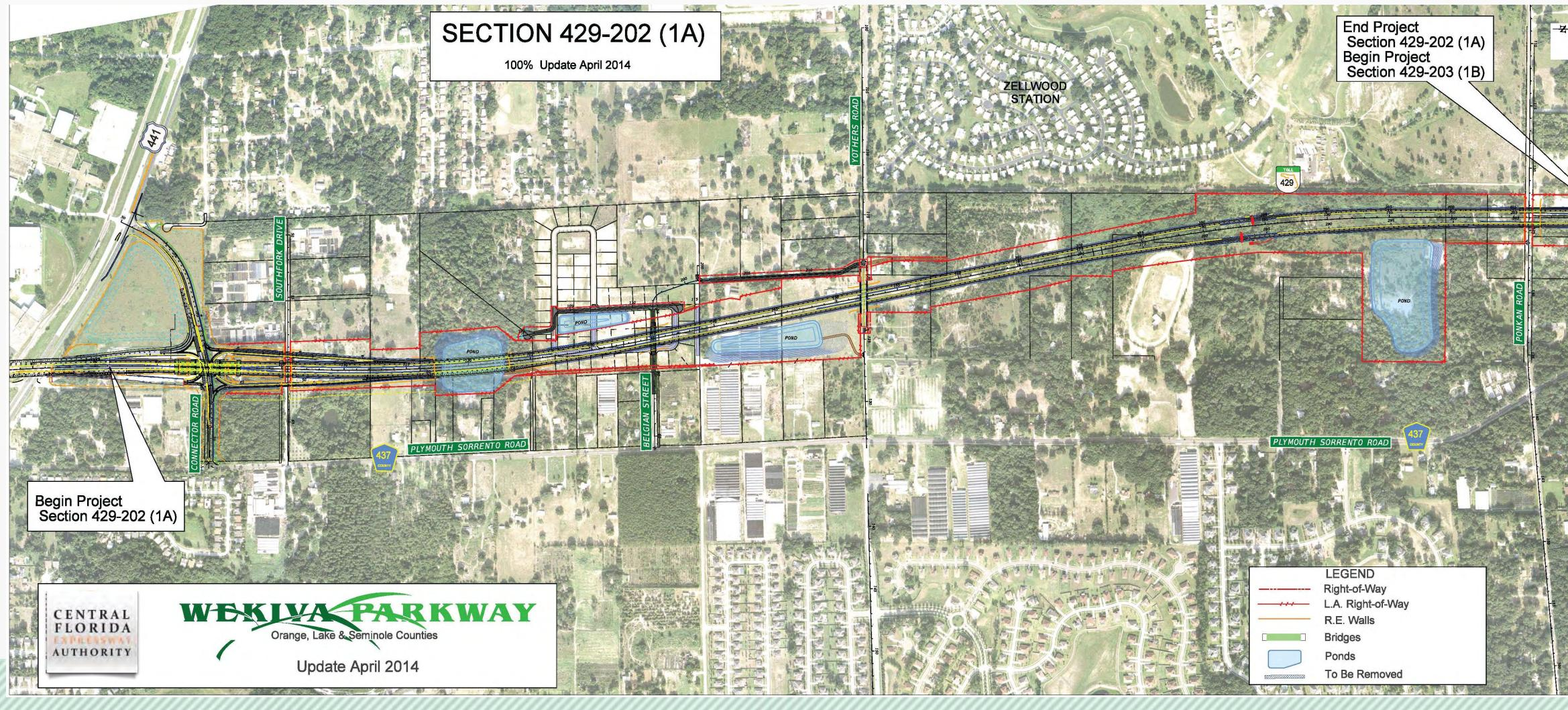
✓ Construction Start: Summer 2015





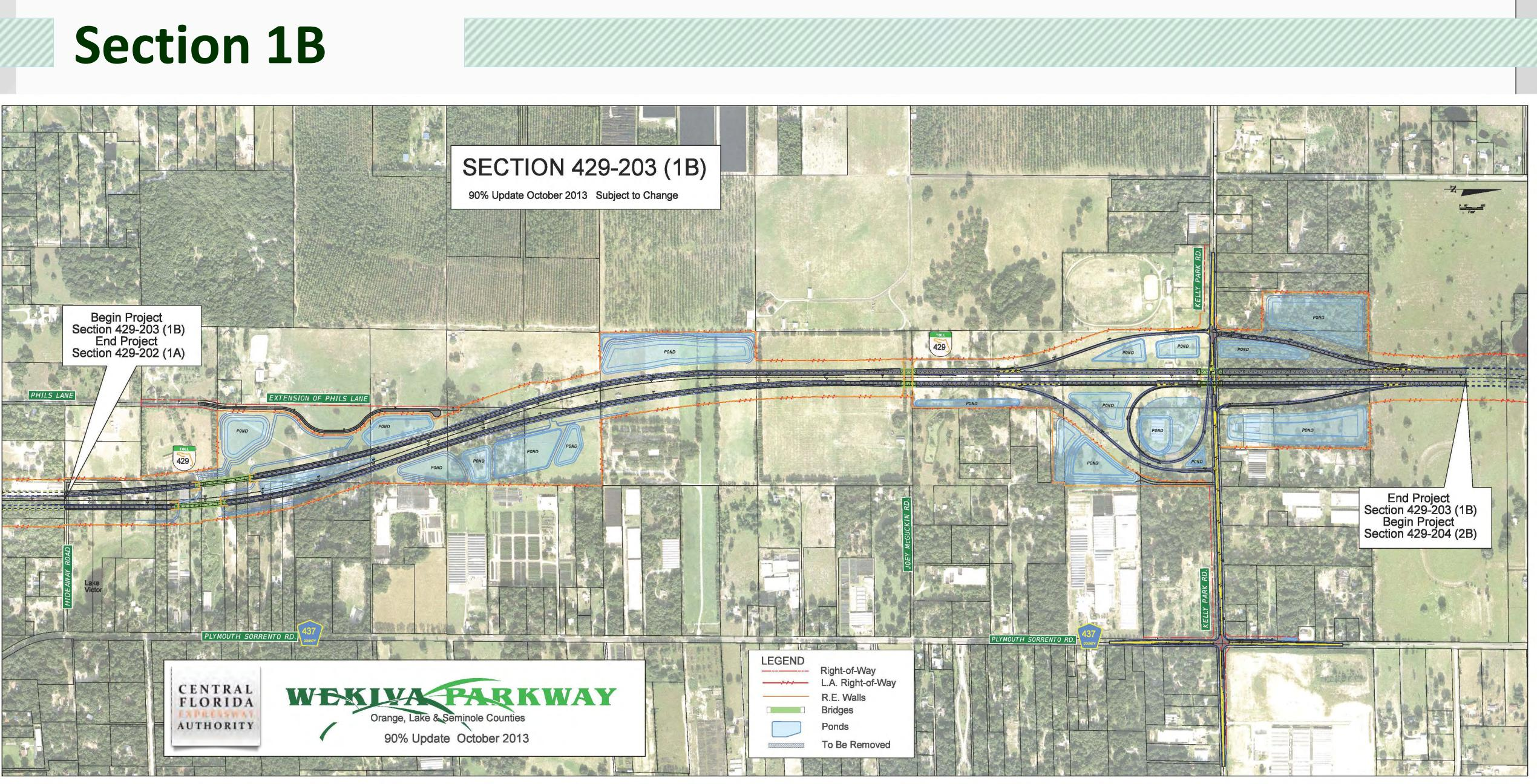


Section 1A











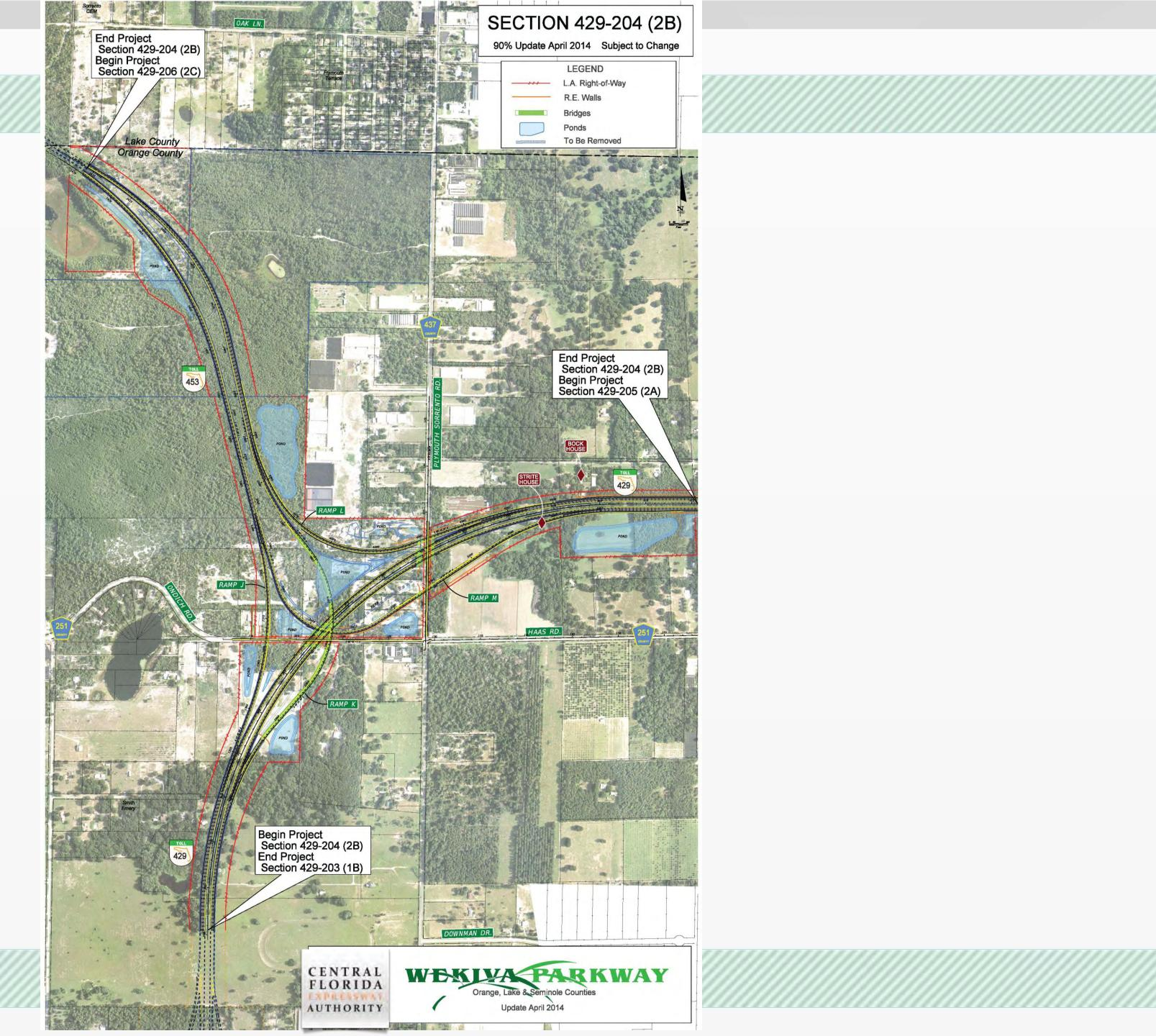
• March-April –


100% Design Complete

2017 – Construction

Start

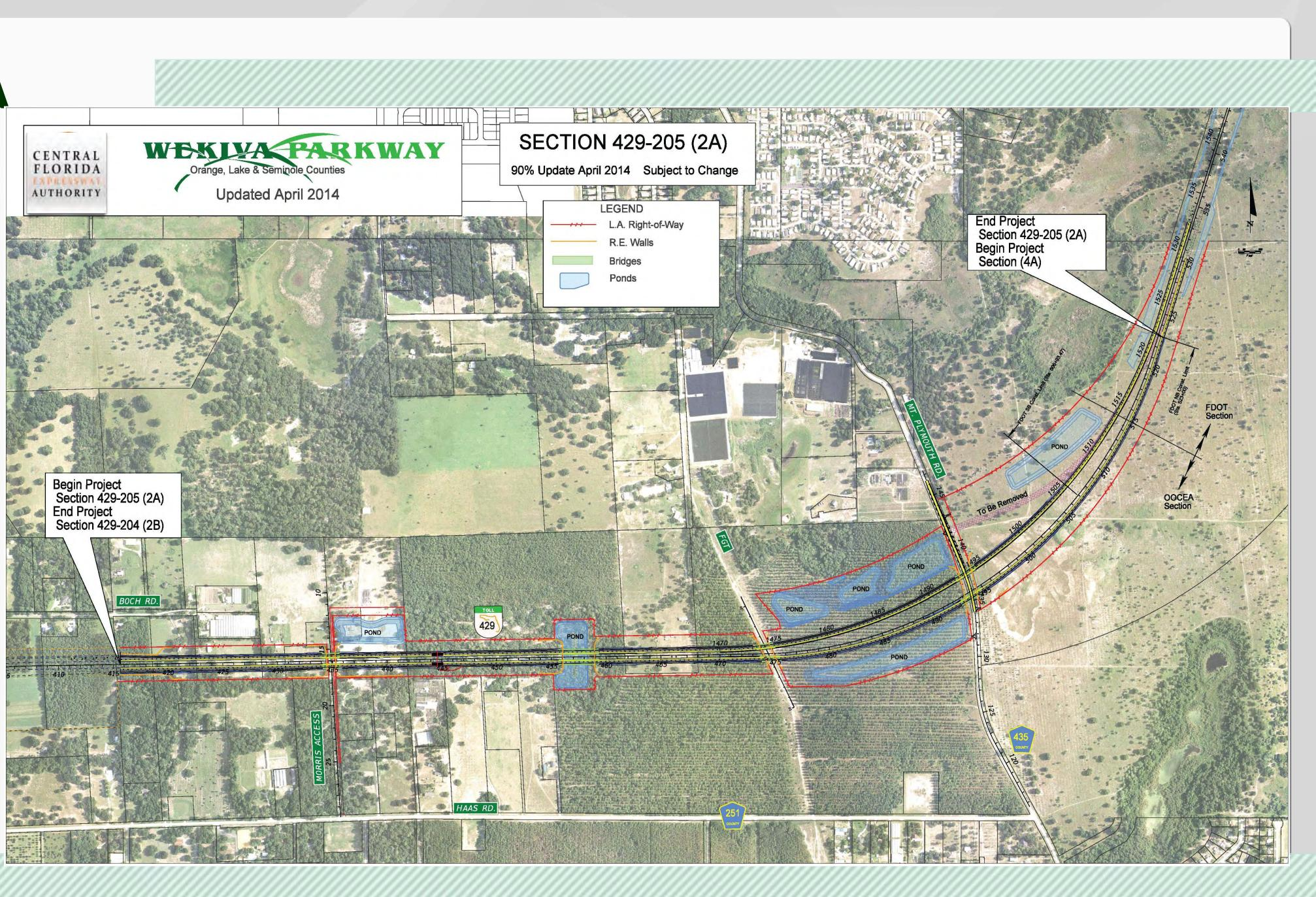






Section 2A

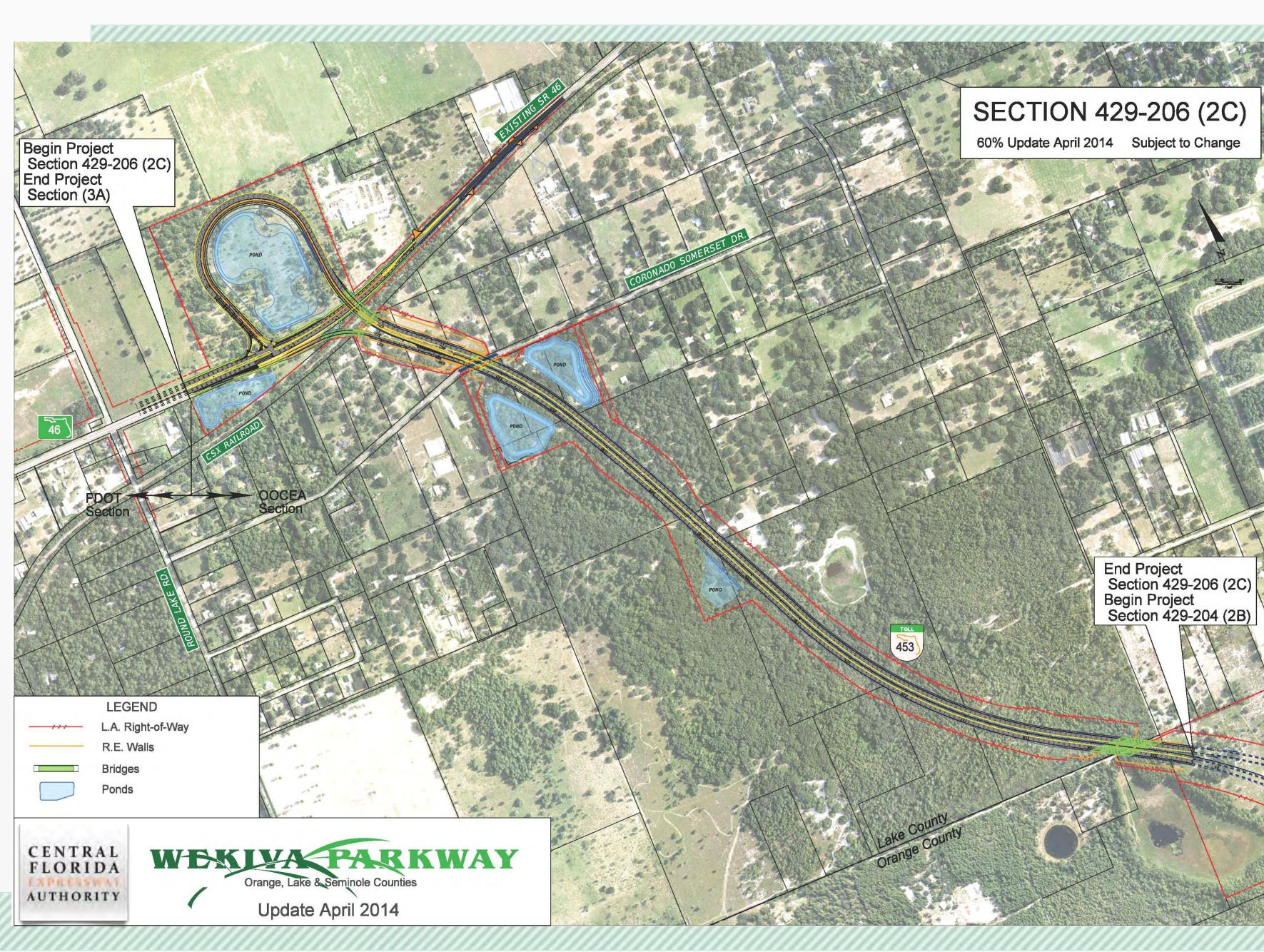
- June: Design
 100% Complete
- 2017: Start
 Construction






Section **2C**

- Jan. 2015 100% Design Complete
- 2017 Start
- Construction



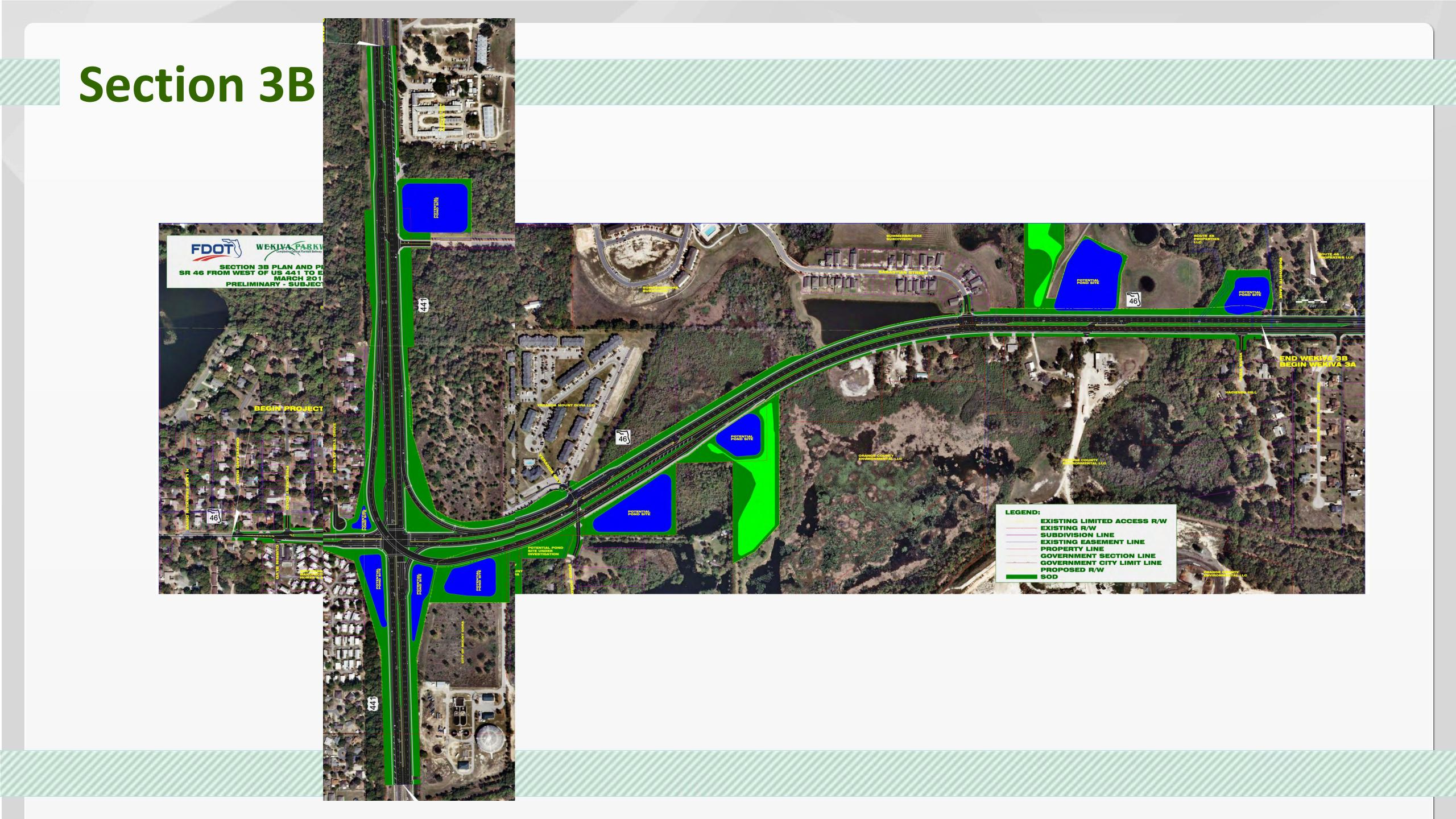




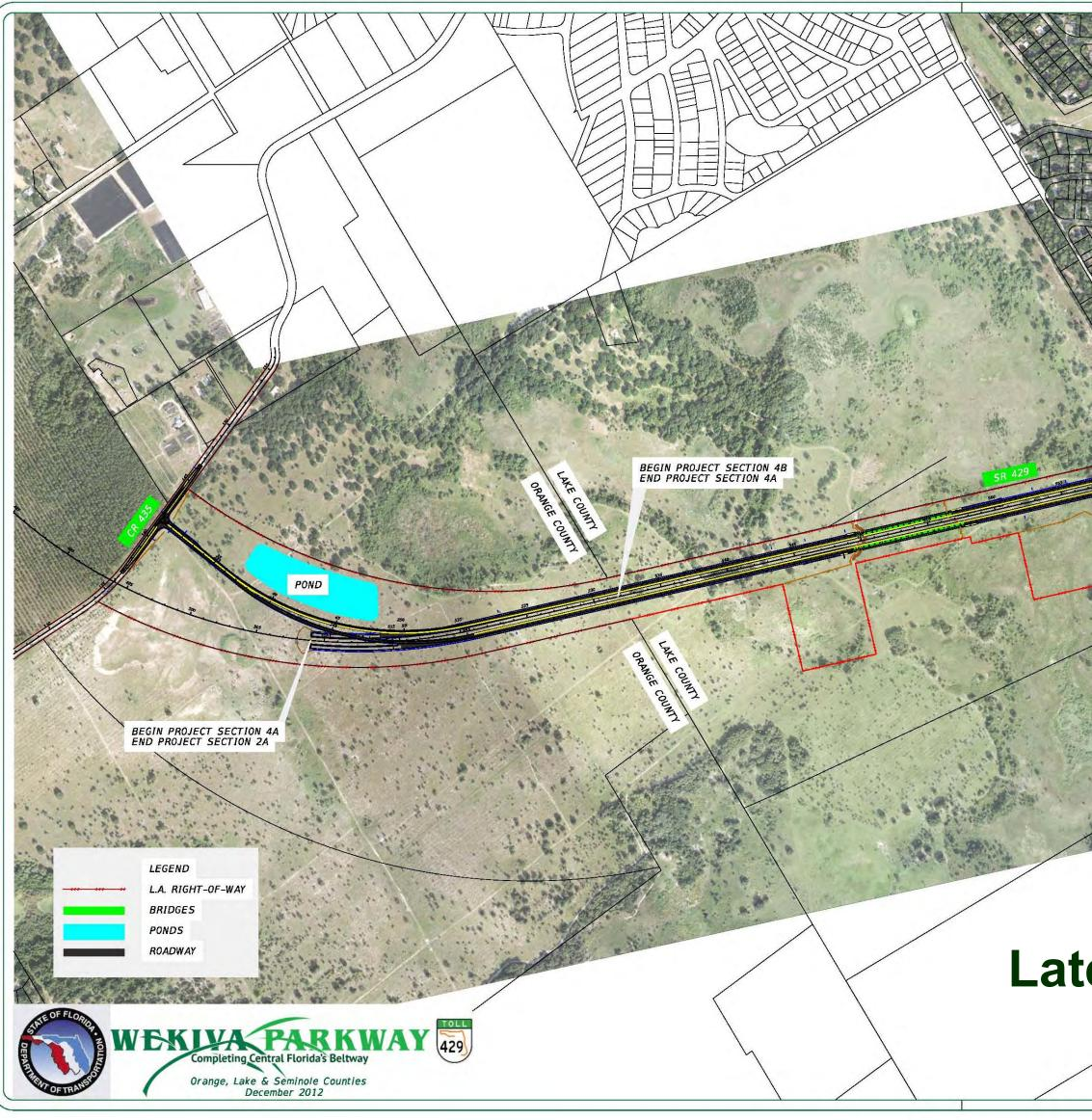


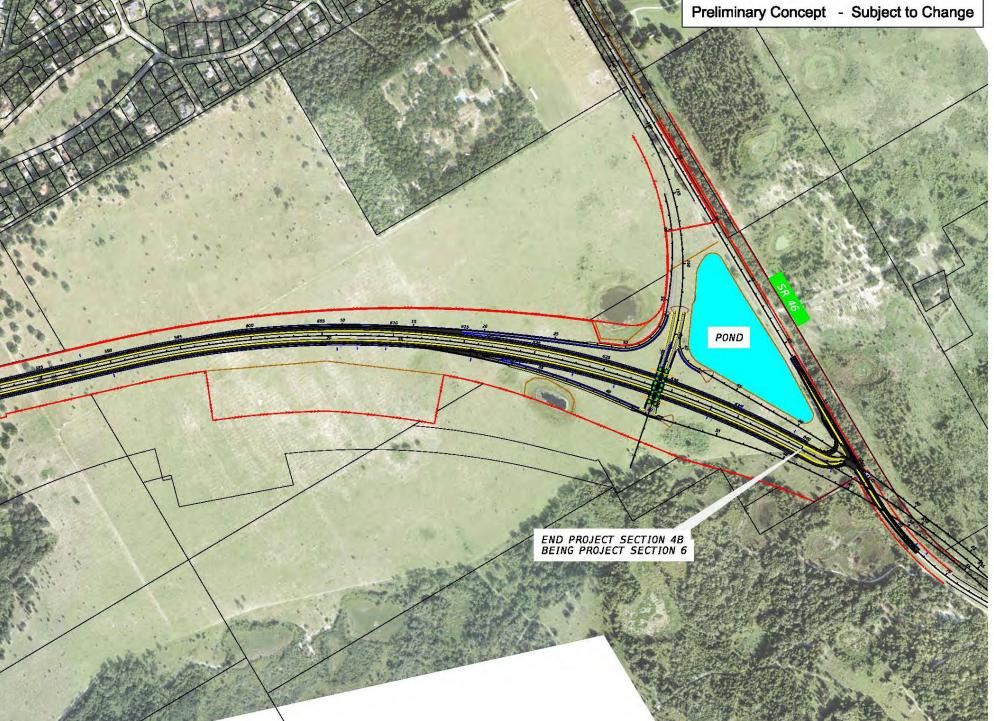
FDOT Sections





Section 4A & 4B






SECTION 4

Early 2015 – SR 46 Lane Closures

POND

Late Spring 2015 – Construction Complete

Future Trail




Sections 4A & 4B




Pavement, street lights and wildlife fencing on Section 4A near CR 435 (Mt Plymouth Road)













Sections 4A & 4B

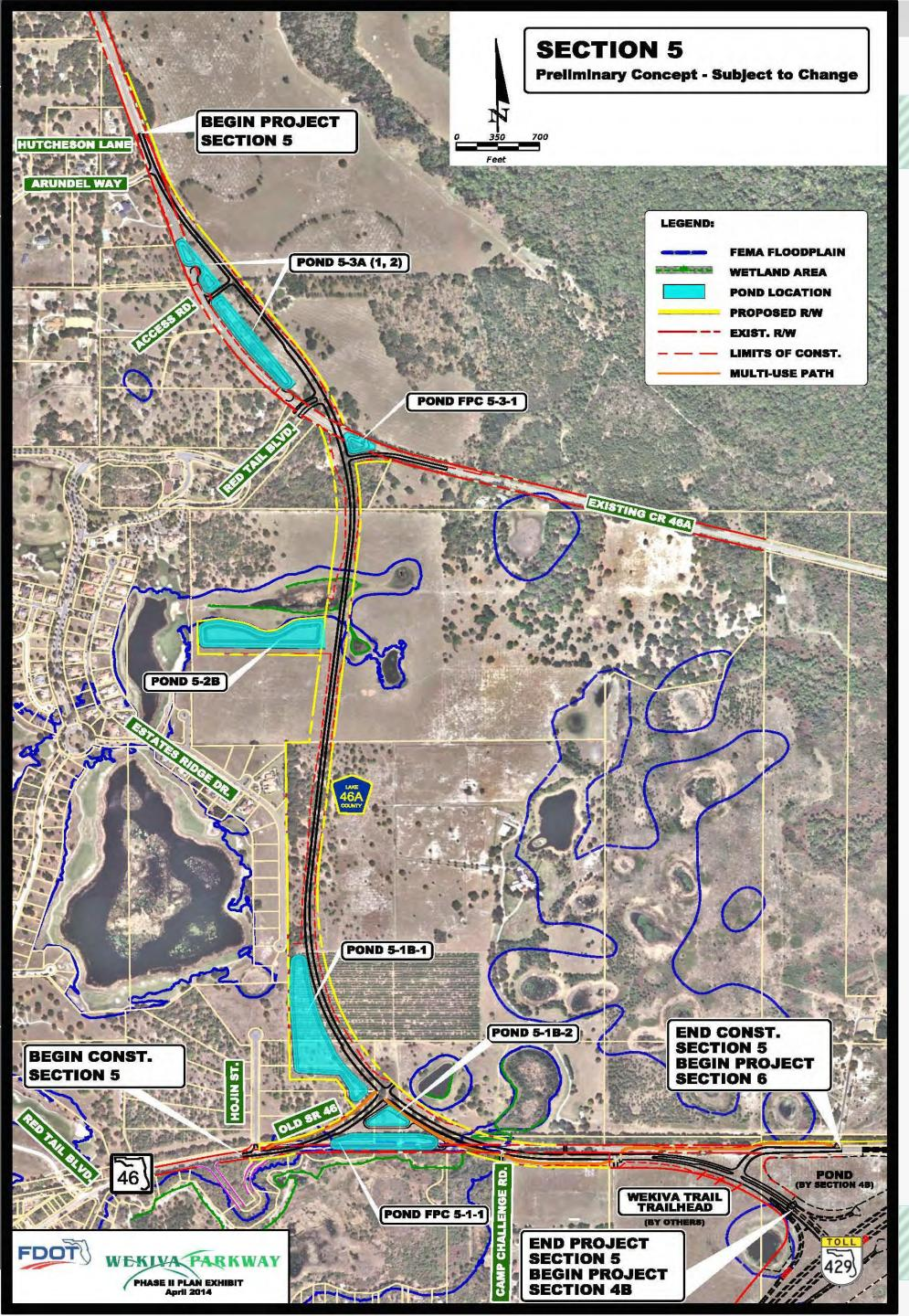










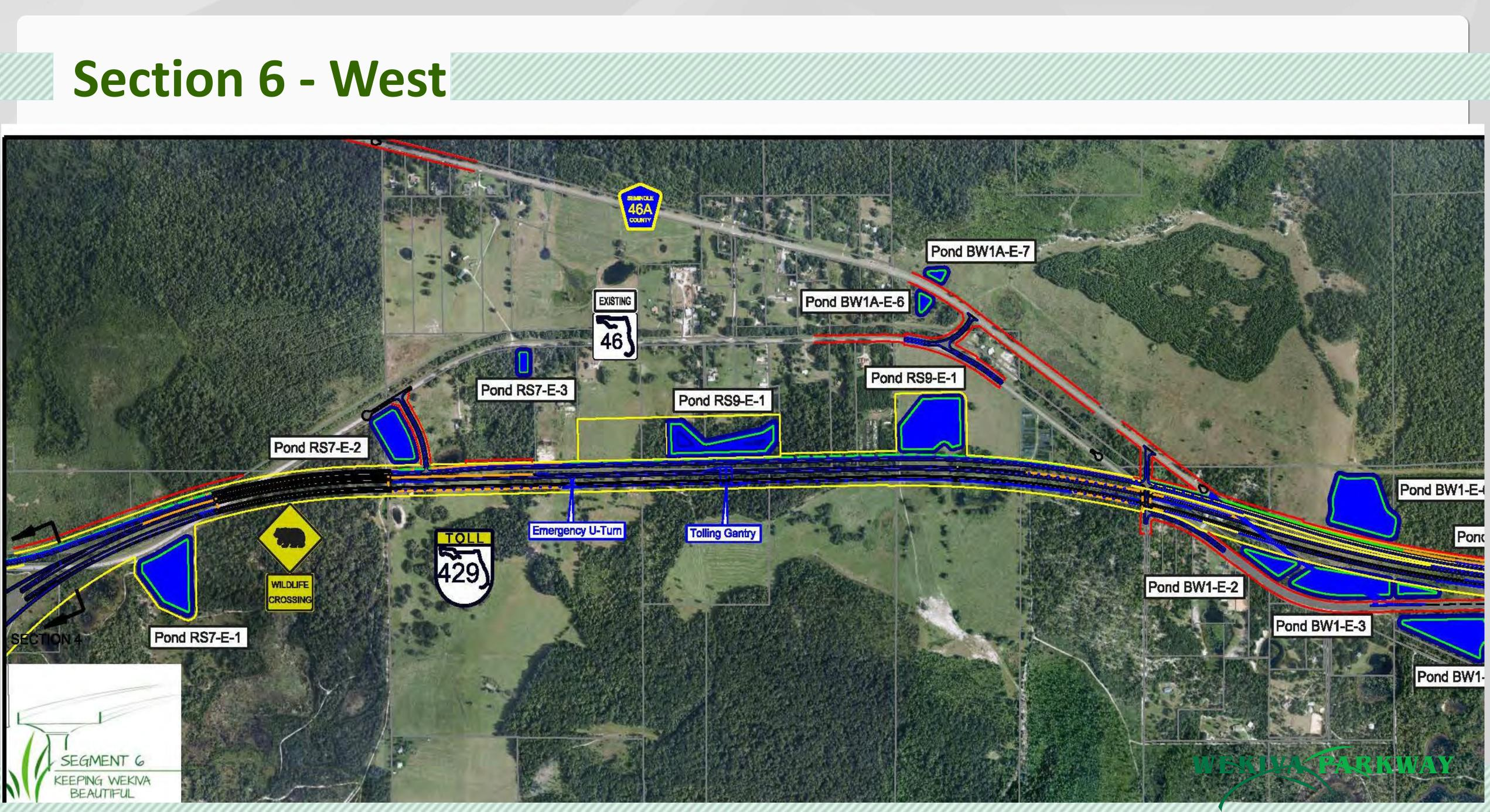


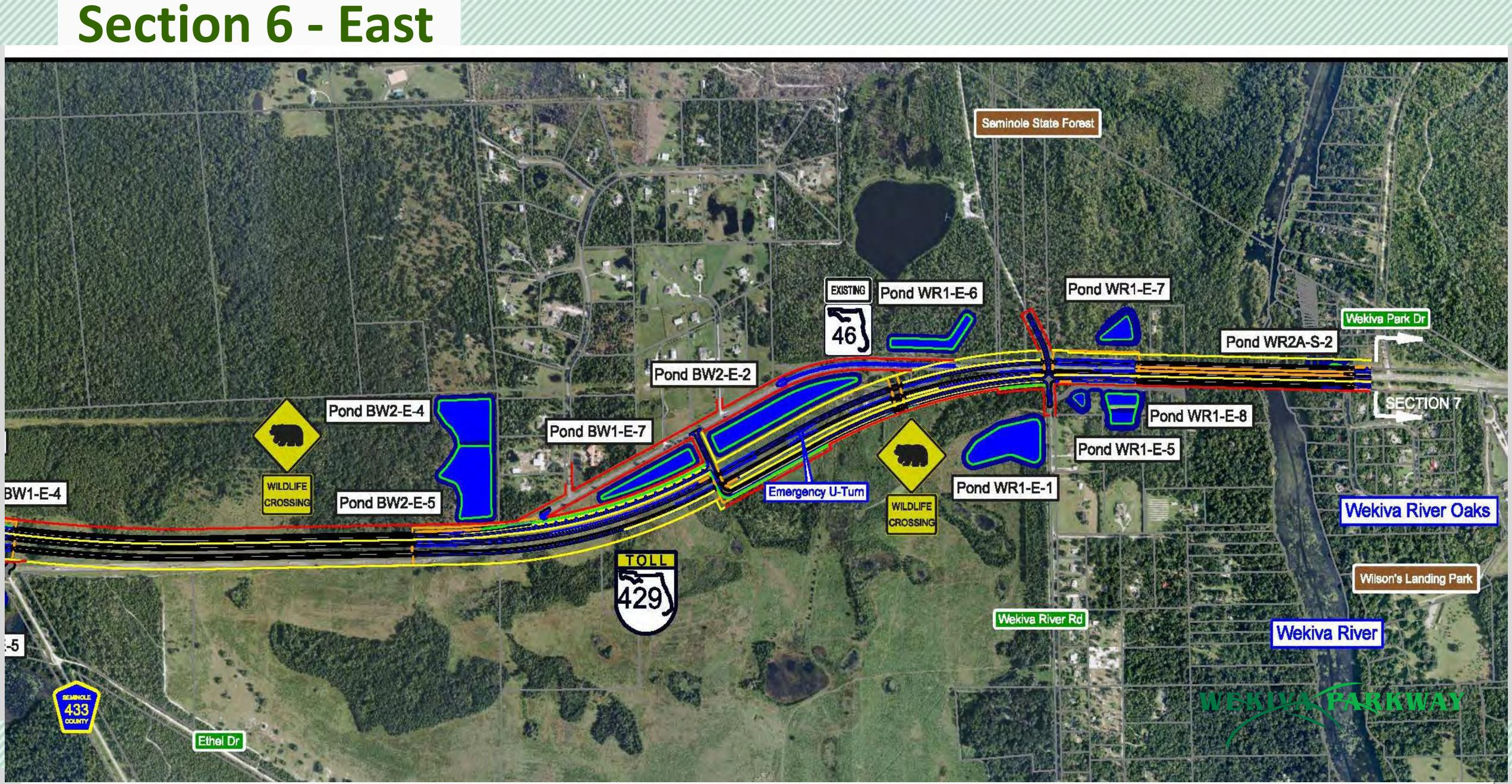
Dec. 2014 - 90% Design Complete

2017 – Construction Start




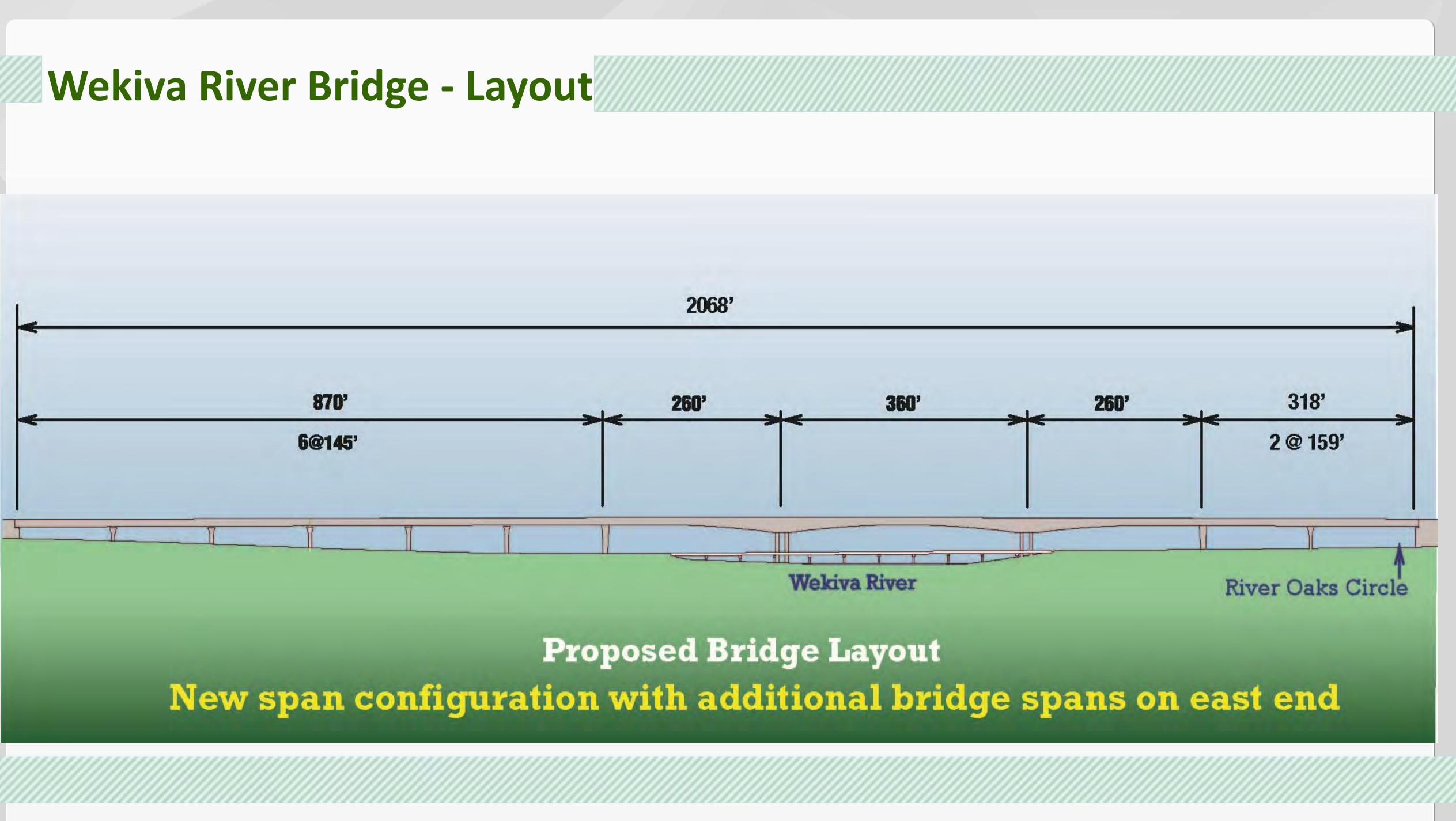











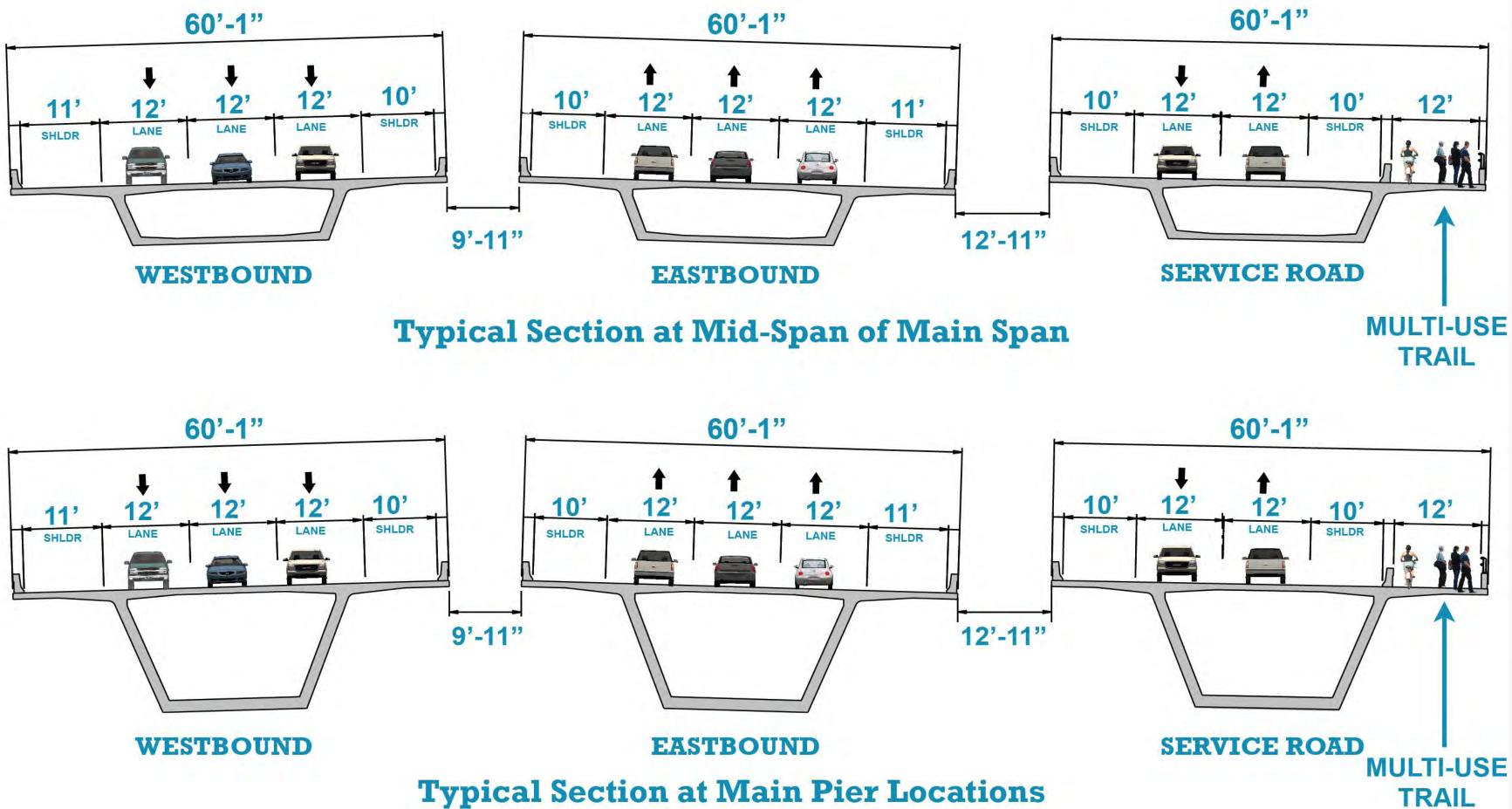


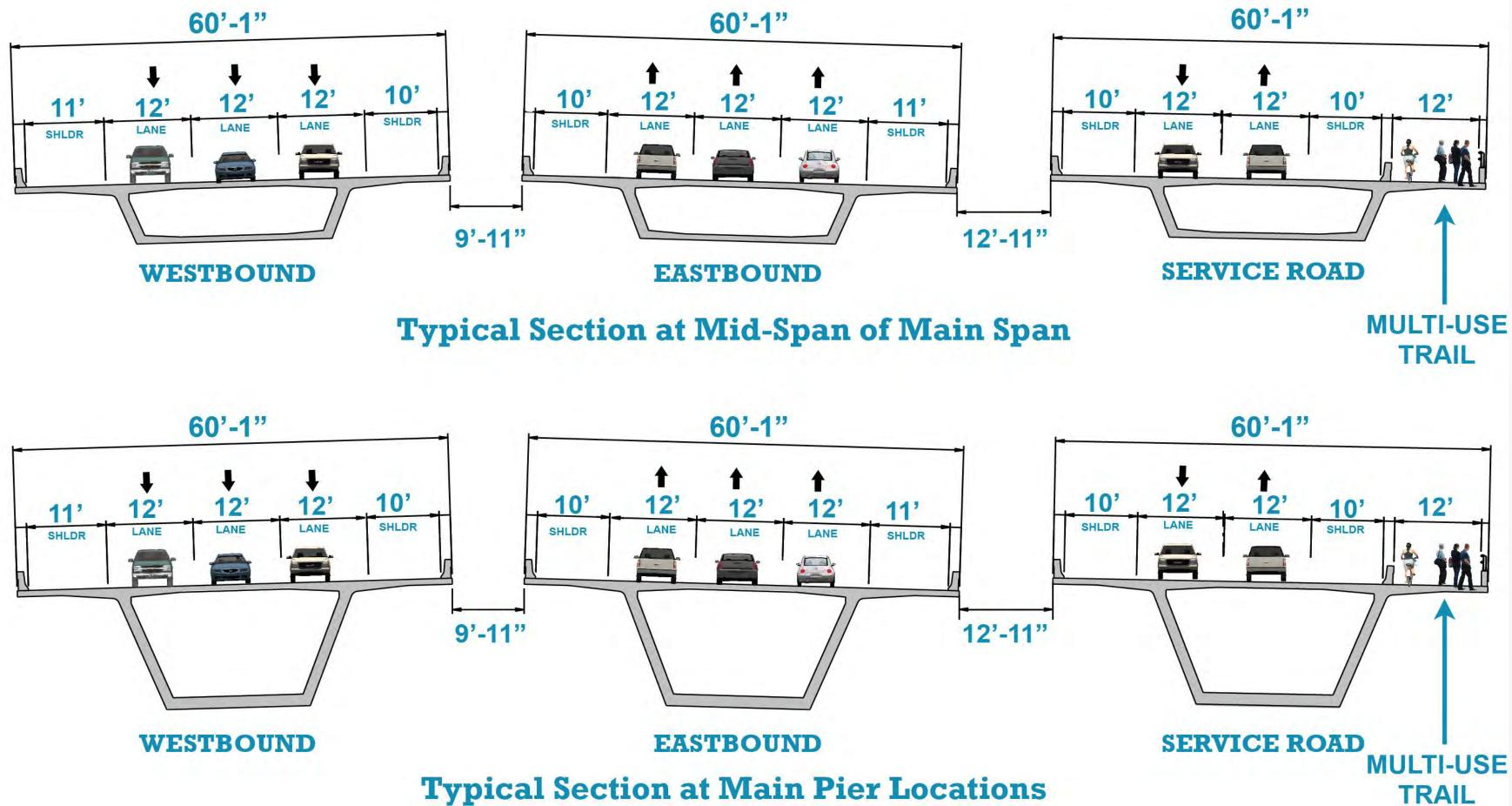
Wekiva River Bridges – River User's View





Wekiva River Bridge - Cross Sections





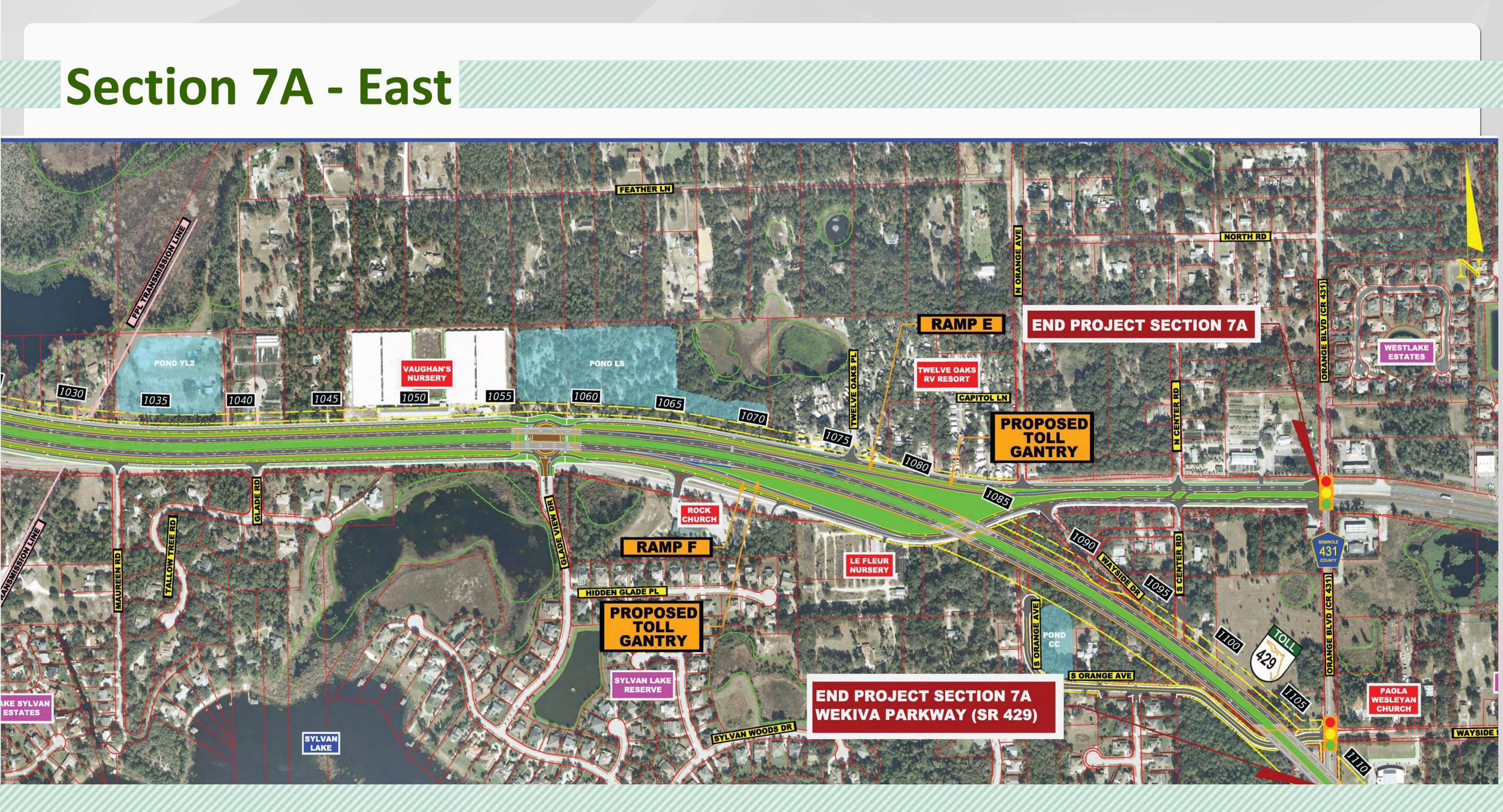
Showing ultimate configuration. Parkway bridges will have 2 lanes in each direction for initial configuration.



Section 7A - West








Section 7A – Roundabout Concept



Lighting is planned at bundabout approaches & under bridges. No lighting on the parkway mainline.






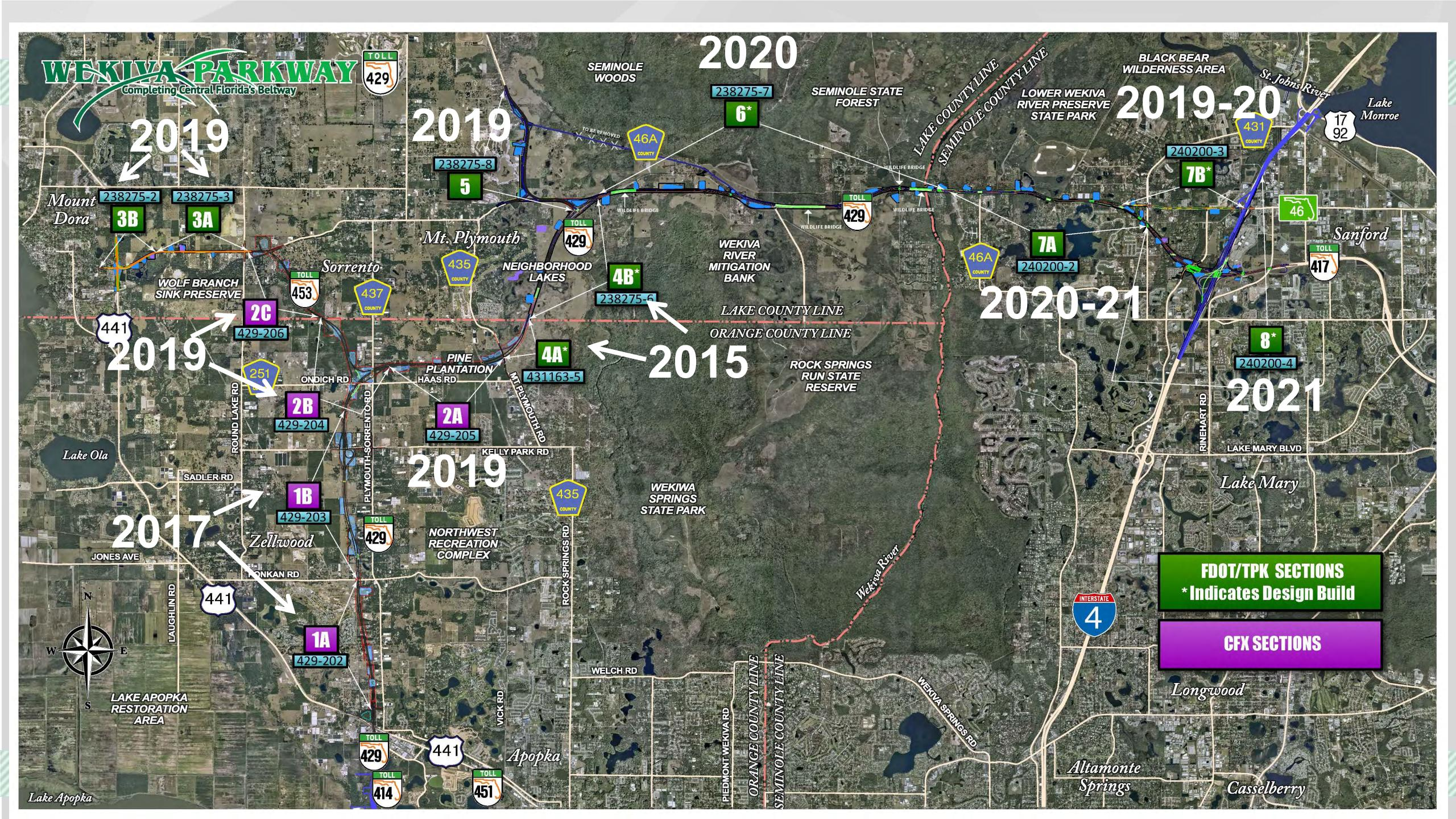












What's Next?

 Public Meetings: Section 7A – Feb. 17, 2015 **Sections 5 & 6 – Spring 2015**

Community Presentations

Updates via Website: www.wekivaparkway.com

- First Section (4A & 4B) Open to Traffic Late Spring 2015
- First CFX Sections Begin Construction Summer 2015











For More Information:

Mary Brooks

Public Information Officer

C: 407-694-5505

E: Info@wekivaparkway.com

W: www.wekivaparkway.com



IONE FOOTSECTIONS CRESECTIONS SECTIONS BY COUNTY PROJECTILISTORY THE CONTACTUS

NELCONE.

On behalf of the Florids Department of Transportation and the Central Florids Expressive, surfactly (CFX), formerly the Orlando-Orange County Expressive, Susholity, thank you for your imenant in the Wakius Parkiusy debigs and construction projects. The Vielius Parkiusy (State Road (20) is a cooperative effort senkeen these agencies and the Florida's Turnpike Enterprise.

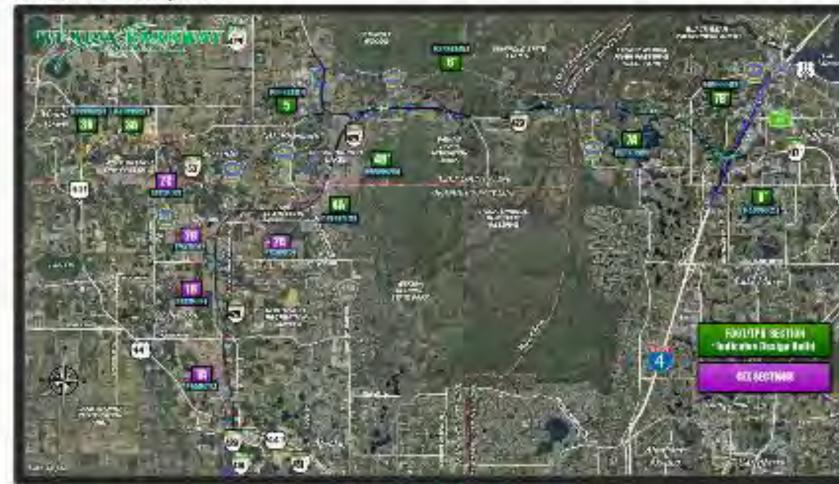
The Visitius Parknay (SR 428) would connect to SR 417, completing the behinary around northwats metropolitan Orlando. This estimated \$1.6 billion project includes \$500 million of non-coll road improvements including

- Itidening taken (7) miles of SR 65 in Loke and Seminole Counter Rebuilting the US of t SR 65 Interphange in Mount Dots
- Shifting the CR 460 contraction to SR 46 to wild Re can move more safely between habitate.

Citor have to view the overall Project Schedule. Please understand schedules are subject to change due to a host of variables.

NEXIVA PARKWAY PROJECT SECTION MAP

Click on a Section Number for Project Details



TER here is view larger must

The 35-mile tolled eligneticity will provide travel alternatives and relieve US (c1, SR (6 and other area roads of traffic congestion resulting from growth and travel between Orange, Lake and Seminole Countes.

Surfactuad in 2004 Synthe Hieldus Rankway and Protection Star (Chapter 268, Ron III, R.S.), this expressively has been heraided as a shrining example for paragostation glanning through an environmentally sensitive area. Development of the Weiklay Parkkay has included setting adde more than 2,000 screet of land for conservation. The parking also will include numerous wildite bridges, and will be largely elevaned to reduce accidents between vehicles and wildlife.

HELPILLUMS Central Flottle Expressionly Justicetty Folds Department of Temporation Floriday's 21* 201201 H4 Projects F007 Certral Fishts Project Flatforia Turriptica Estatgetina

FOLLOW US

Copyright \$212, Jill rights reserved. Home | FDOT Sectors. | CFX Sectors. | Sectors by County. | Frider, Henry. | Frid. | Donato Lit.

Public contribution is apliqued without respect to rates, color, melone might, and, said weights, disability or family meta-





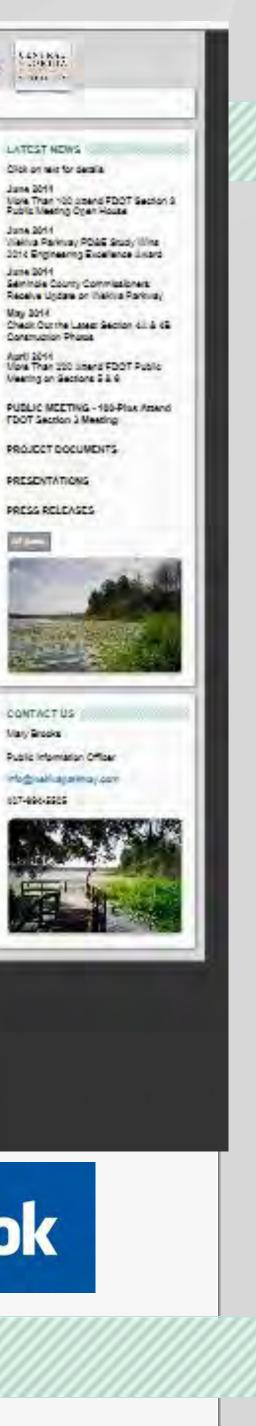
FOOT

Cohemuction Pharate

PRESENTATIONS



Vary Brooks






Thank You!

Questions?



CENTRAL FLORIDA AUTHORITY



Section 3B



