







Mount Dora

27

TOLL



ORANGE CO.

BEACHLINE! EXPRESSWAY

INNOVATION WAY

Lake Hart

MARTIN ANDERSEN BEACHLINE EXPRESSWAY

OOCEA Toll Facility
Florida's Tumpike System

Wekiva Parkway PD&E
Under Construction

LEGEND
Existing OOCEA System
Future OOCEA Segments (Under Design)

■■■ Future Florida's Turnpike Segments

MARTIN ANDERSEN

ORANGE CO.

East Lake Tohopekaliga

Kissimmee

Bithlo

Sanford

Winter





#### **Project Description**

- \$1.6 Billion Completion of Central Florida's Beltway
- 25-mile Toll Road

WEKLYA PARKWAY

- Non-Toll Road Improvements:
  - Improving SR 46 in Lake & Seminole Counties
  - Rebuilding the US 441/SR 46 Interchange in Mount Dora
  - Relocating CR 46A to Improve Wildlife Connectivity
  - Parallel Service Roads in East Lake & Seminole Counties
- 10-mile Multi-use Trail (Parts of East Lake & Seminole Counties)




### All Electronic Tolling (AET)

- First in Central Florida
- No Toll Plazas No Cash
- Enhances Safety
- Maximizes Convenience
- AET Info on Website



WEKIVA PARKWAY

- Reduces Noise& Pollution
- Improves Mobility
- Saves Money






#### **Protecting Nature**

- Wekiva River: Outstanding Florida Water & National Wild & Scenic River
- Authorized by the 2004 Wekiva Parkway
   & Protection Act
  - > Purchased 3,400 Acres for Conservation
  - Largely Elevated to Reduce Accidents Between Vehicles & Wildlife
  - > Several Wildlife Bridges
  - > Few Interchanges (Reduce Development)
  - > Wildlife Jump-outs & Bat Abodes









#### Wekiva Parkway Trail

#### 10 Miles

#### Construction:

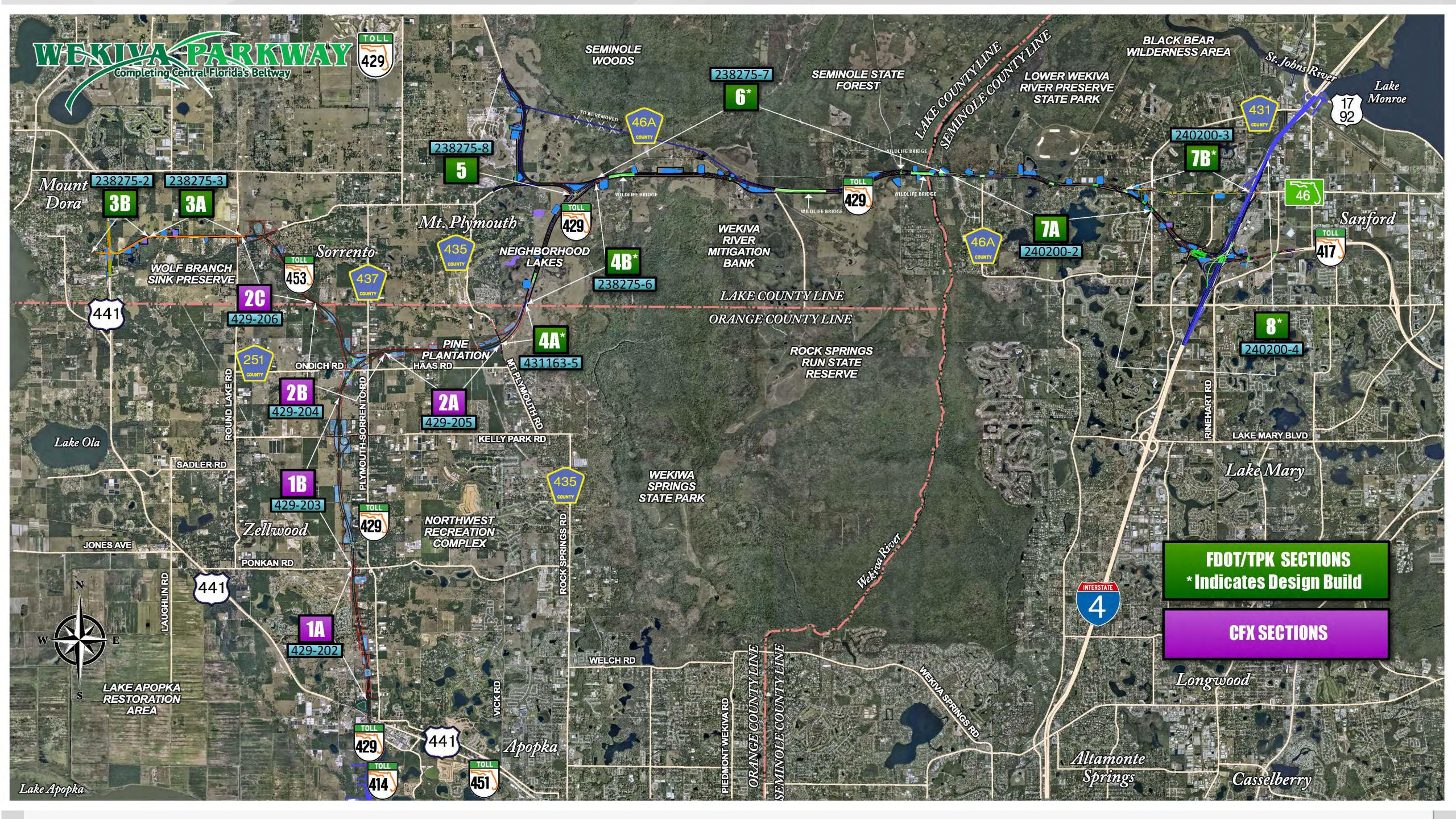
- ✓ Sections 5, 6 & 7A
- **✓** 2017-2021
- ✓ Sections 4A & 4B
- **✓** 2017-2018

#### Connections:

- ✓ West Orange Trail Extension
- ✓ Lake-Wekiva Trail (Planned)
- ✓ Seminole-Wekiva Trail Extension

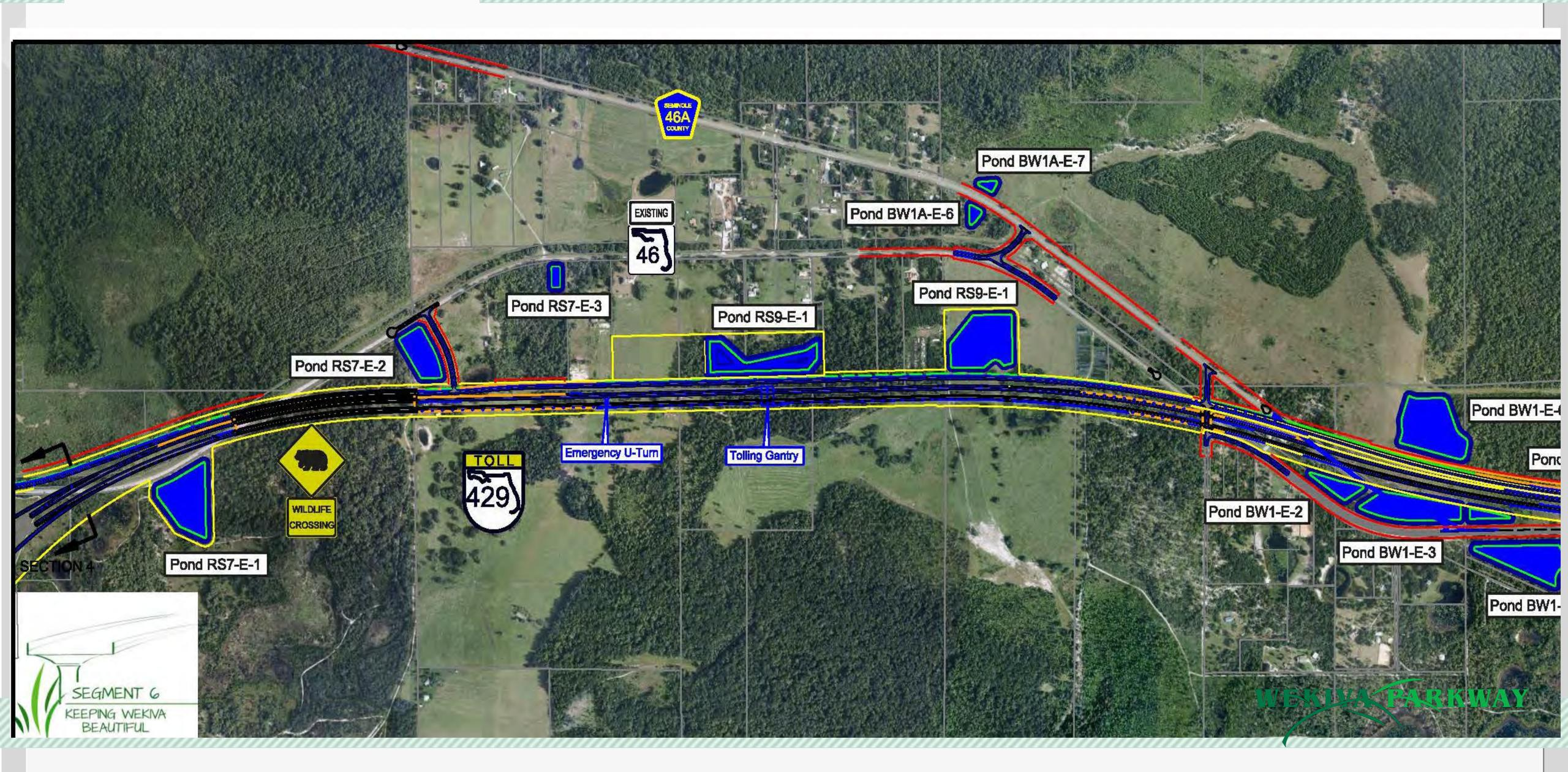




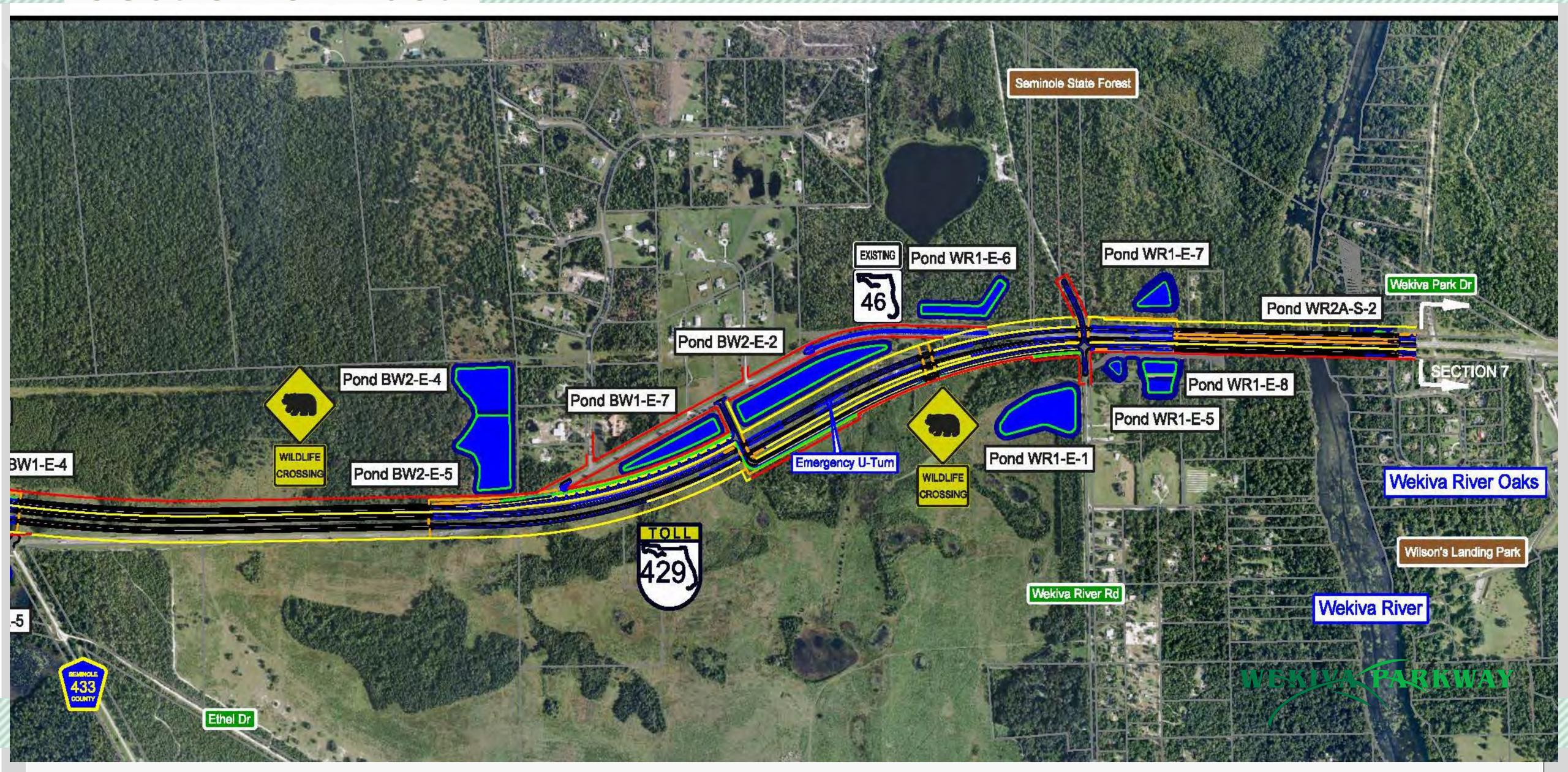




# Section 6 - West



# Section 6 - East



# Wekiva River Bridge - Profile



Wekiva River
Bridges –
River User's
View



# Section 7A Description

Design: 90 Percent Plans

Design Complete: Late 2015-early 2016

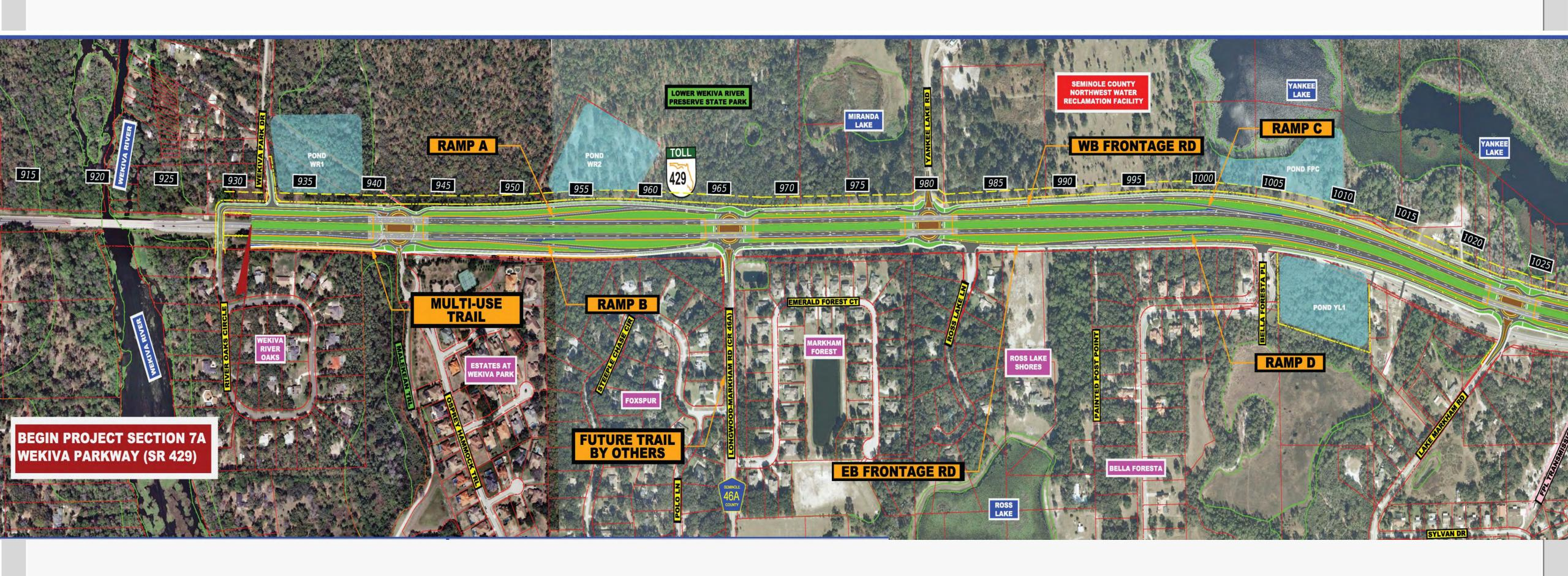
Construction: Late 2017-Early 2018

Limits: Wekiva Park Drive to Orange Boulevard (Seminole Co.)

Features: Roundabouts, Non-tolled, Parallel Service Roads, Trail



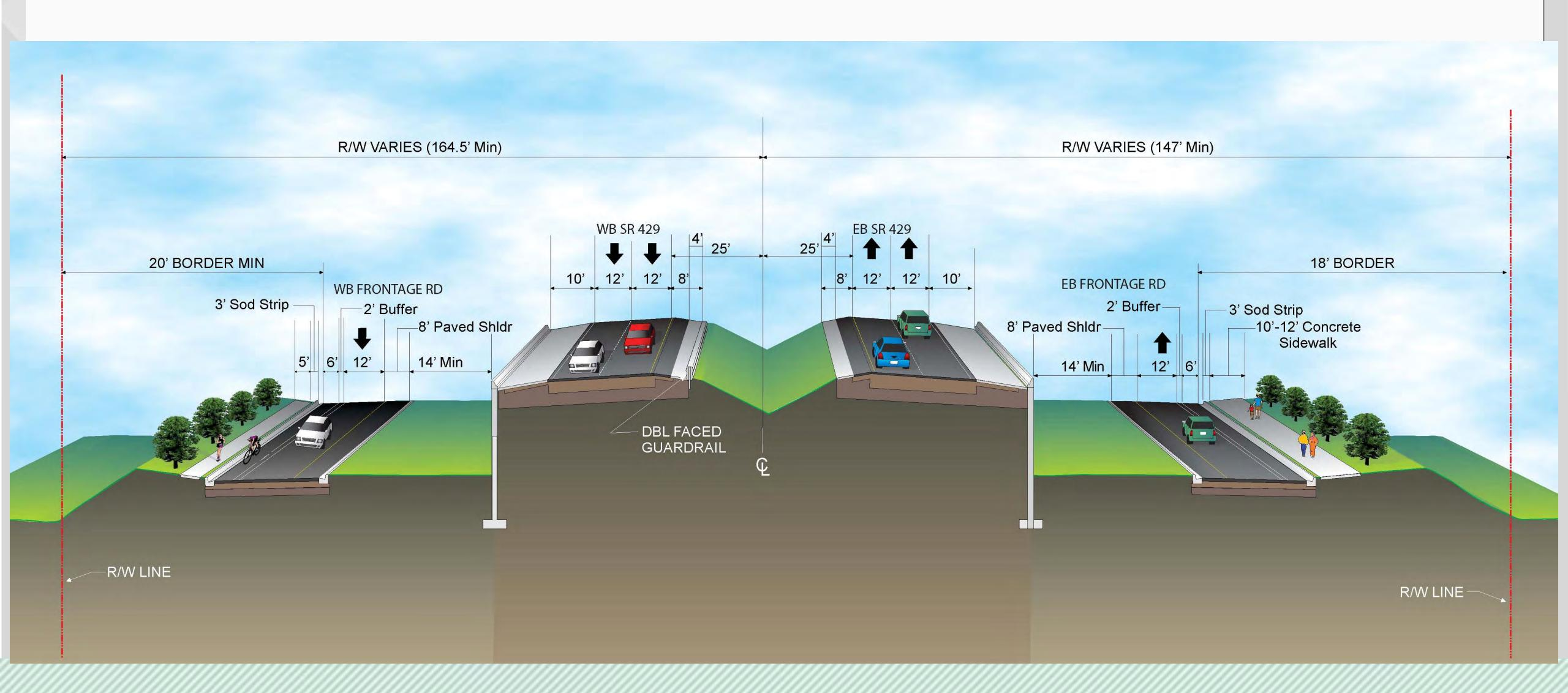
# Section 7A - West



# Section 7A - East



# Section 7A – Typical Section



# Section 7A – Roundabout Concept

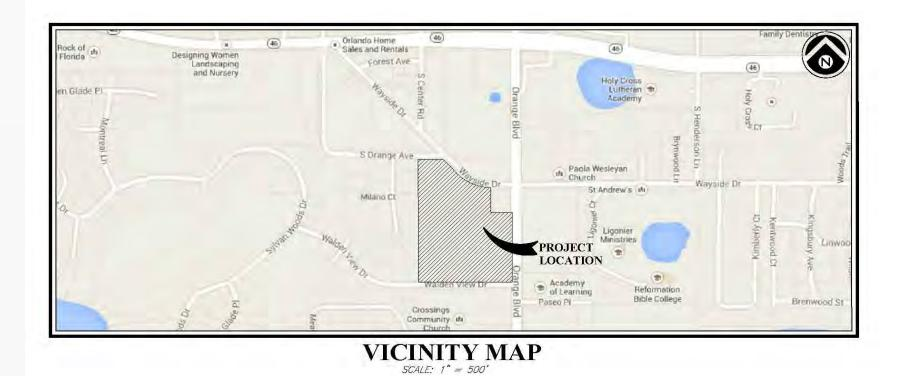


# Walden Community

# FINAL ENGINEERING PLANS FOR

#### WALDEN ENCLAVE

SEMINOLE COUNTY, FLORIDA



#### SHEET INDEX:

	COVER SHEET
C1.0	GENERAL NOTES
C2.0	EROSION CONTROL / DEMOLITION PLAN
C2.1	EROSION CONTROL / M.O.T. DETAILS
C3.0	GEOMETRY SITE PLAN
C4.0	UTILITY NOTES
C4.1	UTILITY PLAN
C5.0	PAVING, GRADING AND DRAINAGE PLAN
C6.0	PLAN AND PROFILES
C7.0	DETAILS SHEET
C8.0	UTILITY DETAILS
C9 1	TETT TEV DETAILS



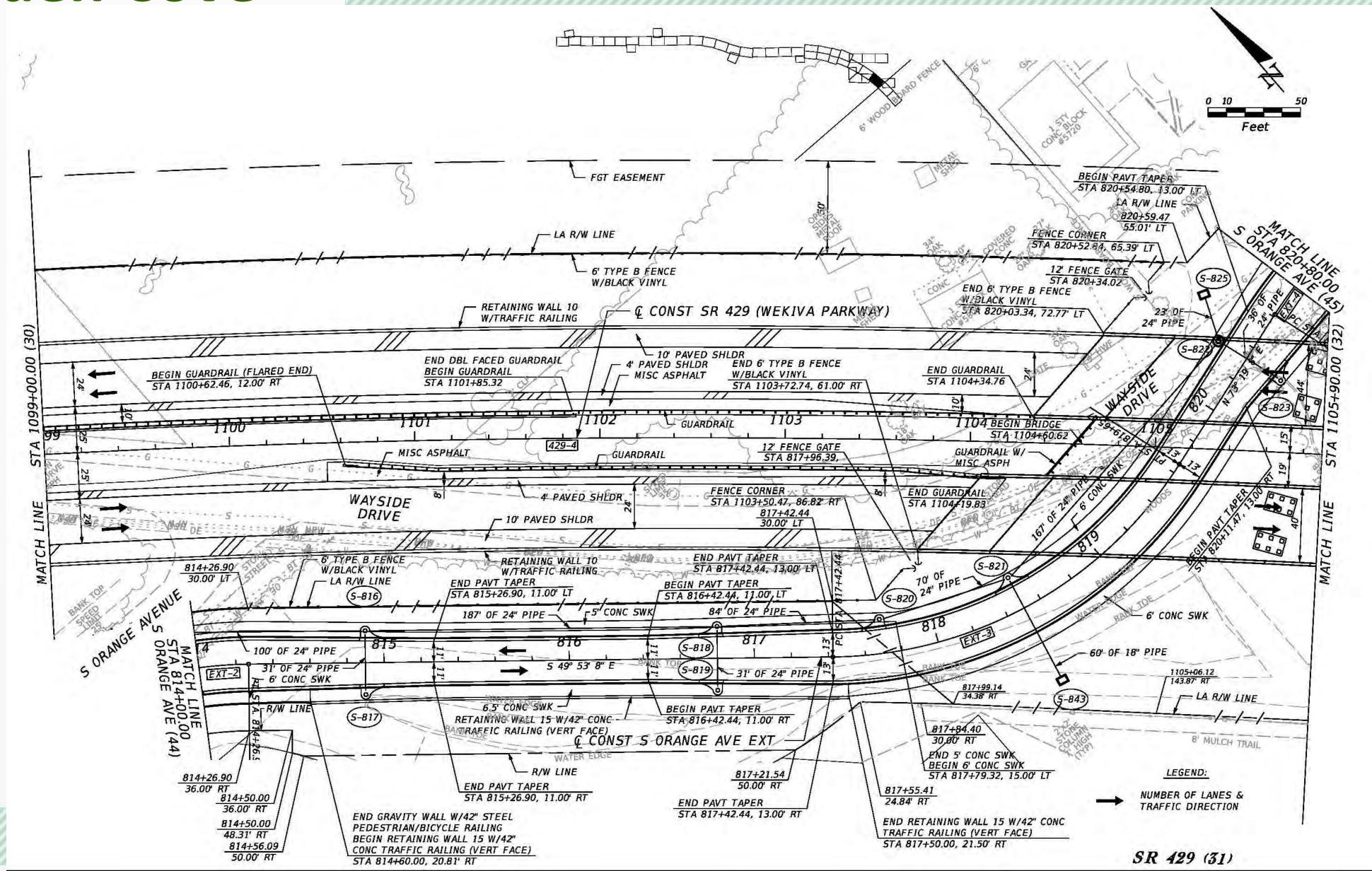


SITE DATA:	
SCPA - PARCEL ID #s:	25-19-29-300-0120-0000 25-19-29-300-0340-0000
PROPERTY LOCATION:	WALDEN VIEW DRIVE SANFORD, FL 32771
TOTAL PROPERTY AREA: PD BOUNDARY AREA:	18.21 Ac. 18.11 Ac.
FDOT TAKING AREA:	2.13 Ac.
REMAINING DEVELOPABLE PROPERTY AREA:	15.98 Ac.
FEMA FLOOD INSURANCE RATE MAP FLOOD ZONE:	X
FIRM PANEL #12117C0065F DATED SEPT. 28, 2007	A
FUTURE LAND USE (FLU):	PD
ADJACENT FUTURE LAND USE:	
NORTH	COM/LDR
SOUTH	SE
EAST	LDR
WEST	LDR/PD
ZONING:	PUD/A-1
ADJACENT ZONING:	
NORTH	C-1/A-1
SOUTH	A-1
EAST	A-1
WEST	R-1AAAA/PUD
ZONING REQUIREMENTS:	
MINIMUM MEAN LOT AREA	11,050 sf
MINIMUM MEAN LOT WIDTH	85 ft.
MINIMUM LOT DEPTH MAXIMUM BUILDING HEIGHT	130 ft. 35 ft.
MAXIMUM BUILDING HEIGHT SETBACKS	S510.
FRONT YARD	20 ft.
SIDE YARD	5 ft.
REAR YARD	20 ft.
CORNER SIDE YARD	15ft.*
*CORNER LOT SIDE STREET SETBACK IS RE PROVIDED IT MEETS SITE VISIBILITY CRIT: SECTION 30.186.)	ERIA. (SCLDC - CH. 30-PART II-
THE PROPOSED PROJECT SHALL INCLUDE SINGLE FAI IN SIZE FROM 2,500 SF TO 5,500 SF OF LIVING SPACE.	MILY RESIDENTIAL HOMES RANGING
OPEN SPACE REQUIRED:	25% (4.56 Ac.)
OPEN SPACE PROVIDED:	29.2% (5.28 Ac.)
W. PROPERTY LINE	2.60 Ac. (14.4%)
N. & S. PROPERTY LINE	2.01 Ac. (11.1%)
E. PROPERTY LINE	0.67 Ac. (3.70%)
WATER SERVICE PROVIDED BY SEMINOLE COUNTY	
WATER SERVICE PROVIDED BY SEMINOLE COUNTY RECLAIMED WATER SERVICE PROVIDED BY SEMINOL	E COUNTY
	ECONT
RECLAIMED WATER SERVICE PROVIDED BY SEMINOL SEWER SERVICE PROVIDED BY SEMINOLE COUNTY SERVICE DEMANDS:	ECOUNT
RECLAIMED WATER SERVICE PROVIDED BY SEMINOL SEWER SERVICE PROVIDED BY SEMINOLE COUNTY SERVICE DEMANDS: WATER (32 DU * 350 GPD/DU)	11,200 GPD
RECLAIMED WATER SERVICE PROVIDED BY SEMINOL SEWER SERVICE PROVIDED BY SEMINOLE COUNTY SERVICE DEMANDS:	
RECLAIMED WATER SERVICE PROVIDED BY SEMINOL SEWER SERVICE PROVIDED BY SEMINOLE COUNTY SERVICE DEMANDS: WATER (32 DU * 350 GPD/DU)	11,200 GPD
RECLAIMED WATER SERVICE PROVIDED BY SEMINOL SEWER SERVICE PROVIDED BY SEMINOLE COUNTY SERVICE DEMANDS: WATER (32 DU * 350 GPD/DU) SEWER (32 DU * 300 GPD/DU)	11,200 GPD 9,600 GPD 3.44 TRIPS
RECLAIMED WATER SERVICE PROVIDED BY SEMINOL SEWER SERVICE PROVIDED BY SEMINOLE COUNTY SERVICE DEMANDS:  WATER (32 DU * 350 GPD/DU) SEWER (32 DU * 300 GPD/DU) TRAFFIC (32 DU * 10.74 TRIPS/DU)  FIRE PROTECTION WILL BE PROVIDED AND DESIGNEI	11,200 GPD 9,600 GPD 344 TRIPS D TO MEET SEMINOLE COUNTY AND
RECLAIMED WATER SERVICE PROVIDED BY SEMINOL SEWER SERVICE PROVIDED BY SEMINOLE COUNTY SERVICE DEMANDS:  WATER (32 DU * 350 GPD/DU) SEWER (32 DU * 300 GPD/DU) TRAFFIC (32 DU * 10.74 TRIPS/DU) FIRE PROTECTION WILL BE PROVIDED AND DESIGNEI NFPA REQUIREMENTS.	11,200 GPD 9,600 GPD 344 TRIPS D TO MEET SEMINOLE COUNTY AND MINOLE COUNTY REQUIREMENTS STY SHALL BE PROVIDED OVER ALL
RECLAIMED WATER SERVICE PROVIDED BY SEMINOL SEWER SERVICE PROVIDED BY SEMINOLE COUNTY SERVICE DEMANDS:  WATER (32 DU * 350 GPD/DU) SEWER (32 DU * 300 GPD/DU) TRAFFIC (32 DU * 10.74 TRIPS/DU) FIRE PROTECTION WILL BE PROVIDED AND DESIGNEI NFPA REQUIREMENTS. ALL UTILITY LINES SHALL BE DESIGNED TO MEET SEI UTILITY EASEMENTS DEDICATED TO SEMINOLE COUI	11,200 GPD 9,600 GPD 344 TRIPS D TO MEET SEMINOLE COUNTY AND MINOLE COUNTY REQUIREMENTS NITY SHALL BE PROVIDED OVER ALL UBLIC RIGHT OF WAY.
RECLAIMED WATER SERVICE PROVIDED BY SEMINOL SEWER SERVICE PROVIDED BY SEMINOLE COUNTY SERVICE DEMANDS:  WATER (32 DU * 350 CPD/DU) SEWER (32 DU * 300 CPD/DU) TRAFFIC (32 DU * 10.74 TRIPS/DU)  FIRE PROTECTION WILL BE PROVIDED AND DESIGNED NOT ARE REQUIREMENTS.  ALL UTILITY LINES SHALL BE DESIGNED TO MEET SEL UTILITY EASEMENTS DEDICATED TO SEMINOLE COUNTY WATER AND SEWER MAINS LOCATED OUTSIDE THE PROVIDED THE PROPERTY OF THE PRO	11,200 GPD 9,600 GPD 3.44 TRIPS D TO MEET SEMINOLE COUNTY AND MINOLE COUNTY REQUIREMENTS NTY SHALL BE PROVIDED OVER ALL UBLIC RIGHT OF WAY.

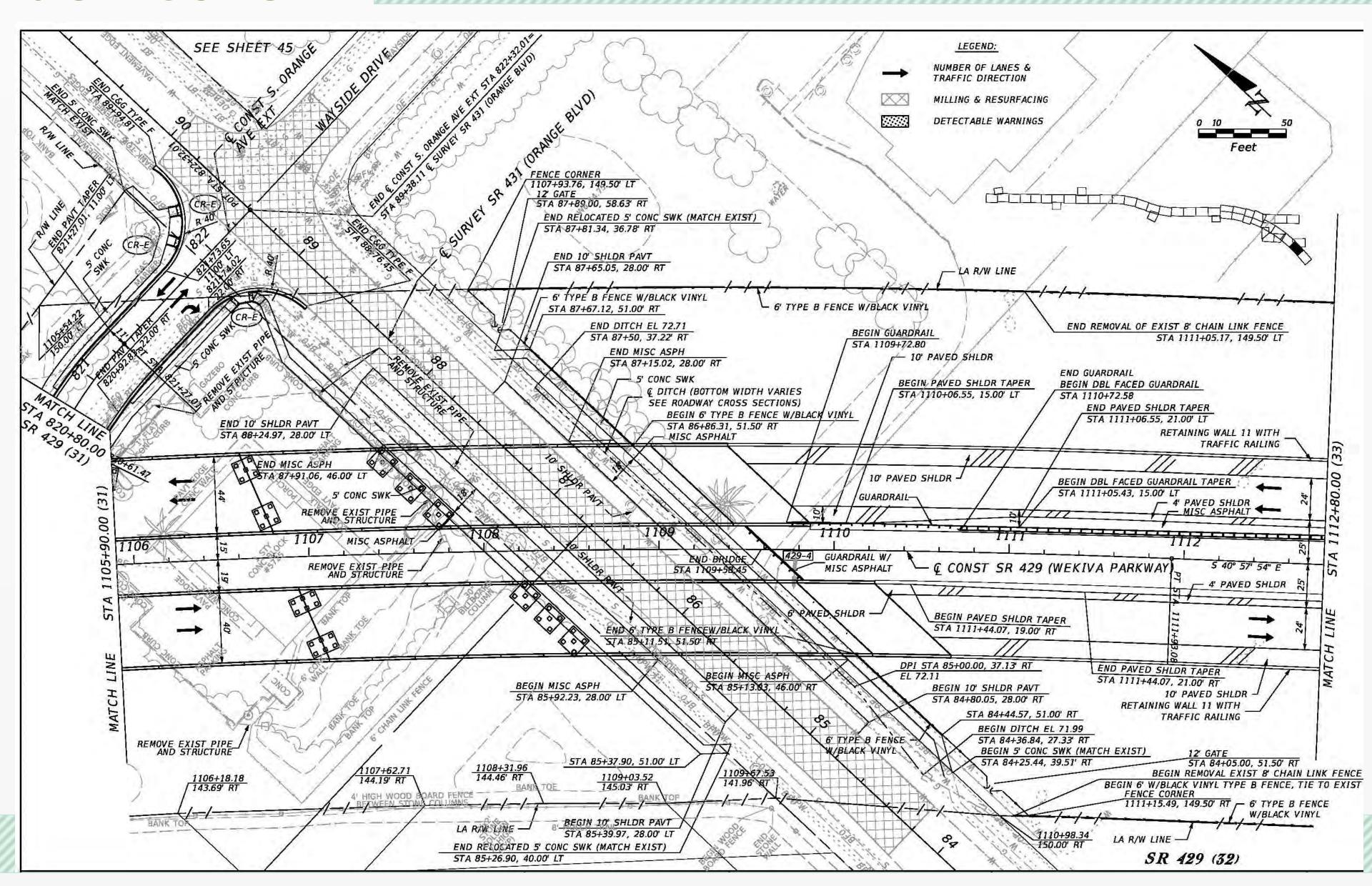
# Walden Cove



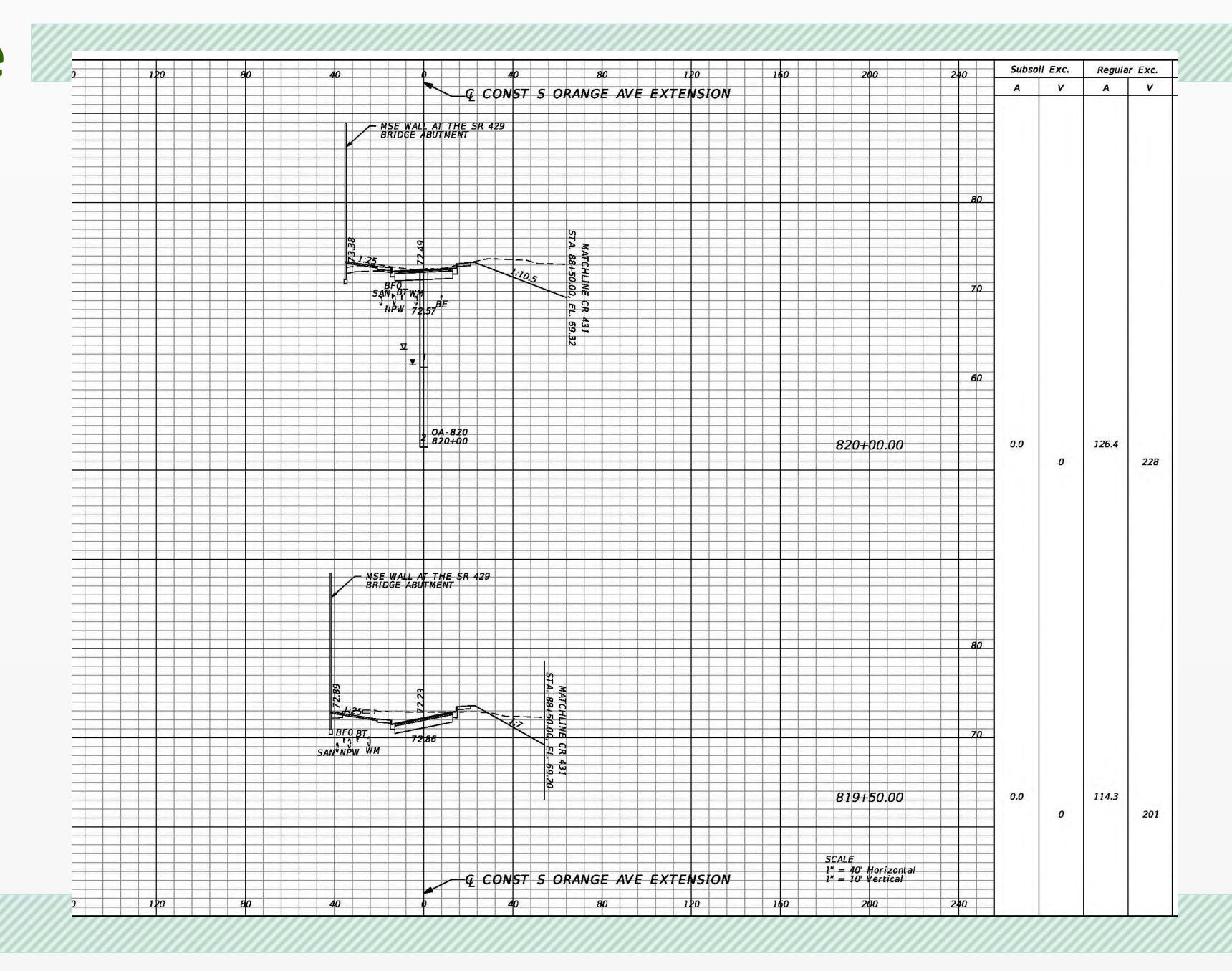
#### Walden Cove



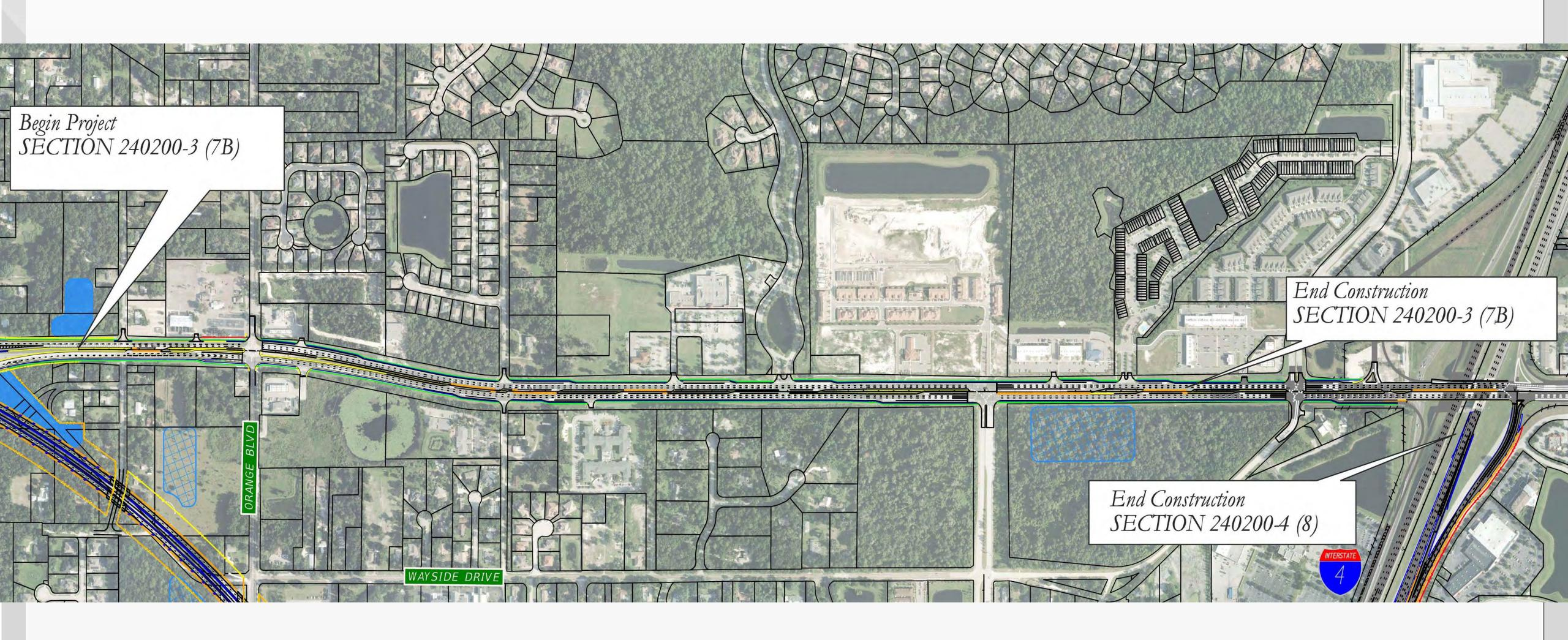
#### Walden Cove



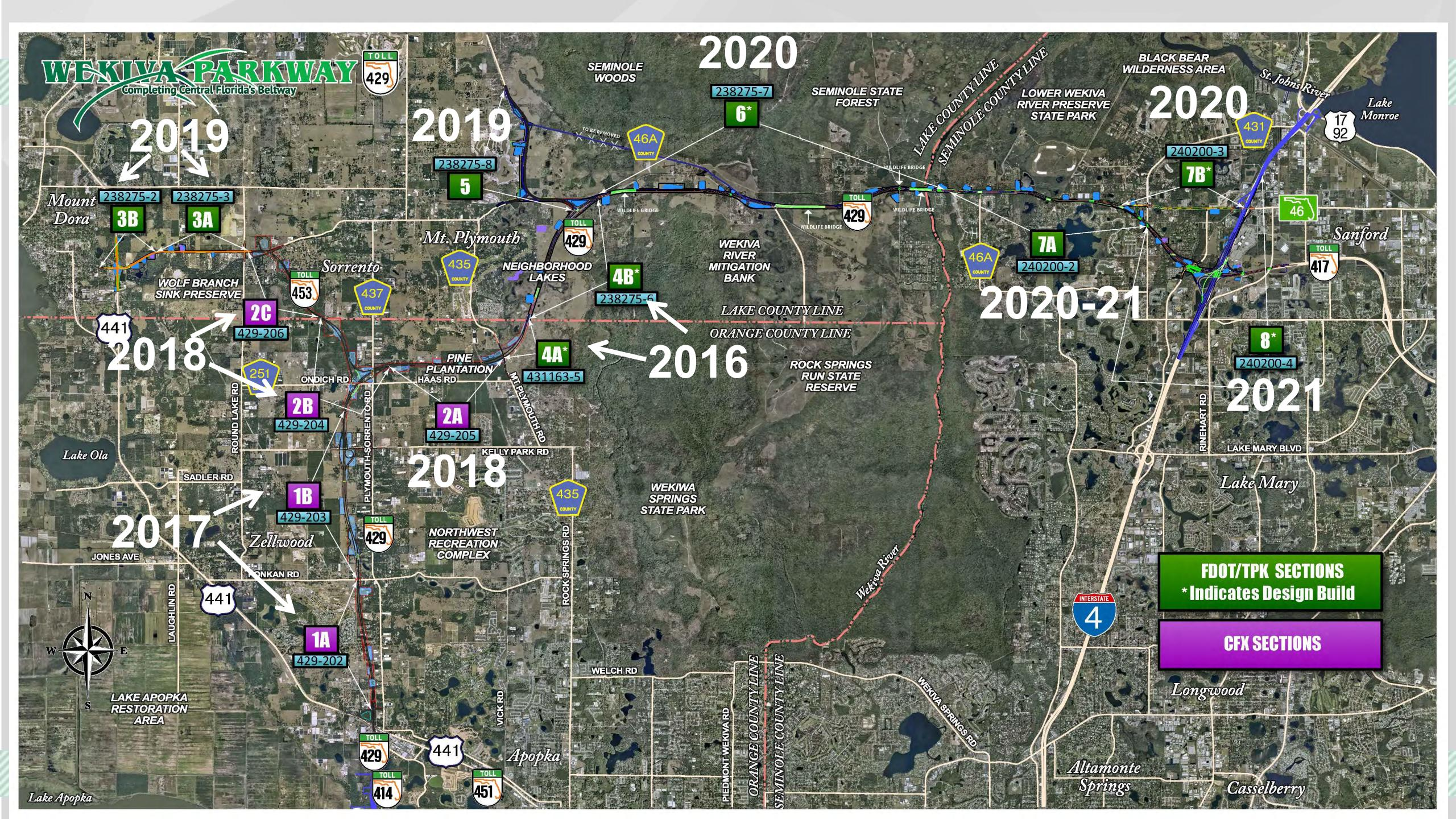
# Orange Avenue Cross Section



#### Section 7B



# Section 8





#### For More Information:

**Mary Brooks** 

**Public Information Officer** 

C: 407-694-5505

E: Info@wekivaparkway.com

W: www.wekivaparkway.com

