

### A Regional Transportation Solution



#### **Funding Partners**




















#### **Project Description**

- \$1.6 Billion Completion of Central Florida's Beltway
- 25-mile Toll Road


WEKLYACPARKWAY


- Non-Toll Road Improvements:
  - Widening SR 46 in Lake & Seminole Counties
  - Rebuilding the US 441/SR 46 Interchange in Mount Dora
  - Relocating CR 46A to Improve Wildlife Connectivity
  - Parallel Service Roads in East Lake & Seminole Counties
- Multi-use Trail (Parts of East Lake & Seminole Counties)



#### **Protecting Nature**

- Wekiva River: Outstanding Florida Water & National Wild & Scenic River
- Authorized: 2004 Wekiva Parkway & Protection Act
  - > Set Aside > 3,400 Acres for Conservation
  - Largely Elevated to Reduce Accidents Between Vehicles & Wildlife
  - > Several Wildlife Bridges
  - > Few Interchanges (Reduce Development)

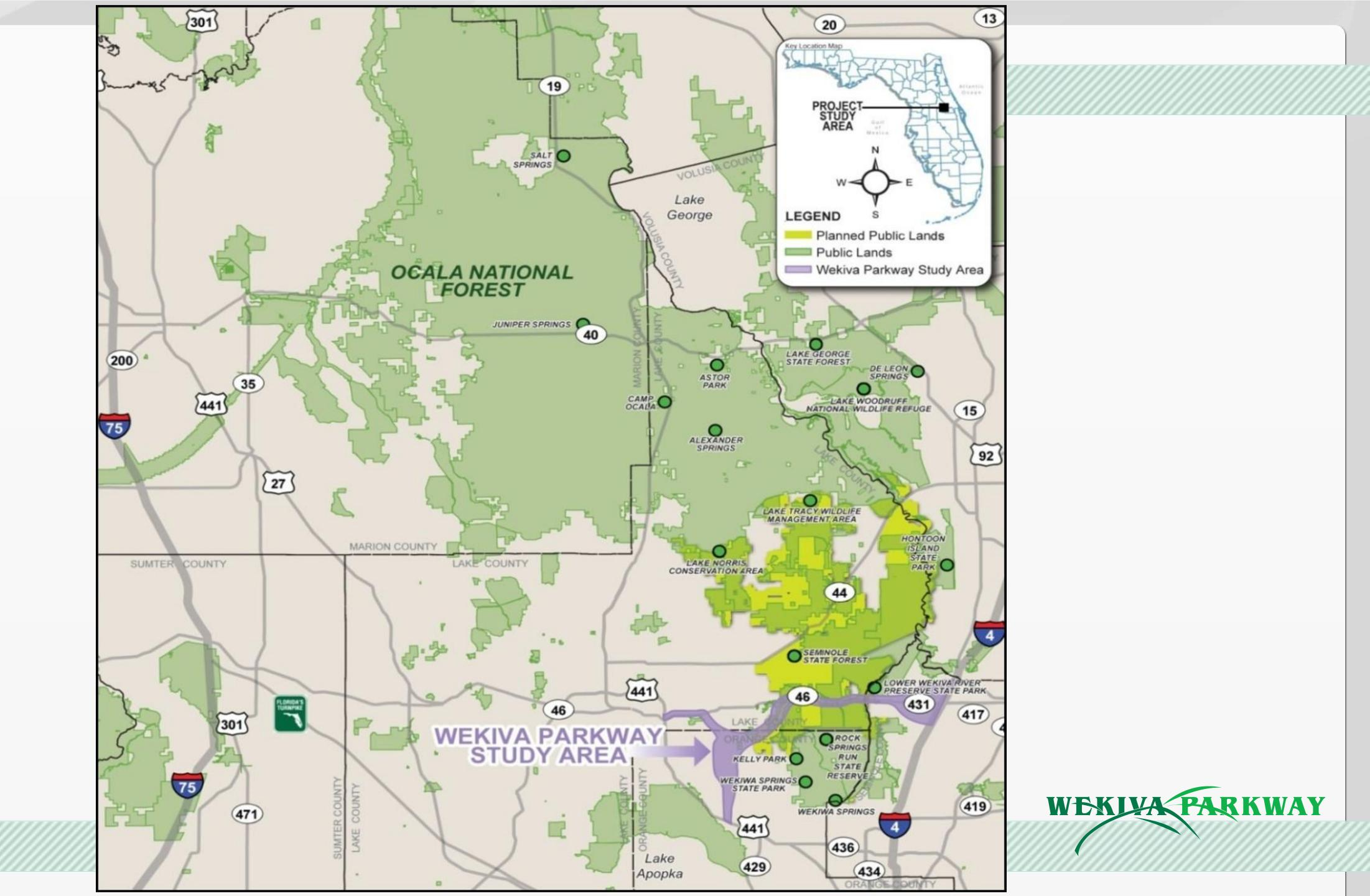






WEKLYA PARKWAY





### All Electronic Tolling (AET)

- First in Central Florida
- No Toll Plazas (SUNPass or E-Pass)
- Improved Traffic Flow Efficiency
- Enhanced Safety
- Reduced Noise
- Toll Costs Pending



#### PROJECT ECONOMIC IMPACT

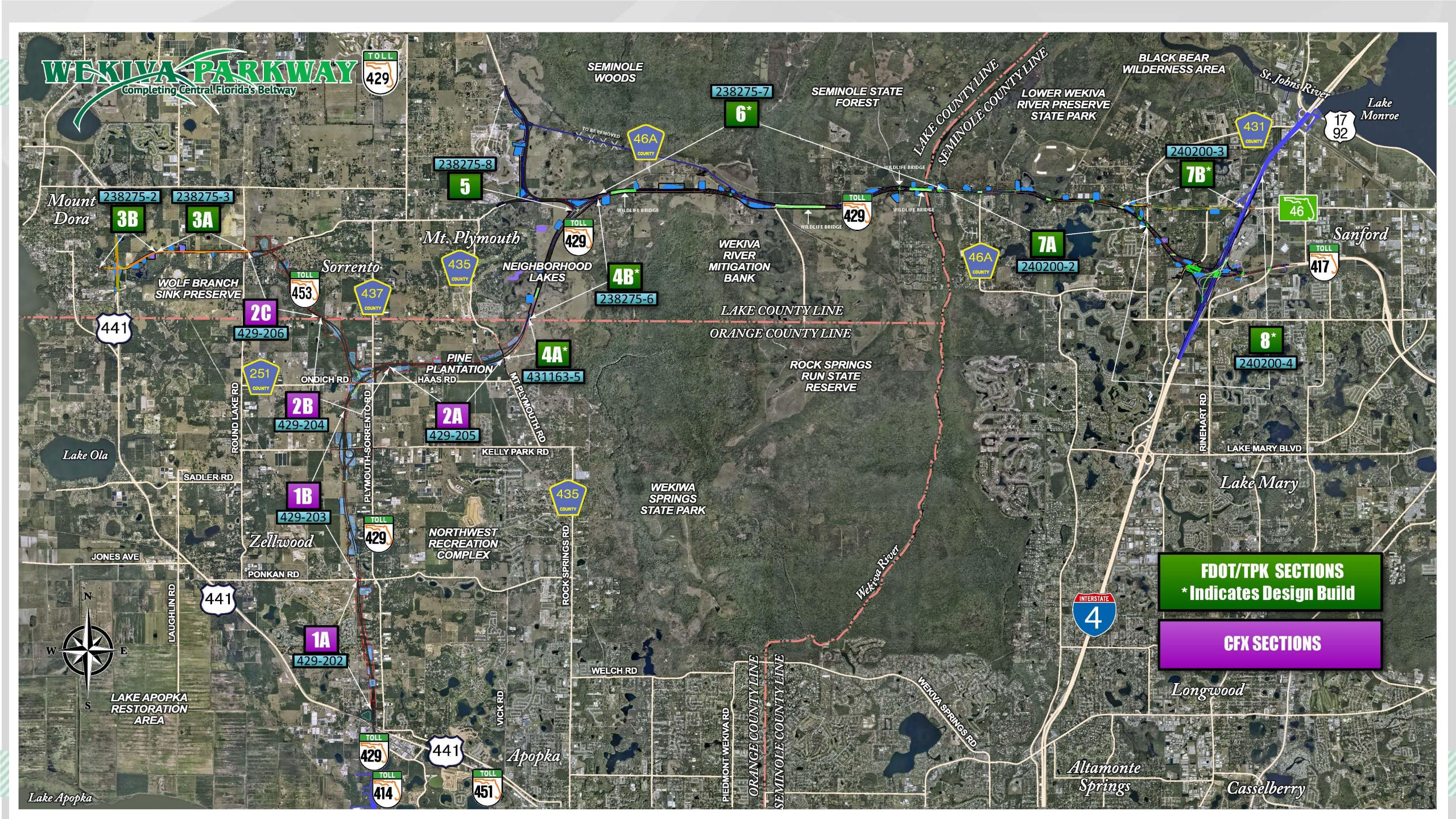
At an estimated cost of \$1.6 Billion for Engineering & Construction, the Wekiva Parkway is Projected to Provide:

<b>Construction Related Jobs</b>	12,272
<b>Supporting Industries Jobs</b>	5,570
Induced Employment Jobs	17,983

\*Estimated Total Jobs

35,825





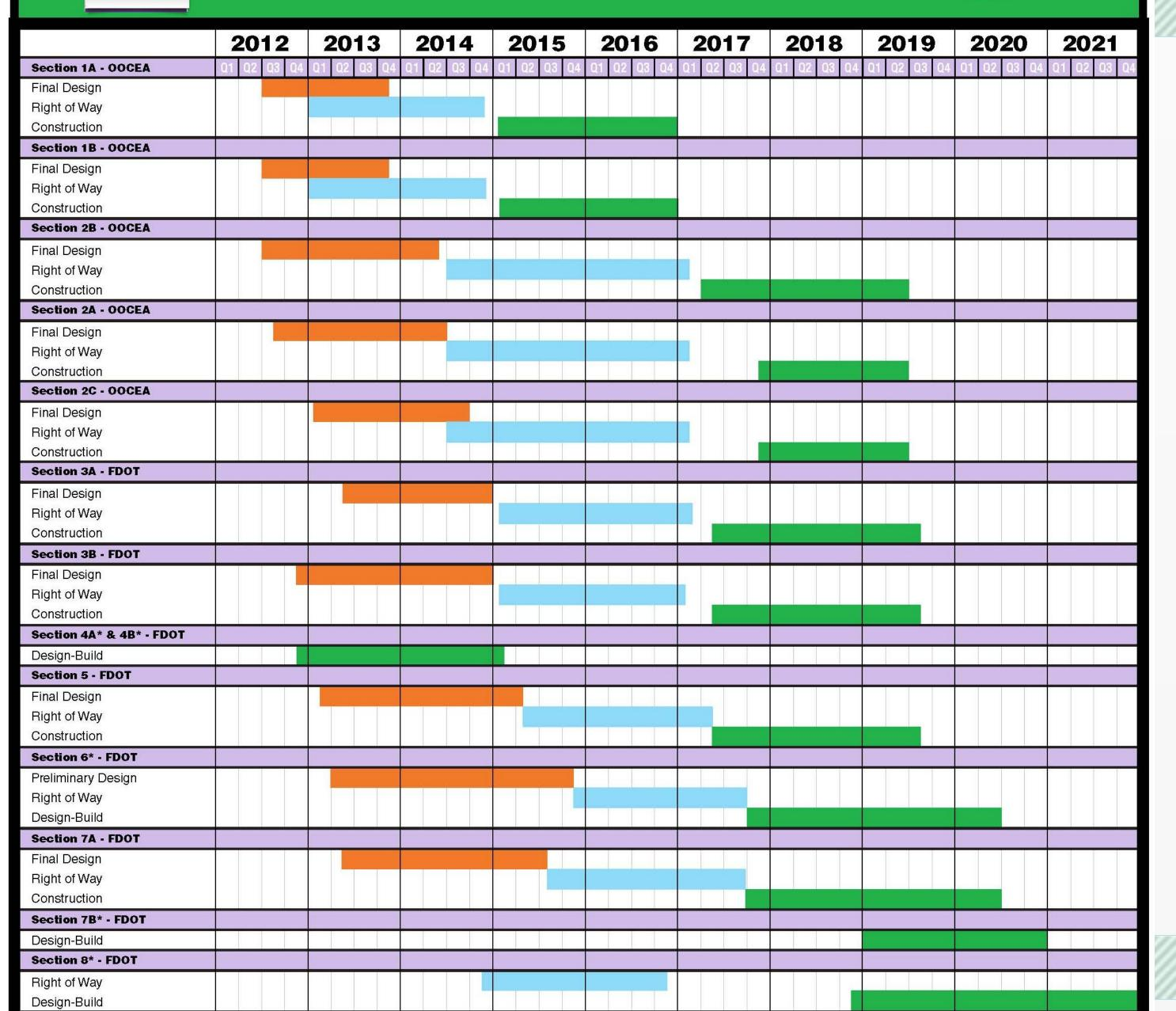
# Design Status

SECTION	MILESTONE	SUBMITTAL SCHEDULE
1A	100%	July 2014
1B	100%	June 2014
2A	100%	June 2014
2B	100%	October 2014
2C	90%	August 2014
3A	90%	September 2014
3B	90%	November 2014
5	90%	November 2014
6	60%	November 2014
7A	60%	November 2014
7B & 8	Design-Build	

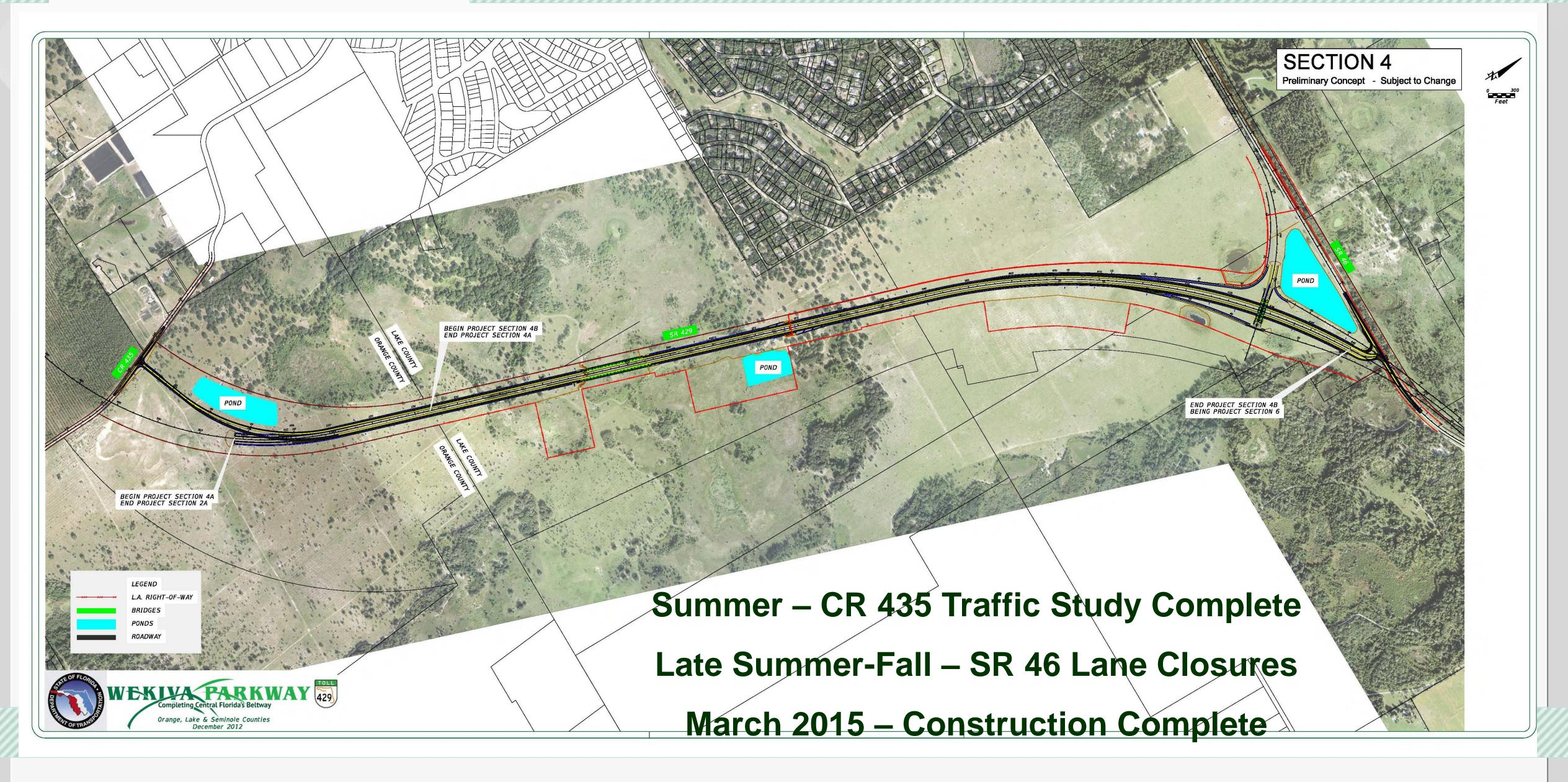


#### Wekiva Parkway (SR 429) Schedule\*





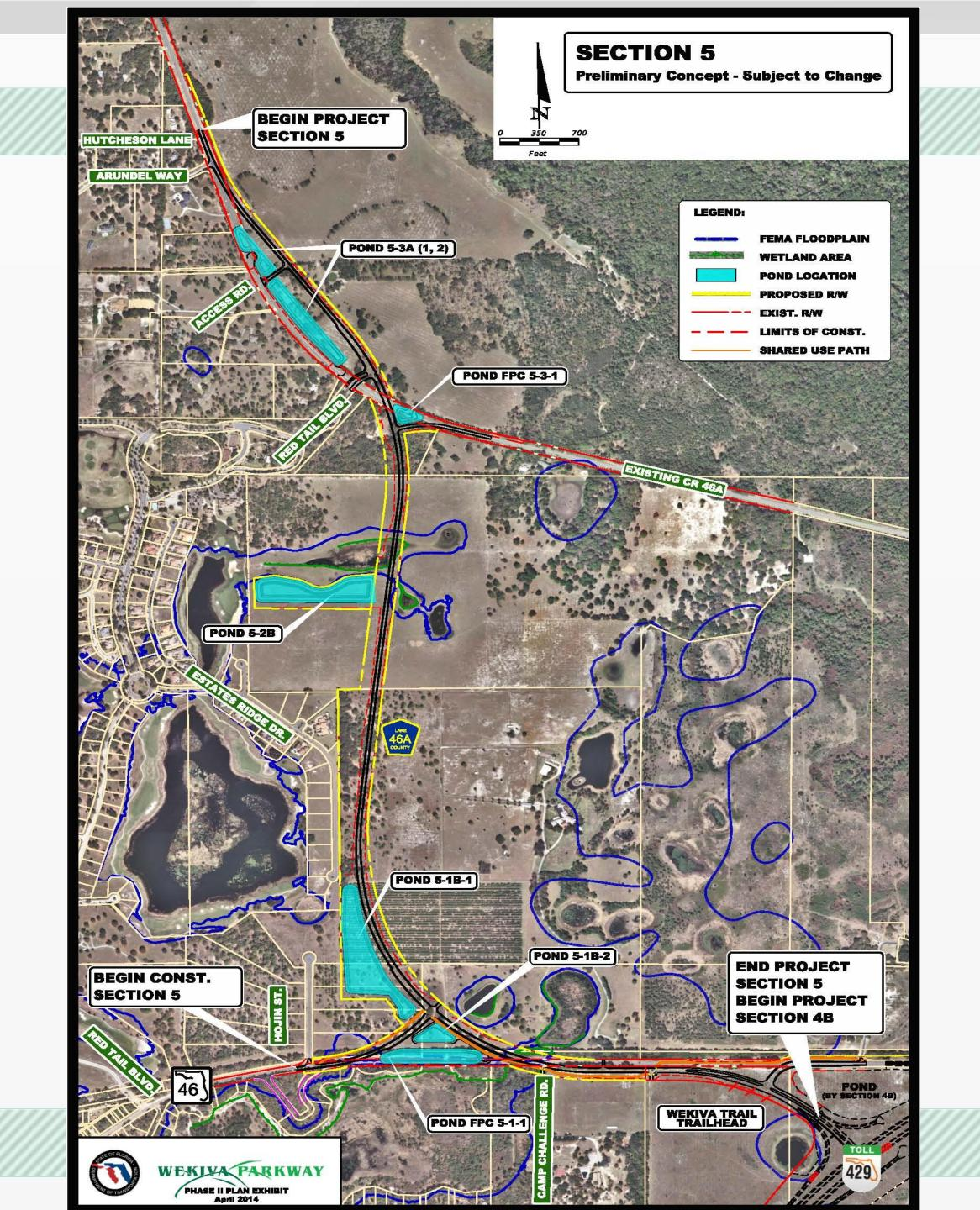
#### Section 4A & 4B



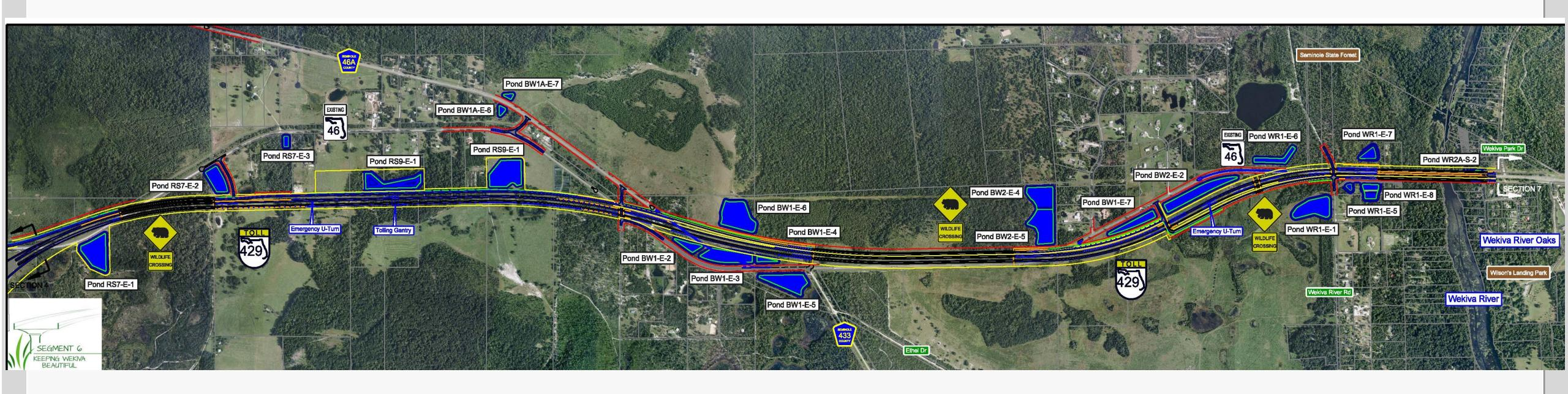
#### Section 5

Nov. 2014 - 90% Design Complete

2017 – Construction Start



#### Section 6

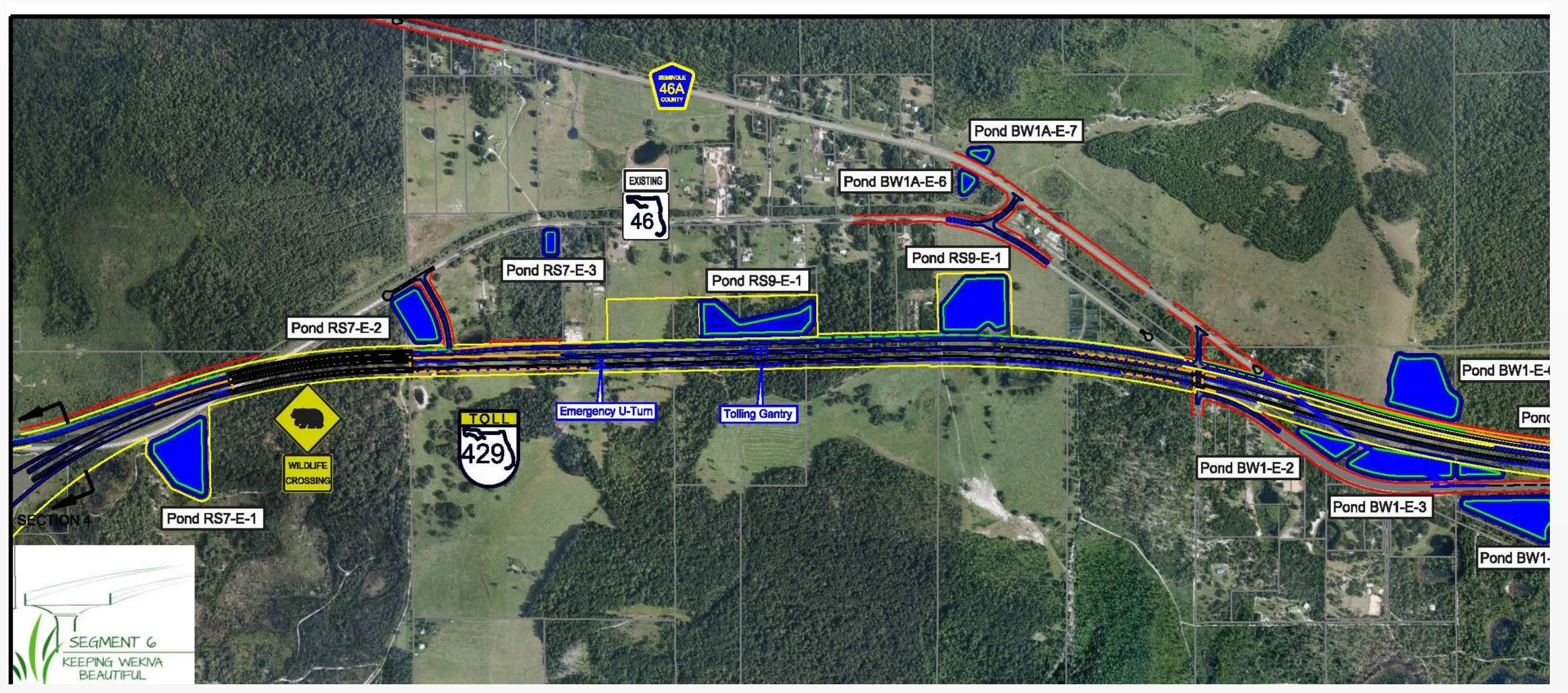


Nov.-Dec. – 60% Design

2017 – Construction Start

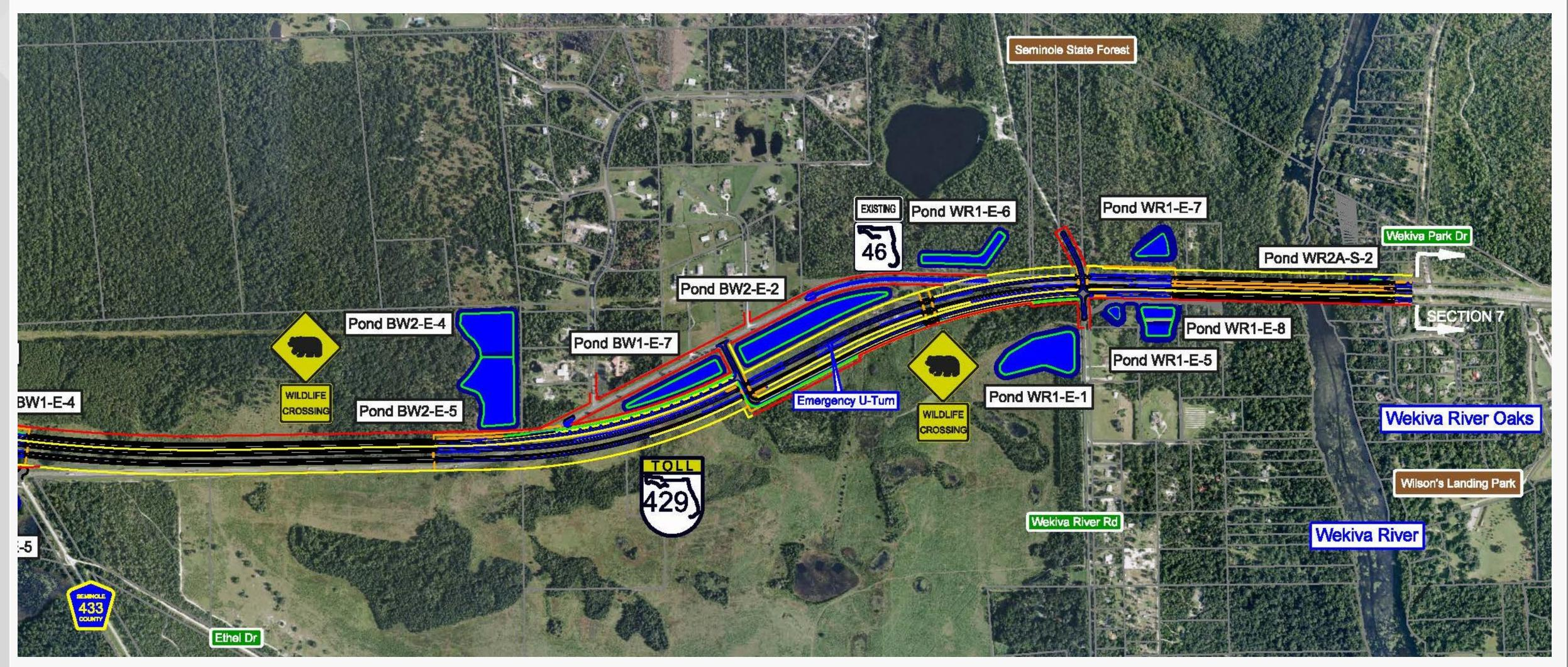


### Section 6 - West





### Section 6 - East





### Section 6 – Wekiva River Road



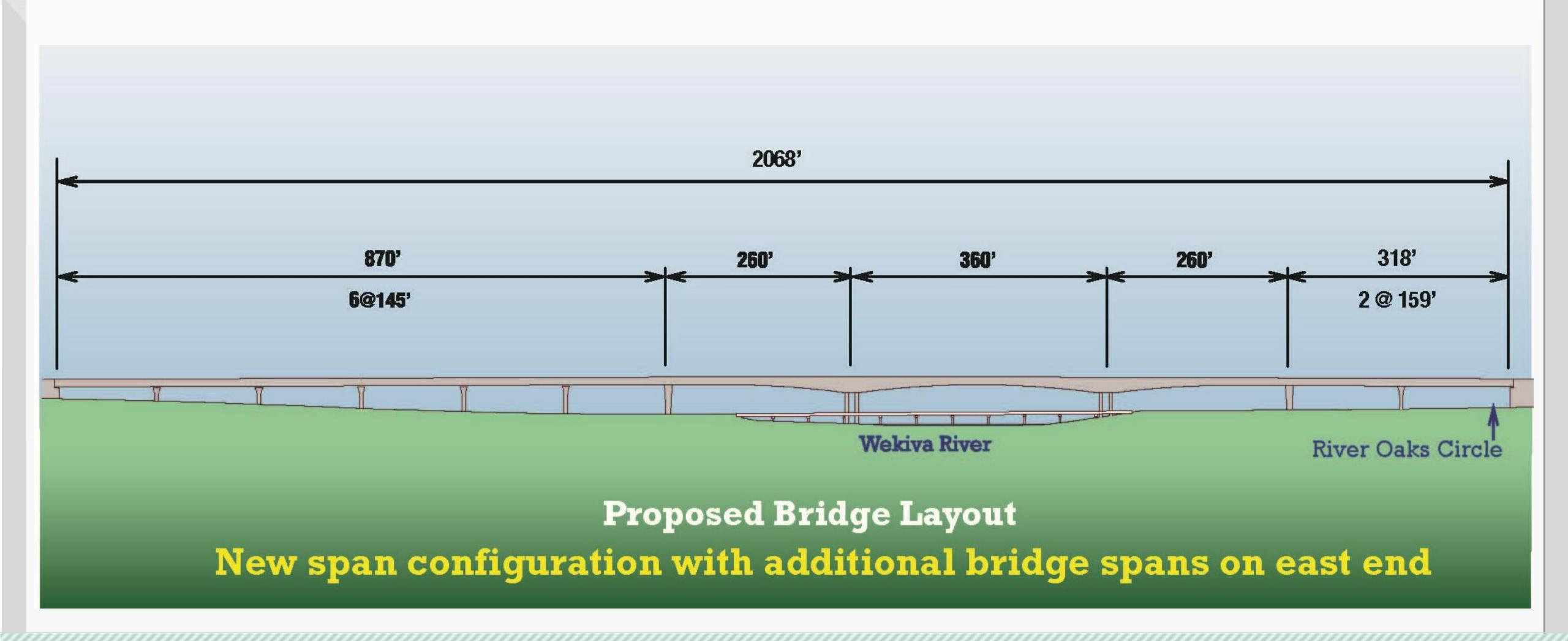
# Wekiva River Bridge - Profile



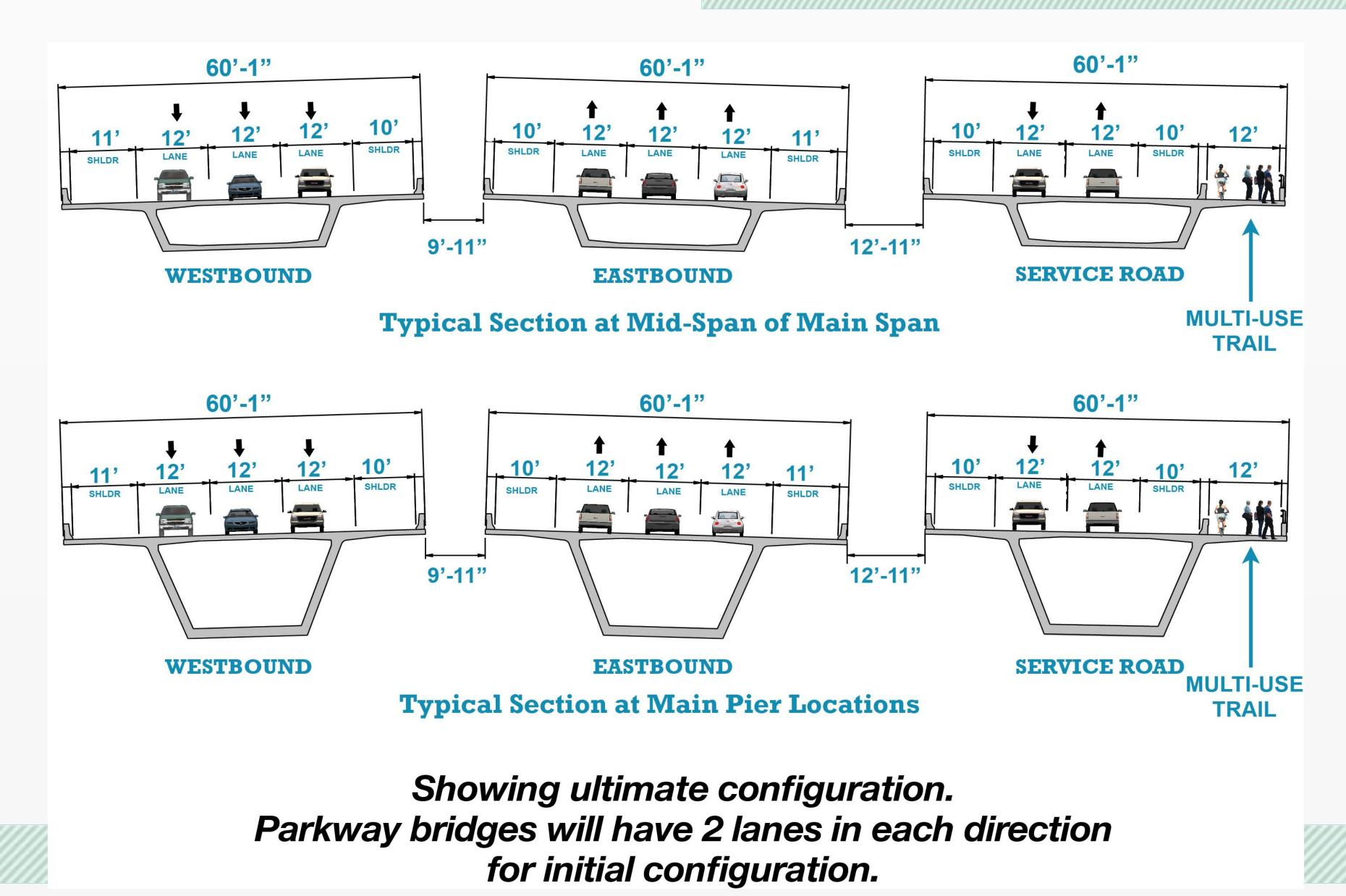
Wekiva River
Bridges –
River User's
View



#### Wekiva River Bridge - Layout



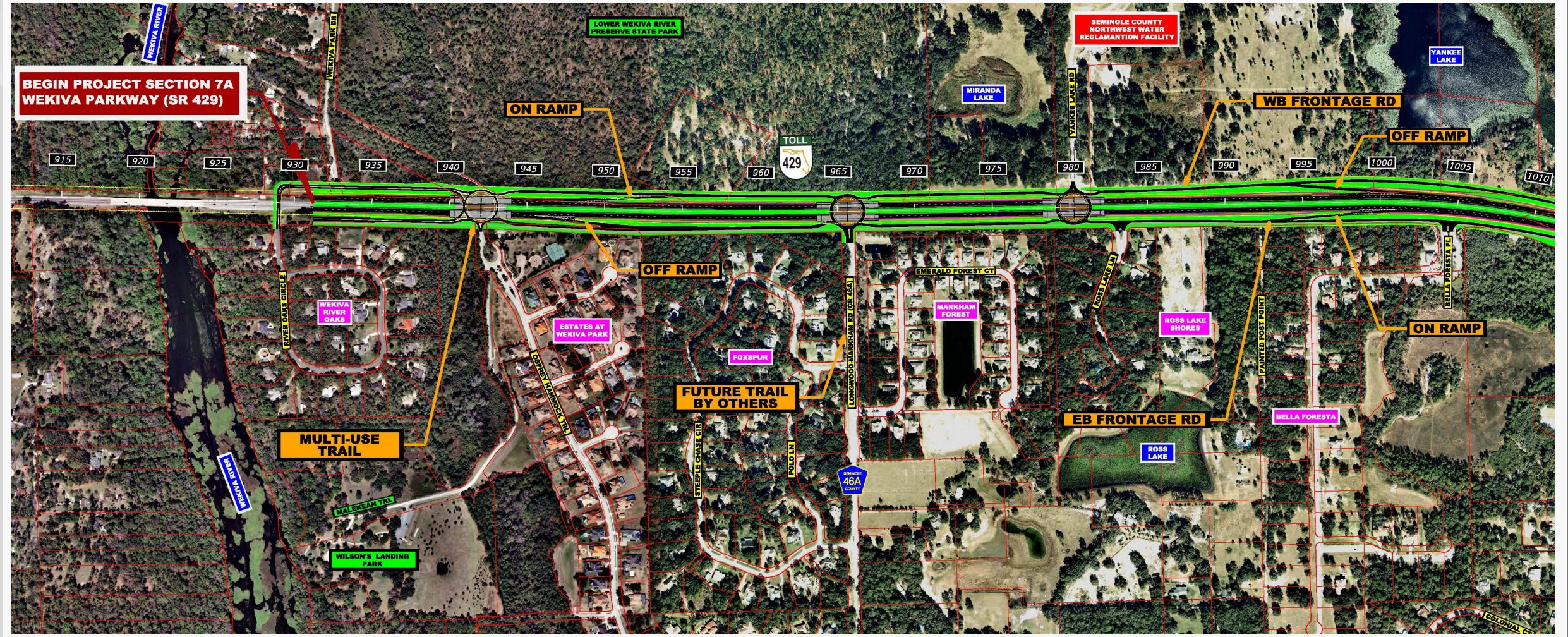
#### Wekiva River Bridge - Cross Sections



## Wekiva River – Ped Rail



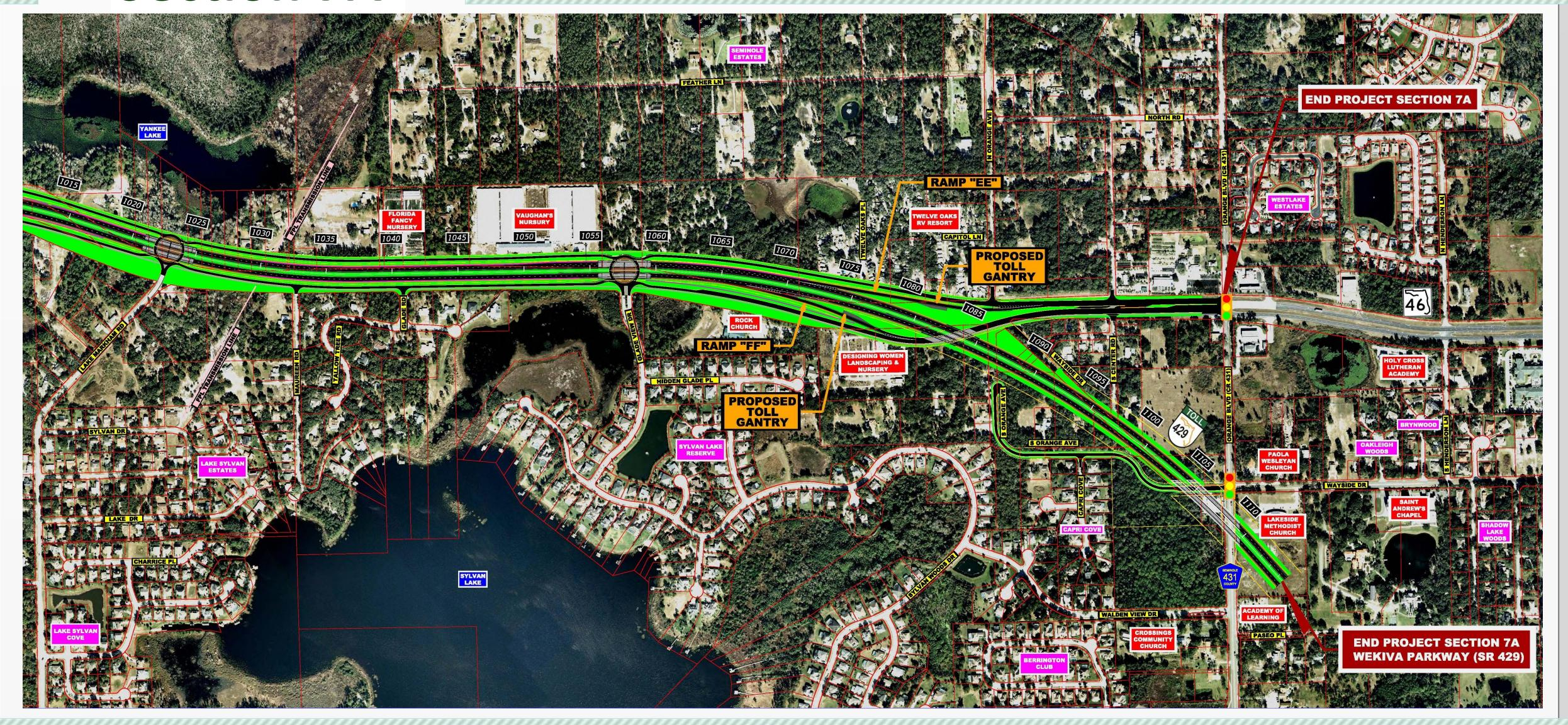
# Section 7A



Nov.: 60% Design Complete

2017-2018: Construction Start

# Section 7A

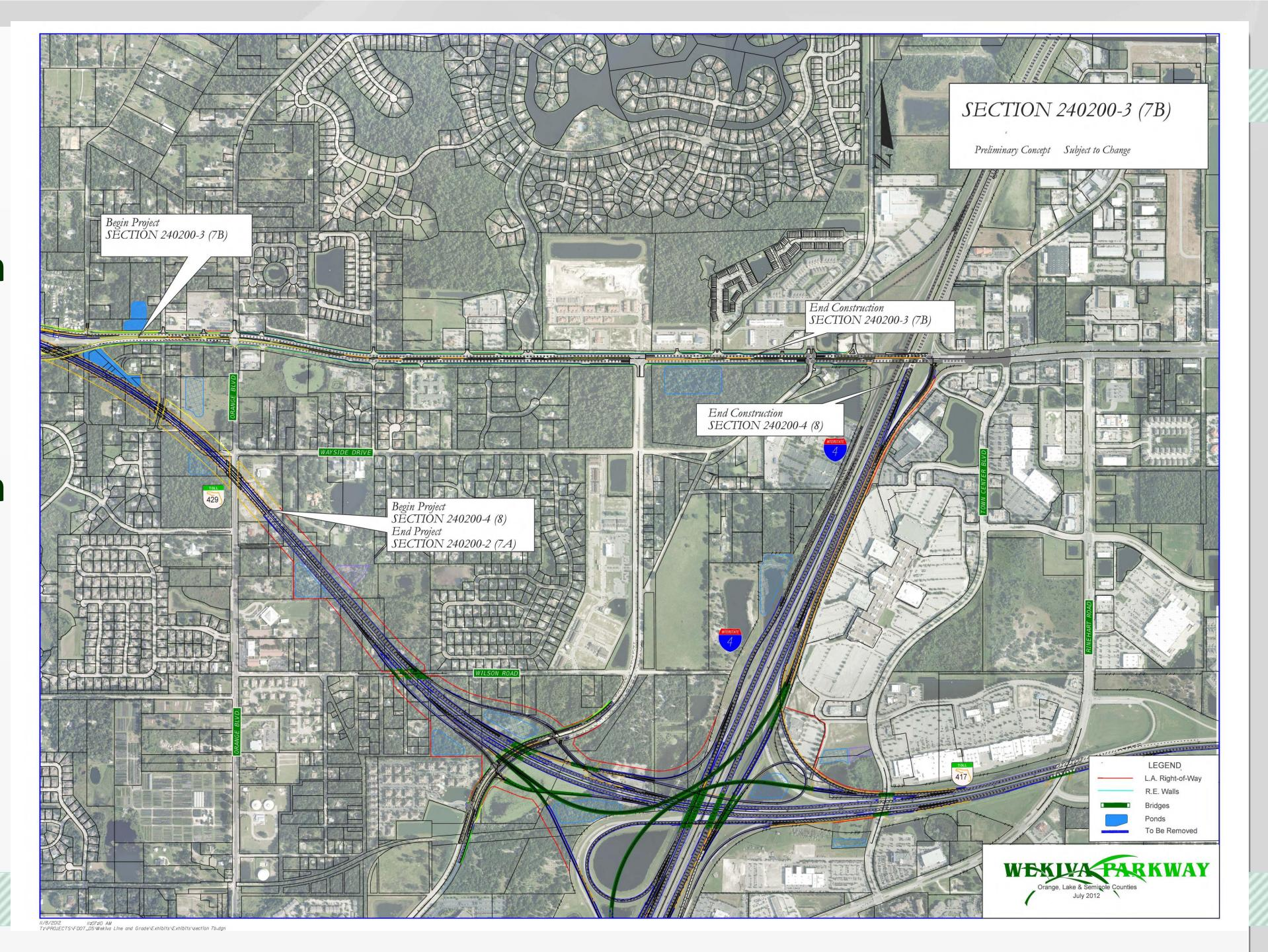


# Section 7A – Roundabout Concept



Section 7B: 2017 – Construction Start

Section 8: 2018 – Construction Start



#### What's Next?

- Final Design: Completion 2015
- Opportunities for Community Input

Public Meetings: Section 1A & 1B – Late Sept. 2014 Section 7A – Early 2015

**Community Presentations** 

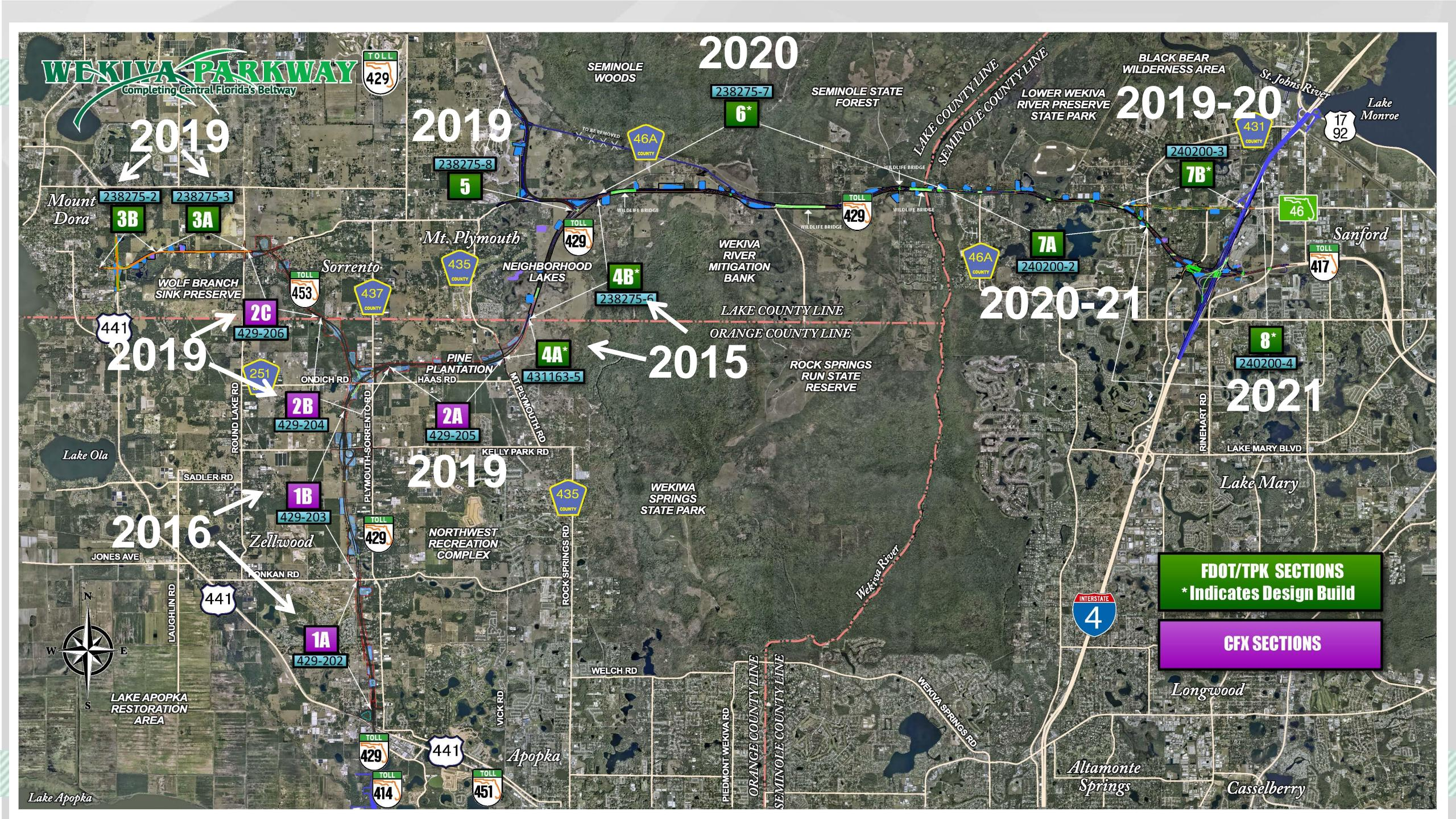
Updates & Comments via Website: www.wekivaparkway.com

- First Section (4A & 4B) Open to Traffic Early 2015
- First CFX Sections Begin Construction Early 2015











#### For More Information:

**Mary Brooks** 

**Public Involvement Coordinator** 

C: 407-694-5505

E: Info@wekivaparkway.com

W: www.wekivaparkway.com









